# Status update on the Endangered Moapa Dace (*Moapa coriacea*)



David J. Syzdek — SNWA

SOUTHERN NEVADA WATER AUTHORITY®

#### White River Flow System

- Eastern Nevada is drained by a small and discontinuous 200 mile long river
- Flowed during the Pleistocene but now mostly dry with subsurface flow
- Several endemic species are found in remnant springs, streams, and lakes
- The Muddy River begins at Warm Springs and flows into Lake Mead



## **Aquatic Species of Concern in the Warm Springs Area**

#### Endemics

- Moapa dace (Moapa coriacea)
- Moapa White River springfish (Crenichthys baileyi moapae)
- Moapa naucorid (*Limnocoris moapensis*)
- Moapa riffle beetle (*Microcylloepus moapus*)
- Moapa warm springs riffle beetle (Stenelmis moapa)
- Moapa pebblesnail (*Pyrgulopsis avernalis*)

#### Rare non-endemics

- Moapa valley pyrg (Pyrgolopsis carinifera)
- Grated tryonia (*Tryonia clathrata*)
- Western naucorid (Ambrysus mormon)
- Pahranagat naucorid (*Pelocoris biimpressus* shoshone)







## Warm Springs Natural Area

- Purchased in 2007 by SNWA, funded by the Southern Nevada Public Land Management Act (SNPLMA) Parks, Trails and Natural Areas Program
- WSNA acquired to protect and recover the Moapa dace while allowing regional groundwater development to proceed





## **Threats to the Moapa Dace**

- Invasive species
  - California palms (Washingtonia filifera)
  - Western mosquitofish (Gambusia affinis) introduced before 1938
  - Shortfin mollies (*Poecilia mexicana*) introduced 1963
  - Blue tilapia (Oreochromis aureus) introduced about 1995



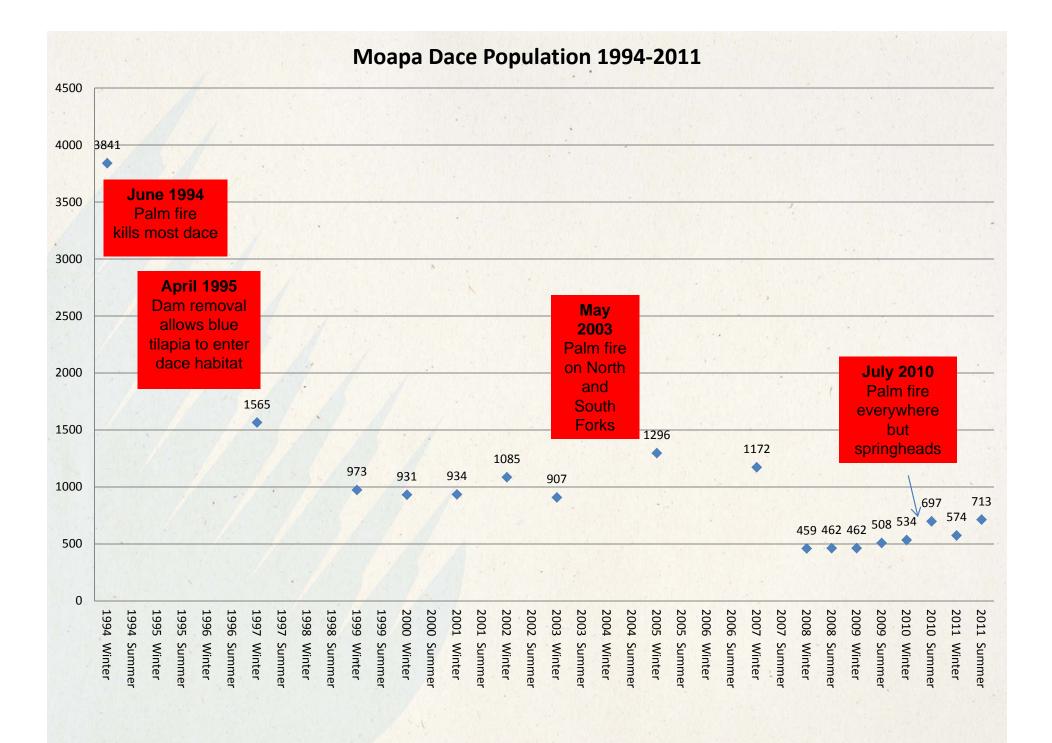
- Irrigation diversions
- Groundwater development

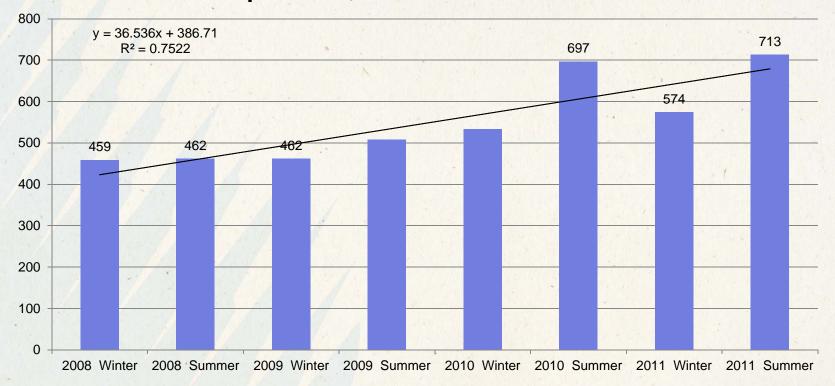
#### Habitat changes

- Entrenchment/headcutting
- Cooling due to ponding/sheetflow/coldwater inflows

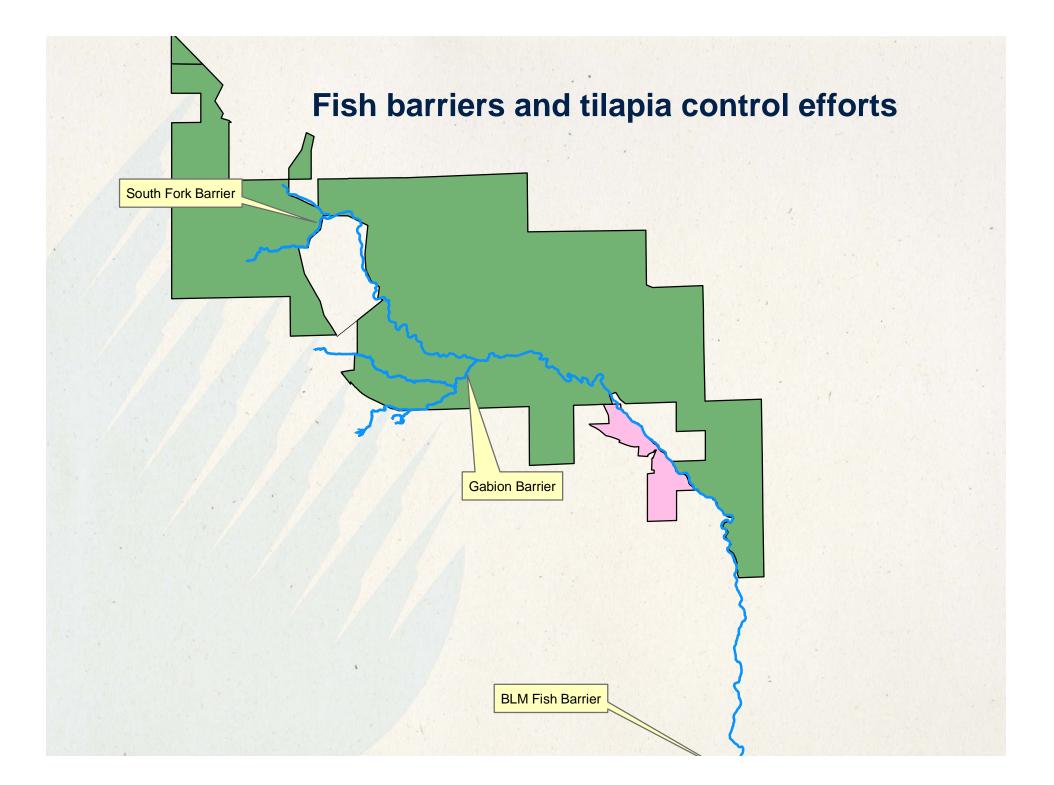








#### Moapa Dace Snorkel Counts 2008-2011



## Warm Springs Fire July 1, 2010



## Warm Springs Fire July 1 2010



## Cause of 2010 Fire

- SNWA contracted workers to trim palms and reduce fuel load
- Clark County Fire Department investigation reported that contractor's truck started fire

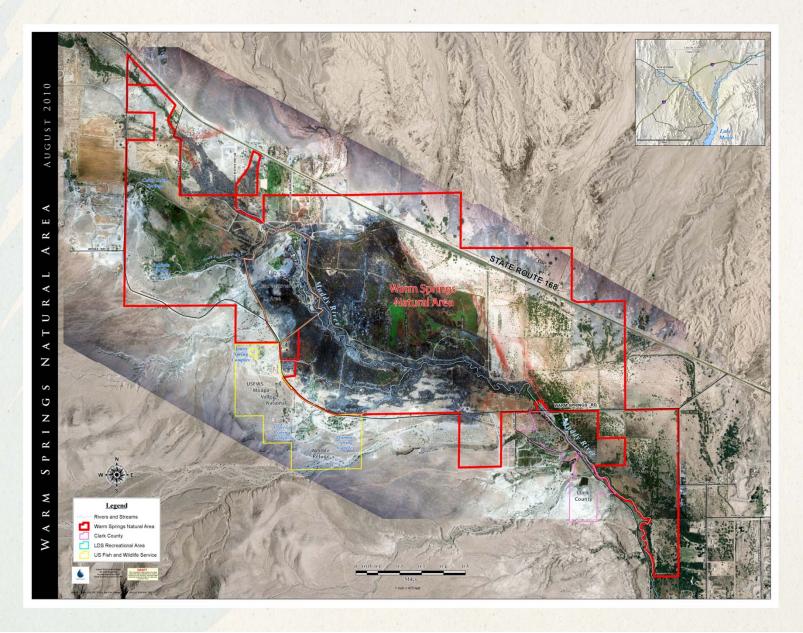


## **Fire facts**

- Fire burned with highest intensity in dense palm groves
- Native vegetation burned less intensely
- 601 acres burned
- One home burned
- LDS staffing quarters
- Declared out 7/7/10



## **Aerial View of Area After Fire**



## Lemonade from lemons? Unexpected benefits of the fire



## **Benefits of the fire**

- Easier snorkeling for August dace counts!
- Dace numbers in August 2010 = 697
  - Increase from February 2010 (534)
- Increased aquatic invertebrates
- Increased recruitment

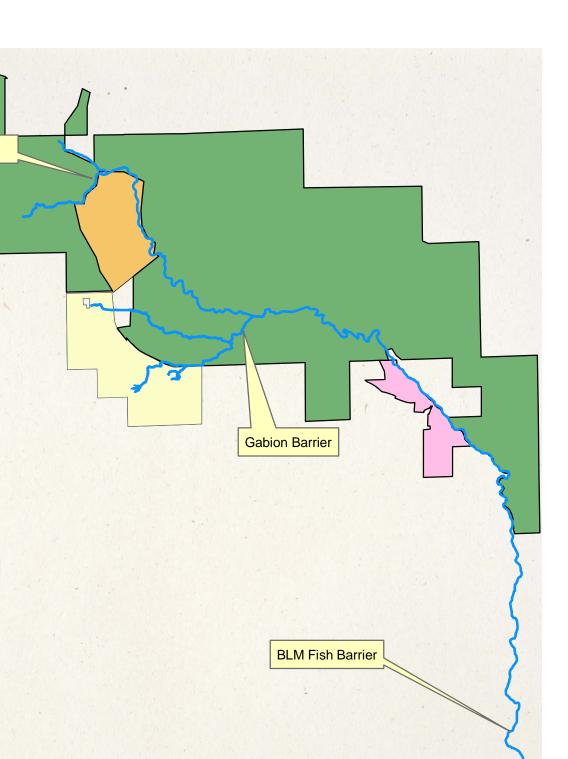


## **Benefits of fire**

- Loss of vegetation along streams allowed for easy access rotenone treatment
  - South Fork treatment in 2009 took 5 months of hard labor to clear access for treatment

Sout

- Rotenone treatment down to BLM barrier completed Fall 2010
- Tilapia Found in South Fork Summer 2011
  - 4 rotenone treatments in Fall 2011
  - Monitoring continues



### **Next Steps**

- Continue efforts to remove tilapia and other invasive species
  - Once tilapia are eliminated, remove fish barriers to restore connectivity
  - Install removable barriers that can be inserted if other invasive fish are found
- Continue Moapa dace population monitoring

Recover the dace!









## Acknowledgements

#### Moapa Dace Biological Action Committee

- US Fish and Wildlife Service
- US Geological Survey
- Nevada Department of Wildlife
- Coyote Springs Investment
- Moapa Band of Paiutes
  - NVEnergy
- Clark County
- The Nature Conservancy

## And special thanks to the firefighters who saved our neighbor's homes and our office:

#### Clark County Fire Department

- US Forest Service
- National Park Service

Nevada Division of Forestry

N Table

- US Fish and Wildlife Service
- Bureau of Land Management

## **Questions?**

