





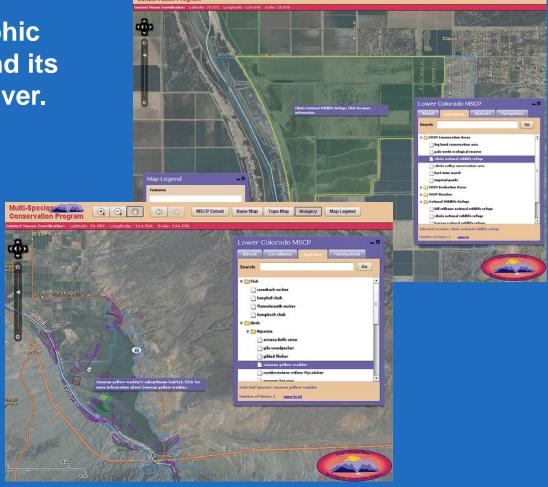
Public Web Map - Purpose

To visually display geographic information about MSCP and its work along the Colorado River.

Conservation Areas

Species Research

Species Monitoring



Base Maps

Three base options



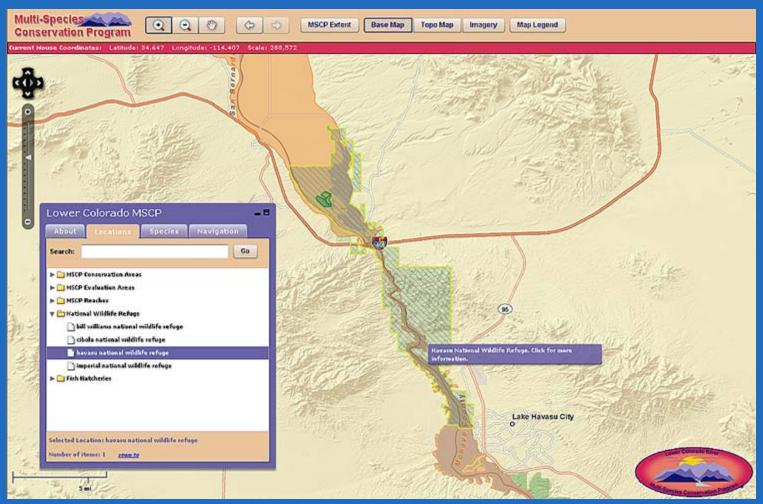


Shaded Relief with places and streets

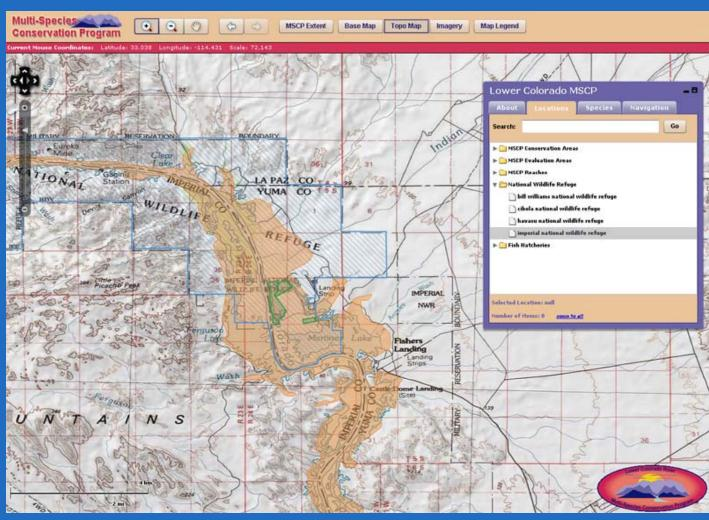
USGS Topographic Maps

Multi-scale Aerial Imagery with places and streets

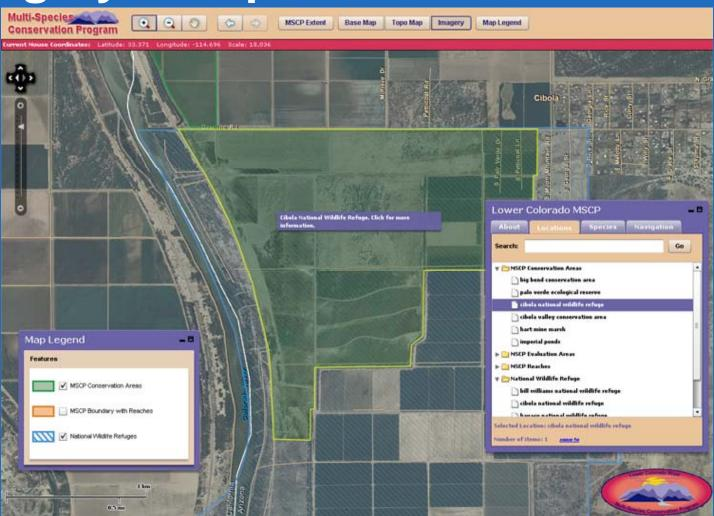
Base Maps – Shaded Relief with places and streets



Base Maps – USGS Topographic Maps



Base Maps – Multi-scale Aerial Imagery with places and streets



Current Base Maps

Base Maps are provide by ESRI – GIS Software Company

Base Maps - Future

MSCP Imagery

MSCP Base Maps



Navigation – General

Zoom Slider - Google Style



Tool Bar - ESRI Style










Mouse - Computer Style

Legend

Click button to show or hide Map Legend



Map Legend

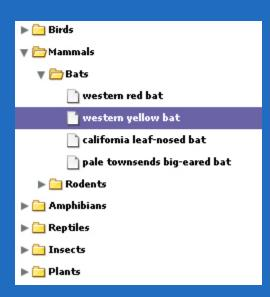


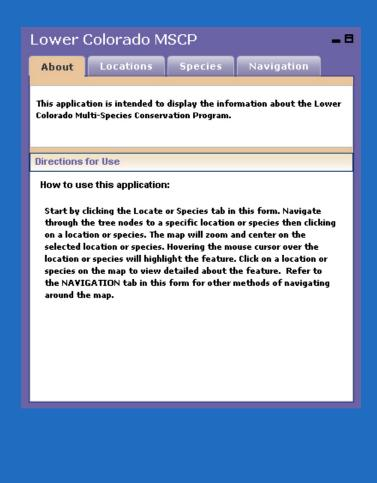
Navigation – MSCP Data

It is all about the **trees** on the Navigation form.

Tree Nodes

▶ ☐ MSCP Conservation Areas
 ▶ ☐ MSCP Evaluation Areas
 ▶ ☐ MSCP Reaches
 ▶ ☐ National Wildlife Refuge
 ▶ ☐ Fish Hatcheries





Navigation – Locations

MSCP – Conservation Areas

Examples

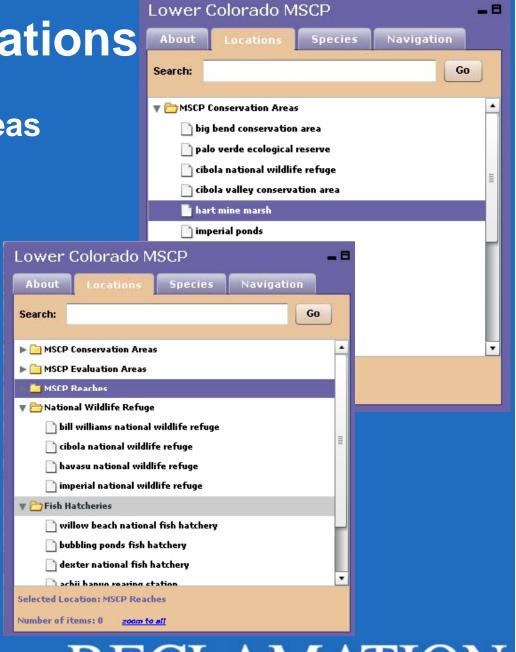
Big Bend CA Imperial Ponds

MSCP – Evaluation Areas
Examples
Beal Lake CA
Desert Tortoise

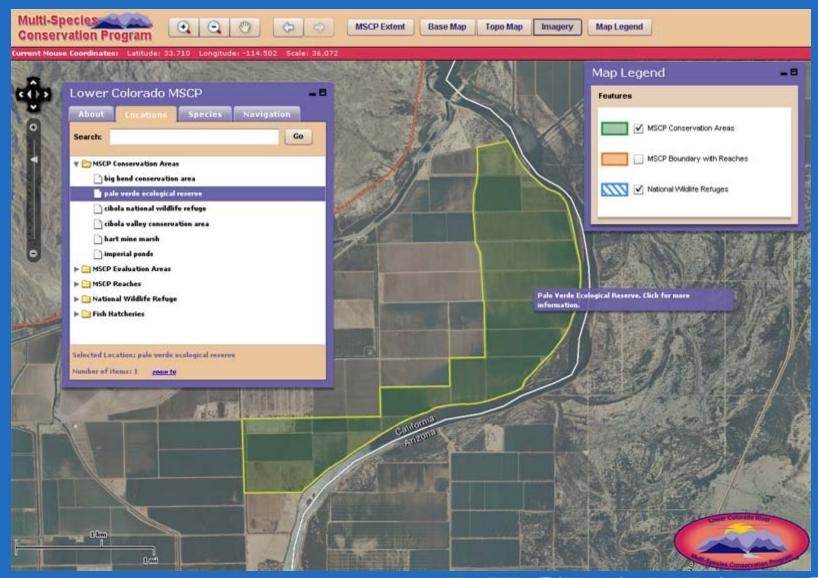
MSCP Reaches

National Wildlife Refuges

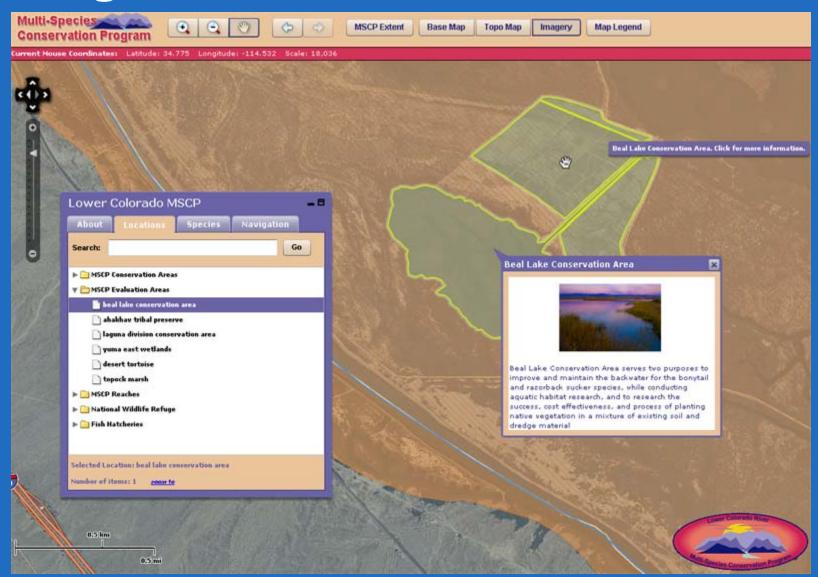
Fish Hatcheries



Navigation – Zoom and Highlight



Navigation – Mouse over and Click



Navigation – Species

-Fish

-Birds

Riparian Marsh

-Mammals

Bats

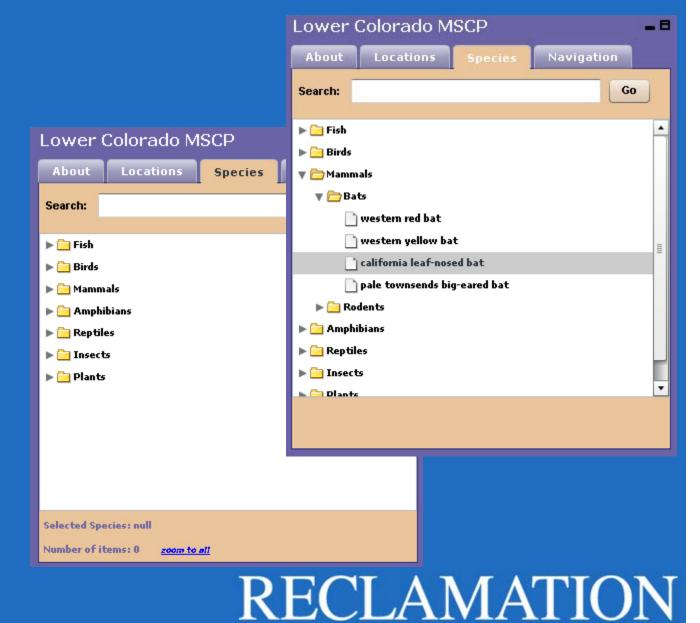
Rodents

-Amphibians

-Reptiles

-Insects

-Plants



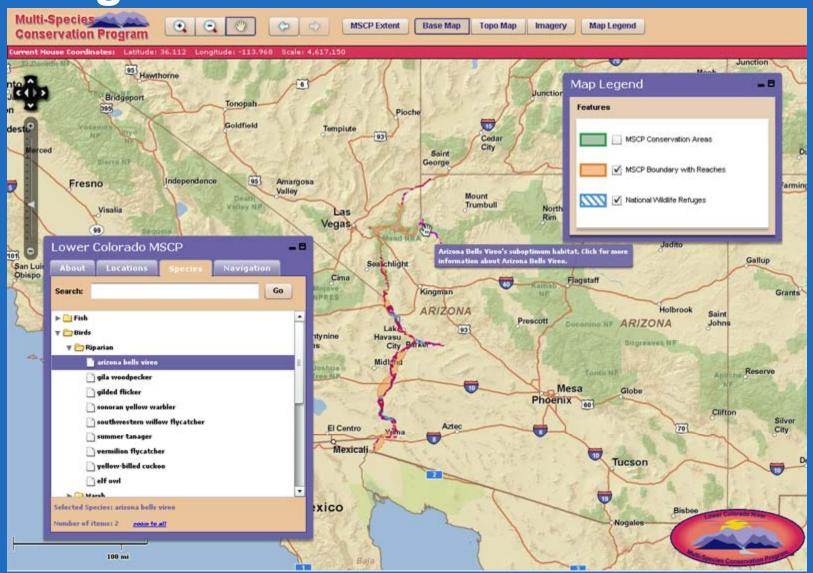
Navigation – Zoom and Highlight



Navigation – Mouse over and Click



Navigation – Arizona Bells Vireo



Navigation – Arizona Bells Vireo



Navigation – Flannelmouth Sucker

