Lower Colorado River Multi-Species Conservation Program

Balancing Resource Use and Conservation

Acquisition of Unprotected Habitat: Desert Tortoise & Flat-tailed Horned Lizard

Jed Blake
Reclamation-MSCP Restoration Team
CRTR 2012 Laughlin, Nevada



LCR MSCP Conservation Measures

- Flow Related Covered Activity
 - Applies only to applicable LCR MSCP stakeholders
 - i.e. (ongoing water diversions, return flows, hydro power generation and transmission)
- Non-Flow Related Covered Activity
 - Applies only to applicable LCR MSCP stakeholders
 - i.e. (OM&R: Operations, Maintenance and Repair)
 - 234 miles of canals in Yuma Valley
 - Facilities and equipment by which hydro power is transmitted
 - Service roads, comm lines, docks, boat ramps and rip rap









Conservation Measure DET01

"DET01-Aquire and protect 230 acres of existing unprotected occupied habitat."

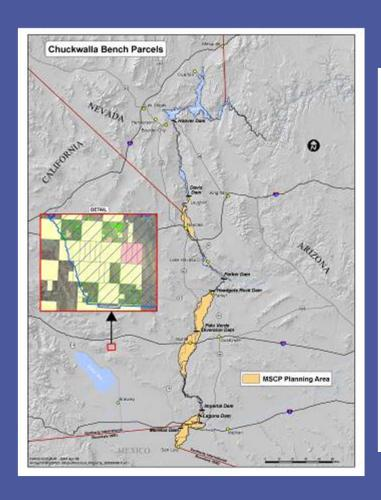
- Land must be undisturbed & inhabited
- Acquire and transfer lands to appropriate wildlife/land management agency.
- Lands within existing MA preferred for management
- Project completed is Spring 2011
- 7 Parcels purchased for a total of 260 acres

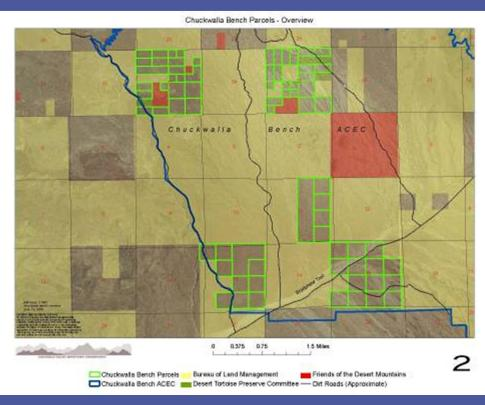






Riverside County, CA Chuckwalla Bench ACEC





Chuckwalla Bench ACEC








Desert Tortoise Acquisition Process

- Working w/ Coachella Conservancy, land owners prioritized
- Contact local BLM office ensuring property to be transferred is consistent w/ BLM's management goals
- Right of Entry letters mailed to land owners
- Hazmat, Cultural and Species Surveys administered
- Federal Appraisal Conducted to establish fair market value
- Title review demonstrating a clear title
- BLM Solicitor reviews title and associated documents
- LCR MSCP Program Manager makes formal offer to land owner
- Funding is transferred electronically to a local escrow company





Conservation Measure FTHL01

"FTHL01-Aquire and protect 230 acres of existing unprotected occupied flat-tailed horned lizard habitat."

- -Land must be undisturbed and inhabited
- -Acquire and transfer lands to appropriate wildlife/land management agency
- -Forecasted completion is Spring 2012

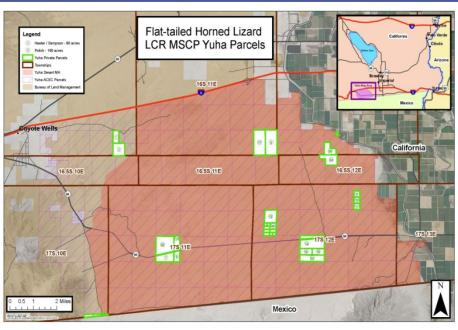






Imperial County, CA Yuha Desert ACEC





Yuha Desert ACEC





Acquisition Process

- -FTHL management is coordinated through BLM's El Centro Field Office
- -Yuha Desert ACEC is smallest management area and least prone to development due to impact restrictions
- -Landowners are identified using county tax records & GIS maps
- -Right of Entry letters mailed and due diligence performed
- -Species Surveys conducted by contractors; 3 FTHLs on parcels
- -Two parcels purchased for a total of 240 acres





Questions?

Jed Blake (LC-8451) Site Development Coordinator Reclamation-LCR MSCP 500 Fir St. Boulder City, NV 89005

Office: 702-293-8165 Email: jblake@usbr.gov

www.lcrmscp.gov

