ARIZONA STATE TRANSPORTATION BOARD

Douglas A. Ducey, Governor

Kelly Anderson, Chair Vacant, Member Joseph E. La Rue, Vice Chair Deanna Beaver, Member William Cuthbertson, Member Jack W. Sellers, Member Stephen W. Christy, Member

Welcome to a meeting of the Arizona State Transportation Board. The Transportation Board consists of seven private citizen members appointed by the Governor, representing specific transportation districts. Board members are appointed for terms of six years each, with terms expiring on the third Monday in January of the appropriate year.

BOARD AUTHORITY

Although the administration of the Department of Transportation is the responsibility of the director, the Transportation Board has been granted certain policy powers in addition to serving in an advisory capacity to the director. In the area of highways the Transportation Board is responsible for establishing a system of state routes. It determines which routes are accepted into the state system and which state routes are to be improved. The Board has final authority on establishing the opening, relocating, altering, vacating or abandoning any portion of a state route or a state highway. The Transportation Board awards construction contracts and monitors the status of construction projects. With respect to aeronautics the Transportation Board distributes monies appropriated to the Aeronautics Division from the State Aviation Fund for planning, design, development, land acquisition, construction and improvement of publicly-owned airport facilities. The Board also approves airport construction. The Transportation Board has the exclusive authority to issue revenue bonds for financing needed transportation improvements throughout the state. As part of the planning process the Board determines priority planning with respect to transportation facilities and annually adopts the five year construction program.

CITIZEN INPUT

Citizens may appear before the Transportation Board to be heard on any transportation-related issue. Persons wishing to protest any action taken or contemplated by the Board may appear before this open forum. The Board welcomes citizen involvement, although because of Arizona's open meeting laws, no actions may be taken on items which do not appear on the formal agenda. This does not, however, preclude discussion of other issues.

MEETINGS

The Transportation Board typically meets on the third Friday of each month. Meetings are held in locations throughout the state. In addition to the regular business meetings held each month, the Board also conducts three public hearings each year to receive input regarding the proposed five-year construction program. Meeting dates are established for the following year at the December organization meeting of the Board.

BOARD MEETING PROCEDURE

Board members receive the agenda and all backup information one week before the meeting is held. They have studied each item on the agenda and have consulted with Department of Transportation staff when necessary. If no additional facts are presented at the meeting, they often act on matters, particularly routine ones, without further discussion. In order to streamline the meetings the Board has adopted the "consent agenda" format, allowing agenda items to be voted on en masse unless discussion is requested by one of the board members or Department of Transportation staff members.

BOARD CONTACT

Transportation Board members encourage citizens to contact them regarding transportation-related issues. Board members may be contacted through the Arizona Department of Transportation, 206 South 17th Avenue, Phoenix, Arizona 85007, Telephone (602) 712-7550.

NOTICE OF PUBLIC HEARING AND BOARD MEETING OF THE STATE TRANSPORTATION BOARD

Pursuant to A.R.S. Sec. 38-431.02, notice is hereby given to the members of the State Transportation Board and to the general public that the State Transportation Board will hold a public hearing and Board meeting open to the public on Friday, March 20, 2015, at 9:00 a.m. at the Pima County Administration Building, Board of Supervisors Hearing Room, 130 W. Congress, 1st Floor, Tucson, AZ 85701. The Board may vote to go into Executive Session to discuss certain matters, which will not be open to the public. Members of the Transportation Board will attend either in person or by telephone conference call. The Board may modify the agenda order, if necessary.

EXECUTIVE SESSION OF THE STATE TRANSPORTATION BOARD

Pursuant to A.R.S. 38-431.02, notice is hereby given to the members of the Arizona State Transportation Board and to the general public that the Board may meet in Executive Session for discussion or consultation of legal advice with legal counsel at its meeting on Friday, March 20, 2015, relating to any items on the agenda. Pursuant to A.R.S. 38-431.03(A), the Board may, at its discretion, recess and reconvene the Executive Session as needed, relating to any items on the agenda.

CIVIL RIGHTS

Pursuant to Title VI of the Civil Rights Act of 1964, and the Americans with Disabilities Act (ADA), the Arizona State Transportation Board does not discriminate on the basis of race, color, national origin, age, gender or disability. Citizens that require a reasonable accommodation based on language or disability should contact ADOT Civil Rights at (602) 712-8946 or <u>civilrightsoffice@azdot.gov</u>. Requests should be made as early as possible to ensure the state has an opportunity to address the accommodation.

Personas que requieren asistencia o una adaptación razonable por habilidad limitada en inglés o discapacidad deben ponerse en contacto con la Oficina de Derechos Civiles de ADOT al (602) 712-8946 or <u>civilrightsoffice@azdot.gov</u>. Las solicitudes deben hacerse tan pronto como sea posible para asegurar que el estado tiene la oportunidad de abordar el alojamiento.

AGENDA

A copy of the agenda for this meeting will be available at the office of the Transportation Board at 206 South 17th Avenue, Room 135, Phoenix, Arizona at least 24 hours in advance of the meeting.

ORDER DEFERRAL AND ACCELERATIONS OF AGENDA ITEMS, VOTE WITHOUT DISCUSSION.

In the interest of efficiency and economy of time, the Arizona Transportation Board, having already had the opportunity to become conversant with items on its agenda, will likely defer action in relation to certain items until after agenda items requiring discussion have been considered and voted upon by its members. After all such discussional items have been acted upon, the items remaining on the Board's agenda will be expedited and action may be taken on deferred agenda items without discussion. It will be a decision of the Board itself as to which items will require discussion and which may be deferred for expedited action without discussion.

The Chairman will poll the members of the Board at the commencement of the meeting with regard to which items require discussion. Any agenda item identified by any Board member as one requiring discussion will be accelerated ahead of those items not identified as requiring discussion. All such accelerated agenda items will be individually considered and acted upon ahead of all other agenda items. With respect to all agenda items not accelerated. i.e., those items upon which action has been deferred until later in the meeting, the Chairman will entertain a single motion and a single second to that motion and will call for a single vote of the members without any discussion of any agenda items so grouped together and so singly acted upon. Accordingly, in the event any person desires to have the Board discuss any particular agenda item, such person should contact one of the Board members before the meeting or Mary Beckley, at 206 South 17th Avenue, Room 135, Phoenix, Arizona 85007, or by phone (602) 712-7550. Please be prepared to identify the specific agenda item or items of interest.

Dated this 13th day of March, 2015 STATE TRANSPORTATION BOARD By: Mary Beckley

Arizona Highways, Airports, and Railroads



ARIZONA STATE TRANSPORTATION BOARD

STATE TRANSPORTATION BOARD PUBLIC HEARING AND BOARD MEETING 9:00 a.m., Friday, March 20, 2015 Pima County Administration Building Board of Supervisors Hearing Room 130 W. Congress, 1st Floor Tucson, AZ 85701

Pursuant to A.R.S. Sec. 38-431.02, notice is hereby given to the members of the State Transportation Board and to the general public that the State Transportation Board will hold a public hearing and Board meeting open to the public on Friday, March 20, 2015, at 9:00 a.m. at the Pima County Administration Building, Board of Supervisors Hearing Room, 130 W. Congress, 1st Floor, Tucson, AZ 85701. The Board may vote to go into Executive Session, which will not be open to the public. Members of the Transportation Board will attend either in person or by telephone conference call. The Board may modify the agenda order, if necessary.

EXECUTIVE SESSION OF THE STATE TRANSPORTATION BOARD

Pursuant to A.R.S. 38-431.03 (A)(3), notice is hereby given to the members of the Arizona State Transportation Board and to the general public that the Board may meet in Executive Session for discussion or consultation for legal advice with legal counsel at its meeting on Friday, March 20, 2015. The Board may, at its discretion, recess and reconvene the Executive Session as needed, relating to any items on the agenda.

PLEDGE The Pledge of Allegiance

ROLL CALL Roll call by Board Secretary Mary Beckley

OPENING REMARKS

Opening remarks by Chairman Kelly Anderson

CALL TO THE AUDIENCE for Public Hearing on the FY 2016-2020 Tentative Five-Year Transportation Facilities Construction Program (information and discussion)

An opportunity for citizens to discuss items of interest with the Board regarding the Tentative Five-Year Transportation Facilities Construction Program. Please fill out a Request for Public Input Form and turn in to the Secretary if you wish to address the Board. **Time limits may be imposed**.

PUBLIC HEARING

Presentation of FY 2016-2020 ADOT Tentative Five-Year Transportation Facilities Construction Program Recommendations <u>http://azdot.gov/planning/transportation-programming/tentative-program</u> (ADOT website link will be live on Thursday, March 19, 2015 at 9:00 a.m.)

ITEM A:	Overview of the Tentative FY 2016 - 2020 Five-Year Transportation Facilities Construction Program Staff will present an overview of the tentative FY 2016 - 2020 Five-Year Transportation Facilities Con- struction Program.
	(For information and discussion only — Michael Kies, Assistant Director of Planning and Programming))
ITEM B:	FY 2016 - 2020 Statewide Highway Construction Program
	Staff will present an overview of the FY 2016-2020 Statewide Highway Construction Program. (Excluding MAG and PAG)
	(For information and discussion only — Michael Kies, Assistant Director of Planning and Programming))
ITEM C:	FY 2016 - 2020 PAG Regional Highway Construction Program
	Staff will present an overview of the FY 2016-2020 PAG Regional Highway Construction Program. (For information and discussion only — Michael Kies, Assistant Director of Planning and Programming))
ITEM D:	FY 2016 - 2020 MAG Regional Highway Construction Program Staff will present an overview of the FY 2016-2020 MAG Regional Highway Construction Program. (For information and discussion only — Michael Kies, Assistant Director of Planning and Programming))
ITEM E:	FY 2016 - 2020 Airport Development Program
	Staff will present an overview of the EV 2016-2020 Airport Development Program

Staff will present an overview of the FY 2016-2020 Airport Development Program (For information and discussion only — Michael Kies, Assistant Director of Planning and Programming))

*Adjournment

BOARD MEETING

CALL TO THE AUDIENCE (Information and discussion)

An opportunity for citizens to discuss items of interest with the Board. Please fill out a Request for Public Input Form and turn in to the Secretary if you wish to address the Board. Time limits may be imposed.

ITEM 1: District Engineer's Report

Staff will provide an update and overview of issues of regional significance including updates on current and upcoming construction projects, district operations, maintenance activities, and any regional transportation studies.

(For information and discussion only — Rod Lane, Tucson District Engineer)

ITEM 2: Director's Report

The Director will provide a report on current issues and events affecting ADOT. (For information and discussion only — John Halikowski, Director)

A) Last Minute Items to Report

(For information only. The Transportation Board is not allowed to propose, discuss, deliberate or take action on any matter under "Last Minute Items to Report," unless the specific matter is properly noticed for action.)

*ITEM 3: PAG Resolution No. 2015-1 sent to the Director on January 23, 2015

Board members and staff will discuss the PAG Resolution supporting the designation of the Sonoran Corridor as a state route and their support to remove the designation of Tangerine Road, from State Route 77 to Interstate 10, as State Route 989 retaining the existing limits that are under ADOT jurisdiction. The discussion will include a recommendation from staff regarding these two issues for possible Board action and may include a presentation by the PAG Executive Director.

(For discussion and possible action – Floyd P. Roehrich, Jr., Deputy Director for Policy and Farhad Moghimi, PAG Executive Director)

ITEM 4: Discussion of Proposed Improvement Plans for US 93 Carrow-Stephens Project

Staff will present information on proposed improvement plans for the US 93 Carrow-Stephens project.

(For information and discussion only — Mike Kondelis, Kingman District Engineer)

*ITEM 5: Consent Agenda

Page 14

Consideration by the Board of items included in the Consent Agenda. Any member of the Board may ask that any item on the Consent Agenda be pulled for individual discussion and disposition. (For information and possible action)

Items on the Consent Agenda generally consist of the following:

- Minutes of previous Board Meeting
- Minutes of Special Board Meeting
- Right-of-Way Resolutions
- Construction Contracts that have no bidder protest or State Engineer inquiry and meet the following criteria:
 - Low bidder is no more than 15% under state estimate
 - Low bidder is no more than 10% over state estimate
- Programming changes for items that are a part of the approved scope of the project if they exceed 15% or \$200,000, whichever is less.

ITEM 6: Legislative Report

Staff will provide a report on State and Federal legislative issues. (For information and discussion only — Kevin Biesty, Assistant Director of Government Relations and Communications)

Financial Report ITEM 7:

Staff will provide an update on financing issues and summaries on the items listed below: (For information and discussion only — Kristine Ward, Chief Financial Officer)

- **Revenue Collections for Highway User Revenues**
- Maricopa Transportation Excise Tax Revenues
- **Aviation Revenues**
- . Interest Earnings
- . **HELP Fund status**
- Federal-Aid Highway Program
- HURF and RARF Bonding
- . **GAN** issuances
- **Board Funding Obligations**

ITEM 8: Multimodal Planning Division Report

Staff will present an update on the current planning activities pursuant to A.R.S. 28-506. (For information and discussion only — Dallas Hammit, Deputy Director for Transportation/State Engineer)

*ITEM 9: Priority Planning Advisory Committee (PPAC)

Staff will present recommended PPAC actions to the Board including consideration of changes to the FY2015 - 2019 Statewide Transportation Facilities Construction Program. (For information and discussion only — Michael Kies, Assistant Director of Planning and Programming))

ITEM 10: State Engineer's Report

Staff will present a report showing the status of highway projects under construction, including total number and dollar value. (For information and discussion only — Dallas Hammit, Deputy Director for Transportation/State Engineer)

*ITEM 11: Construction Contracts

Staff will present recommended construction project awards that are not on the Consent Agenda.

(For discussion and possible action — Dallas Hammit, Deputy Director for Transportation/State Engineer)

ITEM 12: Suggestions

Board Members will have the opportunity to suggest items they would like to have placed on future Board Meeting agendas.

*Adjournment

*ITEMS which may require Board Action

BOARD AGENDA

Page 168

Page 160



January 23, 2015

Mr. John Halikowski, Director Arizona Department of Transportation (ADOT) 206 S. 17th Ave. Phoenix, AZ 85007 jhalikowski@azdot.gov

Dear Mr. Halikowski,

Yesterday, the Pima Association of Governments (PAG) Regional Council unanimously approved the attached resolution, which serves as a unified request for changes to the State Highway System planning routes in the PAG region.

The resolution supports the addition of the proposed Sonoran Corridor, from I-10 to I-19, to the State Highway System as a planning route. Benefits the Sonoran Corridor would bring to the region include:

- Connectivity that would provide for expansion of the aerospace and defense cluster around Tucson International Airport
- Creation of a logistics corridor that includes access to rail, the interstate system, air freight, the University of Arizona Tech Parks and the intermodal center at the Port of Tucson
- Improved competitive advantages for export-based industries to bring new wealth to the region
- Enhanced cross-town mobility

The two interstate highways that the Sonoran Corridor would connect convey the vast majority of the freight that travels in and out of Pima County. Both facilities include segments of the CANAMEX Corridor, which is a federally designated High Priority Corridor of the National Highway System connecting Mexico, Canada and the United States.

In conjunction with the addition of the Sonoran Corridor, the resolution supports declassifying the state planning route segment of Tangerine Road between SR 77 and Interstate 10, removing its designation as SR 989. To be clear, the resolution does not recommend a stand-alone declassification of Tangerine Road nor a route transfer for the

ADOT owned and maintained segment of SR 989 between 1st Avenue and SR 77. Instead, these recommendations only address planning routes and are consistent with the recommendations of the 2014 PAG Regionally Significant Corridors Study.

For illustrative purposes, also attached is a Regionally Significant Corridors Study map tracing a conceptual route for the proposed Sonoran Corridor in the area south and east of Tucson International Airport. The legend labels this as a "Future State Highway (Possible Alignments to be Studied)." It also labels Tangerine Road, from Interstate 10 to 1st Avenue, as a "Future Regional Arterial on Existing Roadway Alignment."

Thank you in advance for your consideration. If PAG can provide any additional information or assistance to ADOT in implementing these recommendations, please let me know.

Respectfull

Farhad-Moghimi, P.E. Executive Director Pima Association of Governments

Enclosures

Cc: Mr. Kelly Anderson, Chairman, Arizona State Transportation Board Mr. Stephen Christy, Member, Arizona State Transportation Board PAG Regional Council PAG Management Committee Mr. Floyd Roehrich Jr., Deputy Director for Policy, ADOT



RESOLUTION NO. 2015-1

Pima Association of Governments resolution of support for the Sonoran Corridor, connecting I-10 and I-19 south of the Tucson International Airport, as an addition to the State Highway System and to help meet the region's future mobility and economic development goals

Recitals

Whereas:

- A. Pima Association of Governments (PAG) serves as the federally designated Metropolitan Planning Organization for Pima County. Requirements for metropolitan planning include considering projects and strategies that enhance the integration and connectivity of the transportation system, across and between modes, for people and freight. Consideration must also be given to projects and strategies that support the economic vitality of the metropolitan area, especially by enabling global competitiveness, productivity, and efficiency.
- B. The Tucson metropolitan region population has reached nearly one million people according to the 2010 U.S. Census. With population growth in Arizona projected to continue to outpace the national average, a well planned transportation network will be necessary in the coming decades to efficiently move people and goods within and outside of the region and to prevent traffic congestion and lack of mobility from hindering economic growth.
- C. The two interstate highways that pass through Pima County Interstate 19 (I-19) and Interstate 10 (I-10) – convey the vast majority of freight that travels into, out of, and through, the region. Both of these facilities include segments of the CANAMEX Corridor, which is a federally designated high priority corridor of the National Highway System, serving as a vital international trade corridor connecting Mexico, the United States, and Canada. Enhancing trade and supply chain opportunities with manufacturers in Sonora, Mexico is projected to increase travel demand on our region's interstate highway network for the bi-national movement of raw materials, components, and finished goods.
- D. Compared with similar sized communities in the U.S., the Tucson metropolitan region has fewer high speed, limited access roadway facilities than nearly all others. The Texas Transportation Institute's 2012 Urban Mobility Report ranked the PAG region as 6th of 33 similar sized metro areas for total vehicle miles, but near the bottom (30th) for the number of freeway lane miles per capita. This highlights the limitations of the region's interstate highway network and the corresponding burden on the remaining roadway network for moving people and goods.
- E. A roadway corridor connecting I-19 and I-10 south of the Tucson International Airport has been identified as a priority in plans dating back to the mid-1980s, including the 1986 PAG long-range transportation plan. Reaffirming this almost two decades later, on August 8, 2003, PAG jurisdiction leaders, including those from Pima County, the City of Tucson, the

City of South Tucson, the Town of Marana, the Town of Oro Valley and the Town of Sahuarita, requested state action on 1986 Arizona State Transportation Board (ASTB) Right-of-Way resolutions for three state routes in Pima County, including a corridor connection between I-19 and I-10 south of Tucson International Airport (SR-982).

- F. Recent PAG Regional Council action confirms the importance of this interstate connectivity corridor, currently referred to as the "Sonoran Corridor." Since 2012, the PAG Regional Council has programmed \$12.7 million of regional funds for the design and construction of the Hughes Access Road Relocation, which would directly connect to the Sonoran Corridor. On January 23, 2014, the PAG Regional Council unanimously accepted the PAG Regionally Significant Corridors Study, which includes the proposed Sonoran Corridor.
- G. To respond to evolving circumstances, including current and planned roadway functionality, the PAG Regionally Significant Corridors Study recommended changes to the network of state routes and highways in Pima County. This included the recommendation to add the Sonoran Corridor as a "Proposed New State Highway" and reclassify some state route segments as regional arterials.
- H. Tangerine Road, which is a portion of State Route 989 connecting State Route 77 and I-10, is no longer needed to function as a high speed, limited access freeway. Therefore, the PAG Regionally Significant Corridors Study recommended reclassifying it from a state route to a regional arterial, reflecting the balance of access to and from developments with efficient mobility.
- I. The proposed Sonoran Corridor would connect two interstate highways, provide increased access to the region's international airport, facilitate industrial development appropriate near this transportation nexus of interstate highways, railroad lines, and air cargo facilities, increase cross-town mobility in the southern portion of the region, and facilitate travel between campuses for the region's largest private employer. For these reasons, this corridor was included as a key infrastructure component in the region's economic development strategic plan update of 2014 the TREO Economic Blueprint.
- J. The proposed Sonoran Corridor would be consistent with ASTB adopted policies related to the State Highway System. In implementing Arizona's vision for an integrated statewide transportation system, the policies include prioritizing state highways that "connect major population centers and through routes within urban areas with key trade and commerce corridors that increase mobility of people and freight."

Resolution

Therefore, be it resolved that:

- 1. The PAG Regional Council supports a comprehensive, regional approach that considers mobility needs of regional, state, and national economic significance, including exploration of feasible and appropriate state route additions and deletions within the region.
- 2. The PAG Regional Council recognizes that a corridor connection between I-10 and I-19 has been, and continues to be, identified as a critical transportation infrastructure asset since the mid-1980s, through adopted long-range transportation plans, ASTB action, and regionally adopted transportation funding programs.
- 3. The PAG Regional Council understands that the proposed Sonoran Corridor is an important surface transportation facility for intra- and interregional mobility, trade, economic development, and economic expansion.
- 4. The PAG Regional Council supports the addition of the Sonoran Corridor to the State Highway System and the necessary efforts to incorporate this corridor into ADOT plans and funding programs.
- 5. In an effort to maintain a balanced highway network within the PAG region, the PAG Regional Council supports declassifying Tangerine Road, from State Route 77 to I-10, as a state route in exchange for the addition of the Sonoran Corridor, from I-10 to I-19, to the State Highway System.

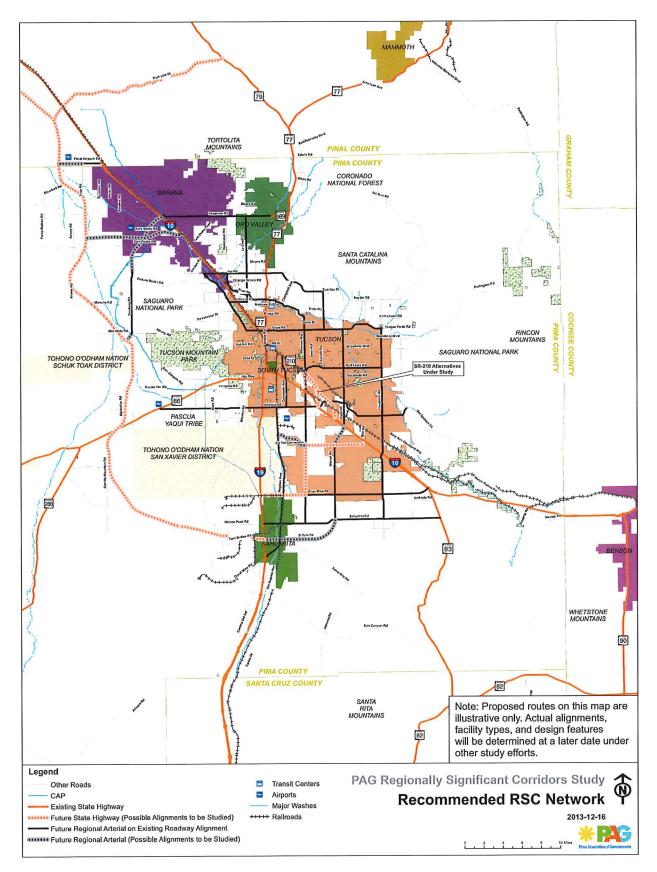


Figure 8 - Recommended RSC Network

Items on the Consent Agenda generally consist of the following:

- Minutes of previous Board Meeting
- Minutes of Special Board Meeting
- Right-of-Way Resolutions
- Construction Contracts that have no bidder protest or State Engineer inquiry and meet the following criteria:
 - Low bidder is no more than 15% under state estimate
 - Low bidder is no more than 10% over state estimate
- Programming changes for items that are a part of the approved scope of the project if they exceed 15% or \$200,000, whichever is less.

MINUTES APPROVAL

- Board Special Meeting Minutes, January 27, 2015
- Board Study Session Minutes, January 27, 2015

RIGHT OF WAY RESOLUTIONS (action as noted)

ITEM 5a:	RES. NO.	2015–03–A–015
	PROJECT:	019 PM PPM H8286 / TEA–019–A(214)T
	HIGHWAY:	NOGALES – TUCSON HIGHWAY
	SECTION:	Esperanza Boulevard, La Canada Drive to Abrego Drive
	ROUTE NO.:	Interstate Route 19
	ENG. DIST.:	Tucson
	COUNTY:	Pima
	RECOMMENDATION:	Establish new right of way as a state route and state highway to facilitate the imminent construction phase of the Esperanza Boulevard, La Canada Drive to Abrego Drive Project for pedestrian and bicycle facility improvements necessary to enhance convenience and safety for the traveling public.
ITEM 5b:	RES. NO.	2015–03–A–016
	PROJECT:	010 CH 331 H8534 / 010–F(222)S
	HIGHWAY:	BENSON – STEINS PASS HIGHWAY
	SECTION:	Cochise T. I. WB
	ROUTE NO.:	Interstate Route 10
	ENG. DIST.:	Safford
	COUNTY:	Cochise
	RECOMMENDATION:	Establish new right of way as a state route for reconfiguration of the Cochise Traffic Interchange for added capacity necessary to enhance convenience and safety for the traveling public.
ITEM 5c:	RES. NO.	2015–03–A–017
	PROJECT:	999 SC 000 H8822
	HIGHWAY:	STATEWIDE FACILITY SITE
	SECTION:	Nogales Maintenance Camp No. M. C. 2–11–B
	ENG. DIST.:	Tucson
	COUNTY:	Santa Cruz
	RECOMMENDATION:	Establish and acquire additional property necessary for expansion of the exist- ing Arizona Department of Transportation Nogales Maintenance Yard No. M. C. 2–11–B to enhance service, convenience and safety of the traveling public.

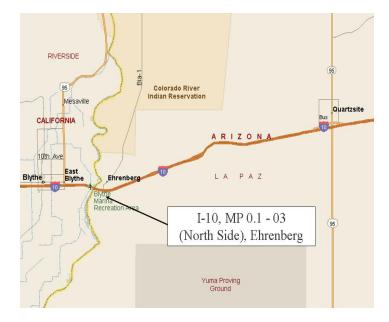
ITEM 5d:	RES. NO.	2015–03–A–018
	PROJECTS:	202L MA 000 H5439; and
		202L MA 054 H5764 / NH–202–D (ADY)
	HIGHWAY:	SOUTH MOUNTAIN FREEWAY
	SECTION:	Jct. I–10 Maricopa Freeway – Jct. I–10 Papago Freeway
	ROUTE NO.:	State Route 202 Loop
	ENG. DIST.:	Phoenix
	COUNTY:	Maricopa
	RECOMMENDATION:	Establish new right of way as a redefined corridor for the South Mountain
		Freeway, and a controlled access state route, necessary to enhance conven- ience and safety for the traveling public.

CONTRACTS: (Action as Noted)

Federal-Aid ("A" "B" "T" "D") projects do not need FHWA concurrence, but must comply with DBE regulations; other projects are subject to FHWA and/or local government concurrence and compliance with DBE regulations.

*ITEM 5e: BOARD DISTRICT NO.: 6

BIDS OPENED:	February 06, 2015
HIGHWAY:	EHRENBERG-PHOENIX HIGHWAY (I-10)
SECTION:	I-10 (NORTH SIDE), MP 0.01-0.124
COUNTY:	LA PAZ
ROUTE NO.:	I-10
PROJECT : TRACS:	TEA 010-A(206)T : 010 LA 000 H798701C
FUNDING:	94% FEDS 6% STATE
LOW BIDDER:	FNF CONSTRUCTION, INC.
LOW BID AMOUNT:	\$ 258,666.00
STATE ESTIMATE:	\$ 243,755.00
\$ OVER ESTIMATE:	\$ 14,911.00
% OVER ESTIMATE:	6.1%
PROJECT DBE GOAL:	5.92%
BIDDER DBE PLEDGE:	6.11%
NO. BIDDERS:	2
RECOMMENDATION:	AWARD



*ITEM 5f: BOARD DISTRICT NO.: 3

BIDS OPENED: February 13, 2015

HIGHWAY: BENSON-DOUGLAS HIGHWAY (SR 80)

SECTION: JCT. SR 90 TO MULE PASS TUNNEL

COUNTY: COCHISE

ROUTE NO.: SR 80

PROJECT : TRACS: NH-080-A(209)T : 080 CH 332 H815501C

FUNDING: 94% FEDS 6% LOCAL

LOW BIDDER: FISHER SAND & GRAVEL CO. DBA SOUTHWEST ASPHALT PAVING

LOW BID AMOUNT: \$4,144,144.00

STATE ESTIMATE: \$4,113,826.00

\$ OVER ESTIMATE: \$ 30,318.00

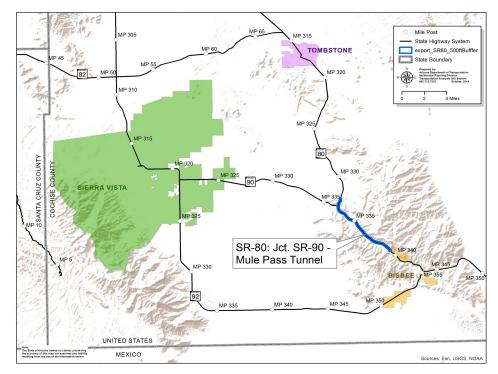
% OVER ESTIMATE: 0.7%

PROJECT DBE GOAL: 10.20%

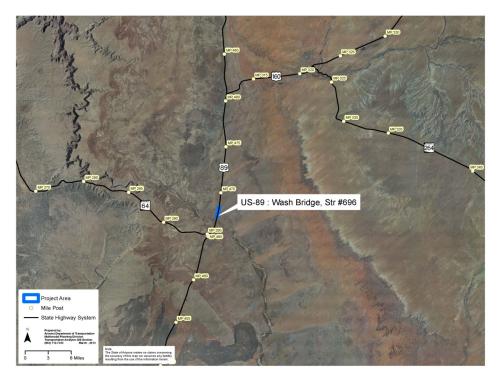
BIDDER DBE PLEDGE: 11.91%

NO. BIDDERS: 5

RECOMMENDATION: AWARD



*ITEM 5g :	BOARD DISTRICT NO.:	5
	BIDS OPENED:	February 27, 2015
	HIGHWAY:	CAMERON-BITTER SPRINGS HIGHWAY (US 89)
	SECTION:	WASH BRIDGE (STR #696)
	COUNTY:	COCONINO
	ROUTE NO.:	US 89
	PROJECT : TRACS:	NH-089-D(204)T : 089 CN 467 H862801C
	FUNDING:	94% FEDS 6% STATE
	LOW BIDDER:	VASTCO, INC.
	LOW BID AMOUNT:	\$ 148,200.75
	STATE ESTIMATE:	\$ 137,691.10
	\$ OVER ESTIMATE:	\$ 10,509.65
	% OVER ESTIMATE:	7.6%
	PROJECT DBE GOAL:	10.18%
	BIDDER DBE PLEDGE:	16.46%
	NO. BIDDERS:	4
	RECOMMENDATION:	AWARD



*ITEM 5h: BOARD DISTRICT NO.: 6

BIDS OPENED: February 27, 2015

HIGHWAY: PRESCOTT-ASH FORK HIGHWAY (SR 89)

SECTION: HELL CANYON BRIDGE

COUNTY: YAVAPAI

ROUTE NO.: SR - 89

PROJECT : TRACS: AC-EB-BR-STP-089-B(211)T : 089 YV 345 H851401C

FUNDING: 94% FEDS 6% STATE

LOW BIDDER: AMES CONSTRUCTION, INC.

LOW BID AMOUNT: \$14,357,136.80

STATE ESTIMATE: \$13,416,981.30

\$ OVER ESTIMATE: \$ 940,155.50

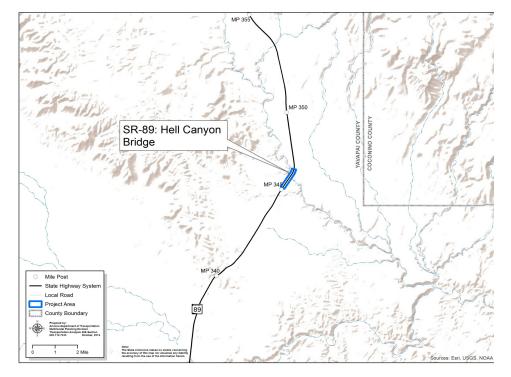
% OVER ESTIMATE: 7.0%

PROJECT DBE GOAL: 9.35%

BIDDER DBE PLEDGE: 9.99%

NO. BIDDERS: 7

RECOMMENDATION: AWARD



Page 185

*ITEM 5i: BOARD DISTRICT NO.: 5

BIDS OPENED: February 06, 2015

- HIGHWAY: HOLBROOK-SPRINGERVILLE HIGHWAY (US 180)
- SECTION: BEAVER DAM-RANCH (EB & WB)

COUNTY: APACHE

ROUTE NO.: US - 180

PROJECT : TRACS: STP-180-B(204)T : 180 AP 338 H752001C

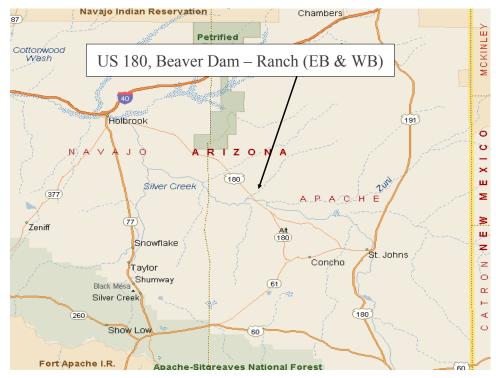
FUNDING: 94% FEDS 6% STATE

LOW BIDDER: SUNLAND, INC. ASPHALT & SEAL

- COATING
- LOW BID AMOUNT: \$3,668,000.00
- STATE ESTIMATE: \$3,804,277.00
- \$ UNDER ESTIMATE: (\$ 136,277.00)
- % UNDER ESTIMATE: (3.6%)
- PROJECT DBE GOAL: 3.36%
- BIDDER DBE PLEDGE: 9.86%

NO. BIDDERS: 5

RECOMMENDATION: AWARD



Page 188

*ITEM 5j: BOARD DISTRICT NO.: 5

BIDS OPENED: February 27, 2015

HIGHWAY: TUBA CITY-WINDOW ROCK HIGHWAY (SR 264)

SECTION: FISH WASH-CROSS CANYON

COUNTY: APACHE

ROUTE NO.: SR 264

PROJECT : TRACS: HSIP-STP-264-A(217)T : 264 AP 450 H813301C

FUNDING: 94% FEDS 6% STATE

LOW BIDDER: FNF CONSTRUCTION, INC.

LOW BID AMOUNT: \$12,308,985.14

STATE ESTIMATE: \$12,408,011.24

\$ UNDER ESTIMATE: (\$ 99,026.10)

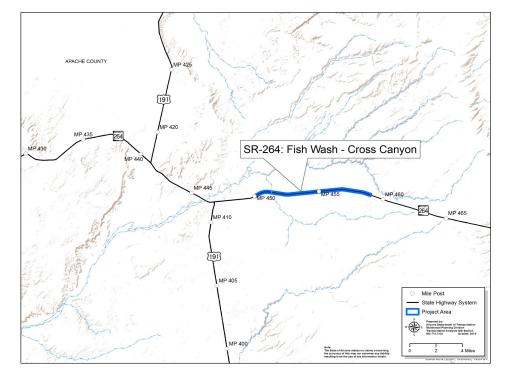
% UNDER ESTIMATE: (0.8%)

PROJECT DBE GOAL: 8.45%

BIDDER DBE PLEDGE: 8.50%

NO. BIDDERS: 4

RECOMMENDATION: AWARD



MINUTES STATE TRANSPORTATION BOARD SPECIAL MEETING 9:00 a.m., Tuesday, January 27, 2015 Human Resource Development Center (HRDC) Grand Canyon Room 1130 N. 22nd Avenue Phoenix, Arizona 85009

Pledge

The Pledge of Allegiance was led by Board Secretary Mary Beckley

Roll Call by Board Secretary Mary Beckley

In attendance: Kelly Anderson, Joe La Rue, Deanna Beaver, Bill Cuthbertson, Jack Sellers and Steve Christy (telephonically). **Absent:** None

Opening Remarks - None **Call to the Audience** - None

*ITEM 1: Construction Contract – Dallas Hammit

*ITEM 1.	BOARD DISTRICT NO.: BIDS OPENED: HIGHWAY: SECTION: COUNTY:	4 December 12, 2014 PHOENIX GLOBE HWY US 60 OAK FLAT TO MIAMI EAST PINAL	OF SUPERIOR
	ROUTE NO.: PROJECT : TRACS:	US 60 HSIP-STP-060-D(211)T : 060 PN 229 H581801C	
	FUNDING:	94% FEDS 6% STATE	
	LOW BID & SECOND BID:	FANN CONTRACTING, INC.	HUNTER CONTRACTING COMPANY
	BID AMOUNT:	\$ 7,392,601.10	\$ 9,560,069.11
	STATE ESTIMATE:	\$ 8,064,786.75	\$ 8,064,786.75
	\$ UNDER/OVER ESTIMATE:	(\$ 672,185.65)	\$ 1,495,282.36
	% UNDER/OVER ESTMATE:	(8.3%)	18.5%
	NO. BIDDERS:	6	
	RECOMMENDATION:	REJECT ALL BIDS	

A motion to approve Staff's recommendation to reject all bids for Item No. 1 was made by Joe La Rue and seconded by Deanna Beaver. In a voice vote, the motion carries.

A motion to adjourn was made by Joe La Rue and seconded by Jack Sellers. In a voice vote, the motion carries.

Meeting adjourned at 9:03 a.m. MST

Kelly Anderson, Chairman State Transportation Board

Floyd P. Roehrich, Jr., Deputy Director for Policy Arizona Department of Transportation STATE TRANSPORTATION BOARD STUDY SESSION IMMEDIATELY FOLLOWING THE SPECIAL MEETING 9:00 a.m., Tuesday, January 27, 2015 Human Resource Development Center (HRDC) Grand Canyon Room 1130 N. 22nd Ave. Phoenix, Arizona 85009

Pledge

The Pledge of Allegiance was led by Board Secretary Mary Beckley.

Roll call by Board Secretary Mary Beckley

In attendance: Kelly Anderson, Joe La Rue, Deanna Beaver, William Cuthbertson, Jack Sellers and Steve Christy (telephonically). **Absent:** None

Opening Remarks - None

Call to the Audience - None

STATE TRANSPORTATION BOARD STUDY SESSION – JANUARY 27, 2015

INDEX

PAGE

ITEM 1: DPS TRAFFIC INCIDENT MANAGEMENT	(DPS Captain Mike Prochto)

ITEM 2: 2016-2020 TENATIVE FIVE-YEAR TRANSPORTATION FACILITIES CONSTRUCTION	
PROGRAM REVIEW (Kristine Ward and Scott Omer)	36

1 (Beginning of excerpt.) 2 CHAIRMAN ANDERSON: Now we'll move into our 3 special work session. We've had the pledge. We've got a 4 quorum. Call to the audience? 5 UNIDENTIFIED SPEAKER: Mr. Chairman, I don't 6 believe we received any requests to speak for the study session 7 either. 8 CHAIRMAN ANDERSON: Okay. Good. 9 I do want to make one comment. Mary brought to 10 my attention that for the purposes of the agenda -- or the minutes from the meetings, we need to talk as loud as we can. 11 12 If we need to pass the mic around for questions, we can do that 13 as well, right? 14 MS. BECKLEY: And identify yourself if you can 15 before you speak so that the tape knows which person is 16 speaking. 17 CHAIRMAN ANDERSON: I think sometimes it's hard to identify who is speaking, so we'll make that clear. 18 19 At this time, I'd like to introduce Captain Mike 20 Prochko from the Department of Public Safety. I think, 21 Ms. Beaver, you had a question several months ago about 22 incidences on our highways, and Mike has had a very busy and 23 interesting evening, as well as morning as well, so maybe he can 24 qo over that. 25 So Mike, I'm going to turn that over to you, and

3

WWW.ARIZONACOURTREPORTERS.COM GRIFFIN AND ASSOCIATES - 602.264.2230

the floor is yours. 1 2 CAPTAIN PROCHKO: Good morning. My name is Captain Mike Prochko, with Arizona Department of Public Safety. 3 My normal job every day is I'm the Metro East commander. So I 4 5 command one of the largest districts in the State of Arizona; 6 also the busiest district in the State of Arizona, where in my 7 district alone, we'll take over 9,000 crashes, and we will take 8 about 32 percent of all the crashes in the State of Arizona will 9 happen in my district. So when we get an opportunity to talk 10 about traffic incident management, this is something that we 11 practice every day because we have to. We don't have enough 12 manpower not to practice traffic incident management. So I 13 appreciate the opportunity to come talk to you about this, and I 14 have a short presentation, and then following the presentation, 15 I'll be more than happy to answer any questions that you might 16 have. The Department of Public Safety has, you know, 17 18 investigated traffic collisions, obviously, since our inception. 19 I came on 20 years ago, and the way we investigated crashes 20 20 years ago is completely different than the way we investigate 21 crashes now. When I came on, we would investigate crashes. We would leave them in the middle of the highways. We would shut 22 23 highways down, and we wouldn't think twice about it. We didn't 24 think about congestion. We didn't think about the backup. The

> WWW.ARIZONACOURTREPORTERS.COM GRIFFIN AND ASSOCIATES - 602.264.2230

only thing that we really thought about was the investigation,

25

4

because that's what we were there for. We took care of the people involved in the collisions. We investigated them, and then we moved on. We really didn't think about what else we were causing because of what we were doing.

5 Two incidents kind of really pushed us in 6 different directions. In 1992, we were sued because we failed 7 to investigate a collision adequately. We try to clear the highway as quickly as we can. We didn't collect all the 8 9 evidence that we needed to in a criminal investigation. We lost 10 the case and we got sued. So that kind of swung the pendulum 11 the other way going, hey, you know what, slow down. Do an 12 investigation. Do a thorough investigation.

13 A few years later, in 1998, we got sued again. 14 If you remember, it was an I-17 crash where we had the highway 15 shut down for hours. We had a 60-mile backup because of the 16 amount of time that we had the highway shut down. Obviously the 17 governor at the time didn't like that, because some of her staff 18 was caught up in that backup, and so we got the mandate back down again going, pick up the pace a little bit. Let's go. And 19 20 so, you know, that pendulum kind of swung back and forth. So 21 we're really trying to, as a department, really to find where do 22 we clear the highways guickly, but still do the thorough investigation that we need to do as we move through these 23 24 crashes.

25

It became a bigger issue for us when we started

WWW.ARIZONACOURTREPORTERS.COM GRIFFIN AND ASSOCIATES - 602.264.2230

looking at us getting hurt out there on the highway. First 1 2 responders are obviously in a hazard every time we go out on the 3 highway, but it also strikes home to us when our department's 4 lost 29 officers in the line of duty. Of those 29, 16 were 5 traffic related, and 12 of those were involved in secondary 6 crashes. So they were out at a scene. Something else, whether 7 it was a minor crash, whether it was a fatality, whether we were 8 doing a DUI investigation, and someone has come into their scene 9 and caused a secondary crash and we lost an officer's life. 10 The latest one was two years ago in May, where outside of Wellton we had some officers that were investigating 11 12 the collision. They needed to block off the number two lane out 13 there, and a commercial vehicle came into their scene, flipped 14 one of the patrol cars, and then drove over one of our patrol 15 cars while an officer was inside of it doing the paperwork for 16 the collision. As you know, out there in that area in

17 Interstate 8 at Wellton, it's as straight as can be. There's

18 very little traffic, and it was one of those things where we

19 talk about, you know, the different types of drivers that are

20 out there. The driver just wasn't paying attention. He didn't

21 expect to see anything out there, and he went right over one of

22 our officers and killed him.

23 So we take it very personal when it comes to 24 dealing with traffic investigation. And it's not just us. It's 25 all first responders that go out there. You know, we look at

injury crashes where we take about nine people or first 1 2 responders out to every injury crash, whether it's law 3 enforcement, four people on a fire truck, two people on the 4 ambulance, a tow truck driver. It's about nine people that go 5 out. Across the country, there are three collisions every 6 minute that are injury collisions, so we look at 27 people going 7 out every minute. You times that by 60, you times it by 24, and 8 you very quickly get up into the 10,000 responders are going out 9 to these collision scenes all the time.

10 You start looking at the number of people that are affected by it and get struck and killed: 278 law 11 12 enforcement officers in 24 years that were struck and killed. 13 In 2010, five firefighters were struck and killed. You know, last year we just lost two more out on the east coast where 14 15 somebody came into their scene, and they struck and killed them. 16 Twenty-three highway workers were killed in 2010, as compared to 17 22 more in 2009.

18 One of the biggest things that you don't see on 19 this slide is the tow industry. The tow industry gets struck 20 and killed more than any other first responder that's out there. People just don't pay attention to them. They don't move over 21 for their lights. So when we started looking at our traffic 22 23 incident management, we incorporated them into it as well, 24 because they were getting hurt out on our highways, and we 25 wanted to make sure we insured their safety as well.

WWW.ARIZONACOURTREPORTERS.COM GRIFFIN AND ASSOCIATES - 602.264.2230

1	Outside of the first responders getting hurt,
2	obviously there's a financial aspect to it. When we talk about
3	oops. Okay. Sorry about that.
4	UNIDENTIFIED SPEAKER: (Inaudible)
5	CAPTAIN PROCHKO: Back up one.
6	Obviously there's a financial aspect to people
7	sitting in congestion. Again, I didn't think about it 20 years
8	ago, but as a district commander, I think a lot about it now.
9	And so when we look at the amount of money that is lost just by
10	people sitting in congestion, we really take that serious, and
11	we want to keep that stuff rolling along as much as we can as
12	well.
13	These are the two types of congestion, as you're
14	well aware. There's re-occurring congestion and non-reoccurring
15	congestion. When we talk to our officers, we talk to them about
16	the non-reoccurring congestion. That's us. If you look at this
17	pie chart, 25 percent of all congestion is traffic incidents.
18	That's us. That's what we do every day. That's us making
19	traffic stops. That's us going out there and helping people
20	that are broken down on the side of the highway. That's us
21	going out there and investigating these collisions. So when we
22	look at how we affect congestion, we have the biggest part, just
23	by based on how we do our jobs. We can have the biggest effect
24	on congestion, and we're already out there. So that's what we
25	really wanted to address.

WWW.ARIZONACOURTREPORTERS.COM GRIFFIN AND ASSOCIATES - 602.264.2230 8

9

When we talk about secondary crashes, a secondary crash is a crash that is the result of some primary incident, whether it was someone broken down, whether it was a crash -another crash that happened prior to that crash, whether it's a traffic stop that's being made, people slow down, and then someone runs into the back of someone else. We consider that a secondary crash.

8 Nationally, 20 percent of all crashes are 9 secondary in nature. Okay? That is a lot of crashes that are 10 happening because of that primary incident. When we look at fatal crashes, 18 percent of all fatal crashes are secondary in 11 12 nature. And so when -- we sit there and think about, you know, 13 how can we move traffic along and why should we move traffic 14 along, 15 percent of our fatal collisions are -- or 18 percent of our secondary crashes are fatalities. That's a huge number 15 16 that we can go out there and address right away.

17 There's been some studies done on, you know, traffic congestion based on these different incidents. A 18 19 vehicle sitting on the side of the roadway, for every minute that it sits out there, there is a 2.8 percent chance of a 20 21 secondary crash based on that vehicle being out there, based on 22 us being out there on the side of the roadway. You do the math 23 real quick, and you start looking at if we're out there for 30 minutes, 33 minutes, we're pretty much guaranteed a secondary 24 25 crash. The problem that we have is that we don't know when that

> WWW.ARIZONACOURTREPORTERS.COM GRIFFIN AND ASSOCIATES - 602.264.2230

secondary crash is coming. Is it the first minute or is it the
 34th minute? So time is of the essence for us on trying to get
 stuff moved off the highway as quickly as we can.

4 The other step that's up there, for every minute 5 a roadway's blocked, it takes four minutes to clear the queue. 6 Again, stuff I never thought about when I was first, you know, 7 coming on the roadway. As I leave, I go to lunch because we've been out there for so long, and that's -- that traffic is still 8 9 sitting out there trying to go through. You know, it happens all the time. You drive here in the metropolitan Phoenix area, 10 and traffic just comes to a stop for some reason. You have no 11 12 idea why, because at a certain point it opens back up. You get 13 there, and it's like, there was nothing here. Well, how long 14 ago was that incident there that had caused it to kind of back 15 up? And where was the original? 16 There's been studies shown in Seattle where they 17 watch the traffic cameras and how traffic is flowing, and 18 there's one where they actually watch a crash scene and how it 19 backed up all the other traffic. They get the crash completely 20 moved out of there, and the backup or the queue is two miles 21 back from where the original crash was. It's just the flow of 22 traffic. So we really pay a lot more attention to that to see 23 what we could do to make it better. 24 So what do we do from a traffic incident

25 management side? We pretty much have a three-step approach

11

1 that's kind of -- it narrows it down into the Reader's Digest
2 version. Education is huge for us, performance measures and our
3 personnel. How do we deploy them?

4 The first thing with the education, under SHRP 2, 5 the Strategic Highway Research Plan, they developed -- they 6 brought a team together called the Traffic Incident Management 7 Coalition back in 2004. What they brought is they brought first 8 responders together, and they said, how do we address the 9 congestion problem that we're having? You know, they really 10 looked at the four aspects of traffic, and they said 11 reliability. That's the one we really want to focus on, and 12 what can we do?

13 They came up with the national unified goal, 14 which is responder safety, safe, quick clearance of the 15 highways, and the prompt, reliable (inaudible) communication. 16 We want to make sure our first responders are safe. We want to 17 get it off the highway as quickly as we can so we can reduce the 18 congestion, we can provide for the safety, and just being able 19 to have everyone on the same page.

20So what did they do? They came up with a21four-hour training class that is a multi-disciplinary class. It22is the first time in my career that I've had the police23departments or law enforcement, fire, DOT personnel and the24towing industry all come together and sit in one classroom and25talk about how we investigate crashes and what's everybody's

WWW.ARIZONACOURTREPORTERS.COM GRIFFIN AND ASSOCIATES - 602.264.2230 1 responsibility.

2 We've all heard about the incidents between fire 3 and law enforcement where fire will block our lanes. We'll sav. 4 hey, move the fire truck. They won't move the fire truck. We 5 say, badge and gun, we're in charge, and we put handcuffs on 6 them, and we arrest the fire captains. Obviously when that 7 happens, it doesn't go well for anybody. We've had it here in 8 Phoenix. We've seen it in California. We've seen it across the 9 country. And so we really need to kind of get everybody 10 together and go, fire, why do you do what you do? And they sit 11 down and they go, hey, we do it for safety. This is why. And 12 in law enforcement, we say, huh, that makes a lot of sense. 13 Okay? And so it was just that kind of bringing the minds 14 together to talk about why everyone does it. 15 The towing industry, you know, where do we want them to park so that they come in in a safe location and go 16 17 exactly where we want them to go? Never has happened before in 18 my career. I've never heard of it, because they're a private 19 industry. They're making money on these collisions, and 20 everyone else are public sector employees. So it was a huge 21 difference, a huge shift in the paradigm, so to say, to have 22 those guys come into our things. 23 So right now in Arizona, we've trained over 3,000 24 of our first responders in the traffic incident management 25 class. Our agency as well as ADOT has mandated it for all of

> WWW.ARIZONACOURTREPORTERS.COM GRIFFIN AND ASSOCIATES - 602.264.2230

12

highway patrol personnel, as well as the ADOT people that
 respond out there on the streets, have mandated it for them as
 well. It is a huge team effort to get this out to everybody.
 Our next stint is really trying to get it out more to the fire
 department personnel and the city agencies, so when they come
 out, even on the city streets, they are kind of doing things the
 same way we are so that we can all do it as safely as we can.

8 The handout that I provided for you was just a --9 the first lesson in the four-hour class. You can kind of see 10 how we break down the (inaudible) time line on page 2. But it 11 also, on that first page, we talk about the D drivers, and we 12 talk about the five Ds on driving: The drunk, the drowsy, the 13 distracted, the drugged, and believe it or not in Arizona, we don't have some of the smartest drivers once in awhile, and so 14 15 we call them just our plain dumb drivers.

And it's not just here in Arizona. It's across 16 17 the country. This is a class that's being taught across the 18 country, because we have to make sure every -- all the first 19 responders pay attention and say, you know what, just because we 20 shut the highway down and we have a fire truck blocking the 21 lanes doesn't mean that we're all safe. These are the people 22 that are hurting us. So we really want to bring that to 23 everyone's attention so that they understand what's going on. 24 So is it really making a difference? We're 25 reducing the amount of secondary crashes that we're having.

> WWW.ARIZONACOURTREPORTERS.COM GRIFFIN AND ASSOCIATES - 602.264.2230

Like I said before, the national average for secondary crashes 1 2 is 20 percent. Our agency, for our secondary crash rate, is about 7 percent. In my district, we're at about 10 percent for 3 4 secondary crashes. So we've made a huge effort. You know, we 5 travel across the country talking about what we do in traffic 6 incident management, because other states want to copy what we 7 do. We've had such an impact on reducing our secondary crashes 8 that it's phenomenal.

9 We are probably number three or four in the 10 nation for teaching the traffic incident management class across the country, and so we're continuously out talking about what we 11 12 do, and it makes it really great. You look at some of the 13 crashes that we've taken, you know, 26,000 crashes that we took, 14 247 were fatal, 7 -- almost 7,500 were injury. When you look at 15 how many crashes we take and take a look at it and go, okay, 16 26,000 crashes, because you're 10 percent below the national 17 average, we reduced 2,600 crashes that we didn't take because of 18 our traffic incident management. So that is absolutely huge for 19 us. 20 And this kind of talks about it a little bit

21 more. 6 percent secondary crash rate, 540 of them -- these are

- 22 officers that are involved in. 54 of the crashes involved first
- 23 responders. So we have a 3.3 rate of all secondary crashes for
- 24 first responders. We look at that as well. You know, how are
- 25 we getting it? How often are we struck in -- involved in these?

1The numbers that I showed before, those were the2first responders that were killed. We don't even touch upon the3number of officers, first responders that are hit at these4different scenes that survive their injuries, but maybe, maybe5not, they come back to work. So that's another factor that we6take a look at.

7 So the second thing that we do is we talk about performance measures. We have the theory of if we don't measure 8 9 it, it doesn't get any better. So we look at four different 10 things -- or three different things about performance measures. 11 How long does it take us to clear the roadway? How long does it 12 take us to clear the entire incident? And was there any 13 secondary collisions? If there was a secondary collision, did 14 it involve a first responder?

15 I like to joke to my quys. I sit in my office and come up with some great ideas on how we can improve traffic 16 17 incident management. They kind of snicker and go, yeah, okay 18 boss. But when we come up with these different ideas on how to 19 do it, without these performance measures, we have now idea if 20 we've made a difference. So we really rely on these performance 21 measures to go, okay, this is our baseline. This is the change 22 that we made and when we made it. Now, is it making things any 23 better? And so that's what we really look back to.

24 We're now in the process of having my sergeants 25 in my district use this data to go, okay, where are the crashes

> WWW.ARIZONACOURTREPORTERS.COM GRIFFIN AND ASSOCIATES - 602.264.2230

at? Where are the secondary crashes at? Deploy your people to 1 2 them. And it's a different way for us to do business. You know, we -- in the past, we just let guys go. You know, they 3 4 were -- within the district, as long as you were within your 5 district, you went. And now we really concentrate on, hey, you 6 know what, this is our crash picture. Go into our crash picture 7 and go make a difference in there. And we're starting to see 8 the numbers really come down through it. 9 When we talk about -- when we're dealing with 10 this as well, one of the things that our agency does is we have 11 a push, pull, drive mentality, where if there's a crash that's 12 blocking and it's a minor crash, we'll push the cars out of the 13 way, we'll pull them out of the way or we'll drag them out of the way. Again, it's all geared towards these numbers of going, 14 15 get the stuff out of the highway. 16 Now, when we get into the crashes like this 17 morning on I-17, you have a wrong way crash where there's a potential death, criminal charges are going to be involved, it's 18 19 a whole other ball game. You know, we still have to slow things 20 down and have the criminal prosecutions take place. Okay?

21 Where we make our biggest difference is these

22 minor property crashes. Not injury, two cars crash, they're

23 sitting in the middle of the roadway, get those off. Minor

24 injuries, get those off. Major injuries, get them out -- get

25 them taken care of, get the patients transported. Now get it

off the highway. So we're really looking towards, you know,
 getting everything progressing, doing more than one thing at a
 time to get this stuff moved off the highway, and it's based on
 having these performance measures as our guide.

5 The last thing that we have done and -- or the 6 most current thing that we've done is we've started putting 7 department personnel into the Traffic Operations Center. This 8 has been a huge help. This is one of those things where, you know, we now have eyes that can see the entire valley here in 9 10 Phoenix, and this is a tremendous help to us. It started in 11 July of this year, this past year, when we promoted a new 12 sergeant into the TOC, and we're now in the process of assigning officers into there as well. And one of the biggest things that 13 14 these guys do for us is they give us the eyes that can see the 15 crash before we get there.

In my district, it takes me 20 minutes from the 16 time I call the tow truck to the time the tow truck gets there 17 18 on average. If I could have someone sitting in the TOC and go, you need a tow truck, you need two of them, based on my 19 20 experience of investigating crashes and being able to see it out 21 there, they can start that tow truck five, ten minutes faster 22 before my officers even get there, and it's going. So we've 23 started that 20-minute clock. That is a huge asset for us. Or if they can say, hey, you know what, the crash 24

25 is over here. The crash is off right. They're moving the crash

WWW.ARIZONACOURTREPORTERS.COM GRIFFIN AND ASSOCIATES - 602.264.2230

1	off. We know exactly where it is. And so it becomes a team
2	effort of dealing participating with the Department of
3	Transportation people, sitting in there with them, seeing what
4	they have and really being able to move that along. And it
5	makes them a tremendous asset to have that as an officer,
6	because they can look right into our cab, into our
7	computer-aided dispatch and see the exact call. They can see
8	all the information.
9	So if they say, hey, you know what, this looks
10	like we're going to have to shut this down for awhile, they're
11	sitting in the TOC, and we can have that direct communication
12	with ADOT to say, hey, can you bring alert out? You're going to
13	have some damage to the highway. Start thinking about how we're
14	going to fix this. And it makes it a tremendous asset that we
15	all work together. We're all in the same room.
16	The PIOS, we can give the direct information to
17	the PIOS that's sitting in the TOC, and they can put out the
18	information that's accurate, and it's exactly what we need to
19	have out as far as when's the highway going to reopen, you know,
20	what's going on out there? And it really makes it a team effort
21	to kind of get it together.
22	This is kind of, again, the same thing. Timely
23	updates. The biggest thing like I said serve as that
24	point of contact. We're sitting in there with them. You know,
25	we have our radio systems. We're talking back and forth. We're

WWW.ARIZONACOURTREPORTERS.COM GRIFFIN AND ASSOCIATES - 602.264.2230 18

sending it to the dispatch center, but if you can't see our cab
 and we restrict it down, obviously there's law enforcement
 sensitive material that's inside our cab, so without having that
 officer being able to look directly at it, it really reduces the
 amount of information that's there.

6 So is it working? It is. You know, we talk 7 about the number of secondary crashes. You know, it's really 8 working. We have a 6 to 7 percent crash -- secondary crash rate 9 as compared to the national average. Again, it's tremendous. 10 Would we like to reduce all the primary crashes? Absolutely. 11 But being able to control those secondary crashes are huge for 12 us. It increases first responders, you know, being able to go 13 do other things. If I'm not investigating a crash, I can go 14 concentrate on those hazardous violations and get people to stop 15 before they're involved in that primary crash. And just, again, 16 reducing that non-reoccurring congestion. That's that 25 percent that we participate in, and if we can reduce that, 17 18 that's great. You know, we kind of get that reliability factor 19 back and going.

20 Quality of life of the motorist. Everyone hates 21 sitting in traffic. I hate sitting in traffic every morning. 22 So if we could reduce that, great. Harmful environmental 23 impacts, when we talk about, you know, our air quality, stuff 24 like that, keeping traffic moving, obviously a benefit. 25 And the stakeholders, availability of training,

WWW.ARIZONACOURTREPORTERS.COM GRIFFIN AND ASSOCIATES - 602.264.2230

1	better responders in natural disasters, you know, we talk about
2	the floods that happened, you know, a few months back. Luckily
3	I was out of town for those, but having, you know, the ability
4	to see where things were at and be able to send that stuff out
5	to our officers, again, that's a tremendous asset having our
6	officers in the TOC and, you know, it just shows the great
7	cooperation that we have with ADOT and our department to do
8	that.
9	That is what I presented. I hope that answers
10	the questions that you are guys were looking for, but I'm more
11	than happy to answer any questions that you might have.
12	CHAIRMAN ANDERSON: Questions or comments of
13	Captain Prochko?
14	MS. BEAVER: Deanna Beaver.
15	I'm not sure that it answers what precipitated us
16	inviting you to come. It had to do more with, there were
17	several last summer, incidents on I-17, but I think it gives us
18	perspective. Somehow it seems when there's a backup, the
19	general public thinks it's ADOT's problem, and we have to turn
20	it over to you all, the first responders, as opposed to ADOT
21	handling it. And so this for public benefit, it kind of
22	allows them to see that there is a process. I think some and
23	I don't know that there's a fix immediately for the I-17
24	problem, if there was maybe more frontage roads or something,
25	but they seem to be in that stretch between about

MS. BEAVER: -- Sunset Point area where, you know, they're either going to have to go around through Prescott and down or -- you know, or sit it out.

UNIDENTIFIED SPEAKER: Sunset Point.

1

2

3

4

5 CAPTAIN PROCHKO: That's one of the things that 6 we still talk about. You know, I talk a lot about what we do 7 here in the valley, but this is a statewide initiative with the 8 training now. So when the officers are responding to those 9 crashes that happen up on I-17, they're doing the exact same 10 things that we do down here in Phoenix. They're trying to drag 11 it out of the lanes. They're trying to take them off the 12 highway if they can, and they're trying to reopen the highway as 13 quickly as possible. That is their goal, as long -- in addition 14 to investigating the collision.

15 So when backups happen, you know, there are times 16 where it just takes us time. You know, if a commercial vehicle 17 rolls over and blocks all lanes, we can't drag that off the 18 highway. But what we do is we can drag it off to the side once 19 we get the, you know, heavy-duty tow trucks there, and we will 20 start opening up lanes as quickly as we can. One of the things 21 that we talk about in the four-hour class is only keeping the 22 amount of lanes closed that you need to keep closed, and incrementally opening those lanes back up as quickly as you can. 23 24 So before where we would just roll over a 25 commercial vehicle, continuing to let them block all the lanes,

> WWW.ARIZONACOURTREPORTERS.COM GRIFFIN AND ASSOCIATES - 602.264.2230

now we're to a point of where we're starting to try to drag it
 off in two lanes so that we can start opening up at least one
 lane, try to get the traffic flowing. If we can roll it back up
 onto the shoulder and open the second lane up, we will do that.
 So our goal is to try to open up the highway as quickly as we
 can.

7 So we are doing things now -- before where we 8 would do one thing at a time, the way we investigate our 9 collisions now is we're doing multiple things at the same time 10 with the idea of we've got to get these lanes open. I will tell 11 you, we pressure our officers as much as we can with that 12 mindset of what can we do to open these lanes of travel. In 13 some places, you know, here in Phoenix it's easy to drive people 14 around, get them off at the next exit. You know, it's a mile 15 down the roadway. Come right back on or use the frontage road. 16 There's some places in the mountains, you know, going up in that 17 stretch that there's just really nowhere to take them. 18 So that's where we really rely on our officers to 19 go, you know what, open it up as quickly as you can, and they 20 know what they're supposed to be doing. They are trying to open

21 it up as quickly as we can. Is there still going to be backups?

22 There are. You know, like I said, if something completely

23 blocks it, we can't do anything about that. It's going to take

24 us time.

25

If it's a fatality where there's going to be

23

1

2

3

criminal charges involved, it's going to take longer. You know, 1 2 it just really is, because we have a responsibility to go out 3 there and investigate those crashes and prosecute people that 4 cause those crashes, just like if anyone's family member was 5 struck by someone going the wrong way who was intoxicated, they 6 would want us to do as much as we can to investigate that crash 7 and prosecute those people. We handle that every time, and a 8 lot of times those are the ones that slow us down. We make up 9 the time as guickly as we can on the smaller ones, but on the 10 bigger ones, it happens. You know, we just don't have any 11 alternatives. We try to open it up as quickly as we can, but if 12 there's criminal charges or if it's a commercial vehicle that's 13 -- one that's (inaudible), it does take us more time. 14 MR. CHRISTY: Mr. Chairman. 15 CHAIRMAN ANDERSON: Mr. Christy. 16 MR. CHRISTY: Good morning, Captain. This is Steve Christy down in Pima County. First of all, thank you for 17 18 your presentation and being here this morning. Second of all, 19 thank you for your service to our state. 20 A couple of observations or -- a question related 21 as well. Sometime ago I was over in California going on a 😔 22 one of the major interstates there, and it was guite congested. 23 You know, all the four or five lanes were pretty full with 24 traffic, and out of nowhere a California highway patrol car, an 25 officer appeared before us, and he began moving across the lanes

> WWW.ARIZONACOURTREPORTERS.COM GRIFFIN AND ASSOCIATES - 602.264.2230

in a fishtailing, fanning motion, very gently, but assertively at the same time, gently slowing down all the traffic in all the lanes.

4 And, you know, your first reaction to that is, 5 you know, what's this guy doing? And within a couple of miles, if that at all, we all -- all of us in that traffic pattern came 6 7 upon a pretty significant traffic accident. And I thought it 8 was remarkable that there was that kind of communication that 9 they were able to bring onto the oncoming traffic approaching 10 this accident an officer who could effectively slow down the 11 oncoming traffic in a method that prevented any additional 12 accidents upon that scene. So I'm wondering if that type of 13 communication is utilized in our own state under those same sets 14 of circumstances. 15 And my second guestion is, we now have a law that if there is a first responder vehicle on the berm or the 16 17 shoulder, that the law states that you must move into the far 18 lane away from it or at least slow down. My question regarding 19 that is how much enforcement do we do as far as making sure that 20 that happens? Do -- are people being ticketed if they don't get 21 over to the passing lane from the shoulder lane if there's a 2.2 first responder in the shoulder? 23 CAPTAIN PROCHKO: Okay. I'll take the first one

24 dealing with traffic breaks. What you're describing is what we 25 call a "traffic break" here in Arizona. A lot of times what

WWW.ARIZONACOURTREPORTERS.COM GRIFFIN AND ASSOCIATES - 602.264.2230

Page 34 of 202

25

happens is we'll get phone calls saying we have a drunk officer
 out on the side -- down the highway, because he's traveling
 across all the lanes and swerving all over the place.

We do traffic breaks all the time, and we do them in different circumstances where if there's debris out there in the middle of the highway and we have to send someone out into the highway to go remove that debris, we will try to get another officer out there to do the traffic break so that the officer can run out to the middle of the highway, grab the debris and take it off.

We will also use that if we have people that are off left on a highway, whether they have a flat tire, whether they're -- whatever it is, and we will push, pull, drag them off and try to get them off the highway as well, really trying to reduce that 2.8 percent per minute that they're out there on the side of the highway, trying to prevent that secondary crash. So we do do that a lot.

18 One of the biggest times that we do it in the --19 really trying to affect traffic is in Tempe when they have the 20 4th of July celebrations where traffic wants to stop and watch 21 the fireworks. And we will do those traffic breaks to make sure 22 that we slow traffic down and just kind of keep them flowing, because they're following law enforcement. And it kind of tends 23 24 to keep them going, as well as we'll have other personnel making 25 sure that no one stops on the highways.

> WWW.ARIZONACOURTREPORTERS.COM GRIFFIN AND ASSOCIATES - 602.264.2230

1 So we do utilize those for different scenarios. 2 A lot of times it's a manpower issue. If we can get more people 3 back there or how many people we have to investigate the 4 collisions, but we do utilize those in the same ways. If 5 something's in a bad area, we'll do that as well, try to get 6 people to slow down. If it's coming around a blind curve and 7 we're blocking, or if it's over a hill, something like that, we will do the exact same thing. 8

9 As far as the next one, for the move over law, 10 the move over law is tough. A lot of times when we're sitting 11 on the side of the roadway, whether it is a traffic stop or 12 we're investigating a collision, and someone violates the move 13 over law, it makes it hard because we're already tied up. We 14 can't go then run down that person for not moving over. So we 15 look at the move over law more as an educational standpoint for the motoring public to get them to understand the hazards that 16 17 we face out there and get that voluntary compliance to move 18 over

19Do we do details? We do. And we will set it up20where we're be on a traffic stop, and then we will have other21officers watch or sit further down in the roadway where they can22call people out. We put them in a two-man unit going, hey, so23and so, this is the type of vehicle that didn't move over. But24for the most part, it's a hard one to enforce because of the way25that the law is written, that it's a move over or slow down, and

1 the slow down portion makes it tough for us. You know, how do 2 you enforce slowing down? So if I take my foot off the gas and 3 I slow down two miles an hour, am I in compliance with the law? 4 That one's hard. So it's more of an education and getting the 5 compliance, the voluntary compliance of people to move over. 6 But that's another one that we talk about all the time.

7 MR. CHRISTY: Yeah, I do see pretty significant 8 compliance. But, of course, compliance is only gone through or 9 followed if there's that threat of some sort of fine or traffic 10 ticket accompanied with it. But yeah, I do -- I can see it 11 would be really, really difficult to try to enforce that.

12 CAPTAIN PROCHKO: It is. And it's one of those 13 that we will take the enforcement on it. And like I said, we'll 14 do different details and, you know, you'll see different times 15 where in cooperation, again, with the TOC where they will post 16 up onto the DMS boards the move over law, again, just really 17 trying to educate the public on, you know, the hazards and why 18 we're asking them to move over or slow down.

CHAIRMAN ANDERSON: You know, I -- first I want to say this is excellent information, and as I reflect back on many times that I've been on I-17 and I think stuck in some of those incidences -- and I think I was in that 1998 one, because it was, like, six fatalities up there, and there was helicopters circling, and the highway was closed down just for hours, and we

MR. CHRISTY: Thank you, Captain.

19

WWW.ARIZONACOURTREPORTERS.COM GRIFFIN AND ASSOCIATES - 602.264.2230

were all camped out there. 1 2 And then this past summer, I was stuck on I-17 3 again, and as I listened to your information and I thought --4 reflected back on the observations, I could now tie together the 5 changes. Because, you know, there was a message board alerting 6 us to the crash, and I knew to call on, you know, the cell phone 7 to get information, and we knew that it was at a certain 8 milepost. And, you know, based on, you know, how the traffic 9 was flowing, we said, well, it's easier just to slug it out 10 through versus find an alternative. And as we got closer, you 11 know, the commercial vehicle had all the lanes blocked. It was 12 out at Camp Verde, going up the grade. But a small tow trucked 13 had pulled the back of it. So there was one lane. We were all 14 crouched to one lane, and you know, ADOT was deployed there, you 15 know, DPS was deployed there, and it was kind of interesting. 16 And so thank you for all of that and all the work you're doing. 17 I guess the question that I had is you started 18 off saying that in 1992, DPS was sued because it didn't do a 19 thorough enough investigation. Then later DPS was sued because 20 we spent too long. You've got great performance measures. Do 21 we now have kind of standards that are codified that savs, okay, 22 this is what needs to happen so there's no more suits going to 23 happen? I mean, where does that stand? 24 CAPTAIN PROCHKO: Well, you know, we really --25 obviously, you know, we can get sued for, you know, whatever,

WWW.ARIZONACOURTREPORTERS.COM

GRIFFIN AND ASSOCIATES - 602.264.2230

Page 36 of 202

28

1 you know. No matter which direction we go, we're going to get 2 sued. You know, it's kind of like our pursuits. We get sued if 3 we chase people. We get sued if we don't chase people. And 4 that's just kind of the nature of the business, and we 5 understand that.

6 What we have to rely on is being able to go into 7 court and go, this is why we do what we do. These are what's 8 happening across the nation, and these are the results based on 9 what we do. And I think now that we are one of the leaders in 10 the nation for traffic incident management, it really makes it 11 nice that we can go into court and go, look, this is why we do 12 it, and the rest of the country is following us, and it gives us 13 a defense on why we're doing what we do.

14 Is there more that we could do? Absolutely. You 15 know, we're always trying to progress as much as we can. You 16 look at Georgia and you look at Florida, and they have incentive 17 programs for removing commercial vehicles out of the highways 18 and out of the travel lanes and getting them off the side of the 19 roadway, where they have an incentive, where they'll pay their 20 tow companies X amount of dollars if within two hours of the 21 time called, they can get it out of the highway. There's an 22 incentive going, we'll pay you this money, and if you don't do 23 it, there's a threat of a fine. They've never fined anybody, because the tow companies want that money. 24

25

And so, you know, that's one of the other things

WWW.ARIZONACOURTREPORTERS.COM GRIFFIN AND ASSOCIATES - 602.264.2230 1 that we were looking at, because that's really our biggest -2 you know, biggest factor that we need to deal with is commercial
3 vehicles. We can't pull it with our car. You know, if it rolls
4 over, it's just going to take us time to get there. If we can
5 work towards doing something like that that we can say, hey, you
6 know what, you have two hours, get it out of the highway. I'll
7 take two hours over eight hours every day.

8 And it's just that incentive to go -- you know 9 what, they laugh at us going, why do you pay people by the hour? 10 We pay them by the job. So it kind of gives them the incentive 11 to hurry up and get this thing going. So we're looking at. You know, there's some legislative changes we have to make to do 12 13 something like that, you know, because of the, you know, 14 potential for additional damage done to the commercial vehicles 15 when we have people dragging them off the highways instead of 16 just rolling them back over. So we have to look at that side of 17 it still, but that is one of the things that we want to look at, 18 I mean, down the road, because that's probably our next step on 19 how we can make it even better. So we're continuously looking. 20 CHAIRMAN ANDERSON: Follow-up, Ms. Beaver. 21 MS. BEAVER: Chairman Anderson, I would just like to know with regard to the training that you're talking about 22 23 you're doing, how much outreach do you do beyond the 24 metropolitan area? Fifteen counties, is there that first 25 responder coordination throughout this state, or where are we at

> WWW.ARIZONACOURTREPORTERS.COM GRIFFIN AND ASSOCIATES - 602.264.2230

31

1

2

4

6

8

9

2 CAPTAIN PROCHKO: Absolutely. The 3,000, over 3 3,000 first responders that we've trained are statewide. We 4 were just in -- down in Nogales, Yuma and Douglas -- one other 5 place down south where we were doing train the trainer classes. 6 We have classes that are going up on the indian reservations. 7 We take it to -- you know, across the state. We have trainers 8 across the state, and it's the great teamwork of DPS. ADOT and the fire departments that will go out together. Because we 9 10 don't want it just to be law enforcement going out, going, hey, 11 this is the way you need to do it. We don't want to be the 12 state, jamming it down people's throats going, hey, this is how 13 you have to do it.

on that?

1

14 We need the buy-in. So if I go in front of fire 15 departments, law enforcement and ADOT personnel or DOT 16 personnel, whether it's the state or county, I want 17 representatives from them as well teaching so that I can give my 18 perspective, we investigate it, but then I have a fire captain 19 or a fire chief standing right next to me going, this is how I 20 want my fire guys to do it across the state. And it really 21 gives us that buy-in from different perspectives going, we need 22 you guys to do this. It is beneficial for us to do it this way. 23 So we're having tremendous success going across 24 the state. We actually have better success in the smaller 25 towns, because they don't get as much training, so when they

> WWW.ARIZONACOURTREPORTERS.COM GRIFFIN AND ASSOCIATES - 602.264.2230

have the ability to have that type of training, they eat it up, and they're having tremendous success out there.

3 Here in the valley, we have some fire departments that we're getting on and, you know, a lot of it though the DOT 5 personnel and the DPS personnel. We're really trying to look at and bring in the fire personnel and really get into the cities 7 to get them to understand on when they come to our scenes, what we're looking for them to do as far as -- and as well as getting their perspective on, hey, this is why we do what we do.

10 So it is a -- it's a team effort. It's not DPS. 11 It's not ADOT, but it's all the first responders working 12 together for this training now, but it is statewide, and it's 13 actually international. When you go to Mexico, they are 14 practicing traffic incident management down there based on the 15 training that we have provided for them. They just asked me to 16 go three hours into Mexico. I'm not sure if I'm going to do 17 that yet, but they want that same type of training, because they 18 see the benefit of it and it's tremendous.

19 MS. BEAVER: Thank you. 20 MR. SELLERS: Mr. Chairman. 21 CHAIRMAN ANDERSON: Mr. Sellers. 22 MR. SELLERS: Yeah. First of all, Captain, thank 23 you. That was very, very good information for us to have on the 24 way you manage that. But I just want to comment on the --25 putting the officer in the Traffic Operations Center. When that

3 obviously it's so cost effective that we felt we need to move 4 forward with this, and we'll work out how it's going to be paid 5 for as we go. So congratulations on that 6 CAPTAIN PROCHKO: Well, thank you. 7 Like I said, as a district commander, I love it. You know, I love having an officer that can sit there and see 8 9 what's going on and start directing resources before we get 10 there, because it is increasing our time, you know. Five 11 five minutes, ten minutes are huge to us. So if we can start 12 that tow truck five, ten minutes before we even get there 13 because we know something's going to have to be towed, that's 14 huge for us. 15 We're looking for more ways that utilize that. 16 We just had the President here, and on the route, we had a 17 crash. And either the people that were scheduling the

came to our MAG Transportation Policy Committee, the big

question seemed to be how are we going to pay for this? And

1

2

18 Presidential visit or, you know, working that Presidential 19 visit, I asked them, I'm like, hey, did you have -- just let the 20 TOC know, to let them know so that they could be watching the 21 route. And the captain's like, wow, I never even thought about 22 using them for that.

So we're -- you know, it's new to us as well, so we're continuously looking at different ways, because he can see the entire route on the highway, and that's a tremendous asset

> WWW.ARIZONACOURTREPORTERS.COM GRIFFIN AND ASSOCIATES - 602.264.2230

34
to have when we talk about security or we talk about, hey,
something just happened on the highway. If we have to change
routes, by knowing that ahead of time, it's tremendous. So it's
going to be a great asset and, you know, based on my opinion,
definitely worth the time, the expenditure to have that done.
CHAIRMAN ANDERSON: You know, maybe I can wrap
this up, Captain Prochko. As chairman of this prestigious
board, I've never been pulled over for speeding or any other
infraction, but I've seen those people who have been pulled
over.
(Speaking simultaneously.)
CHAIRMAN ANDERSON: You can be his first.
UNIDENTIFIED SPEAKER: (Inaudible.)
CAPTAIN PROCHKO: Maricopa, correct.
CHAIRMAN ANDERSON: Yeah. But I've thought to
myself, if the lights appeared behind me, do I immediately pull
over, or if there is a pull off or a safer place to pull off
maybe a quarter of a mile ahead, maybe it's a you know, a gas
station, whatever, do I take that initiative to do that, or I
mean, what do you suggest, and what do most public safety
personnel suggest?
CAPTAIN PROCHKO: That's another that's
another step that we're trying to get with our officers. We
would like them to make the initial stop, if someone pulls off
right onto the shoulder, we would like for them to make contact,

receive the paperwork, their driver's license, registration and
 insurance, and then take them off to the next exit so that they
 conduct the traffic stop. Again, the 2.8 percent per minute for
 that secondary crash. We're not there yet.

5 You know, we're trying to break officers who've 6 been doing this for 10, 15, 20 years where they make their 7 traffic stops. Those habits are hard to break, and so we 8 continuously stress to them to take them off. We train our new 9 officers that way to take those off. So if we can get them off 10 the highway, we will do that. One of the things that we 11 obviously still have to look for is if they're impaired, we're 12 not going to let them drive off. We're going to have to deal 13 with them right there.

14 As far as the public itself, if they take the 15 next exit, we will, you know, understand what they're doing. If 16 they pull into the first parking lot and stop for us, we don't 17 have any problem with that at all, and we would encourage that. There's a lot of times where people will stop in a bad place, 18 and we'll get on our outside speaker and tell them, hey, pull 19 20 forward and take the next exit. The issues that we run into 21 sometimes, people will do that, and they'll miss the first 22 driveway, they'll miss the second driveway, they'll miss the 23 third driveway. Then we're like, hey, okay, somewhere we have 24 to pull over.

25

UNIDENTIFIED SPEAKER: Then they start speeding.

WWW.ARIZONACOURTREPORTERS.COM GRIFFIN AND ASSOCIATES - 602.264.2230

	50
1	CAPTAIN PROCHKO: And then they speed off. So
2	yeah. We do encourage people to do that. You know, whenever we
3	talk to people, you know, if they don't feel safe stopping on a
4	highway, turn on your turn signal, take the next exit, pull into
5	the first driveway and you'll have no issues with what you're
6	doing. We get that.
7	You know, for awhile we had some issues with
8	there were some people out there that were impersonating
9	officers, and we had, you know, females saying, hey, I'm scared
10	to stop. It's dark out. Lights, you know, I don't feel
11	comfortable here. I don't want to pull off the road.
12	Absolutely. You know, like I said, we don't have any problem
13	with that. Just make sure that you're not passing four or five
14	streets and still going.
15	CHAIRMAN ANDERSON: Captain Prochko, we thank you
16	very much for the presentation, and you know, hopefully there's
17	something that the department can do in terms of driver habits,
18	driver awareness, things like that that we can discuss, you
19	know, throughout the year. So again, thank you very much.
20	CAPTAIN PROCHKO: Thank you, sir.
21	CHAIRMAN ANDERSON: Next up, we've got Kristine
22	and Scott, overview of the five-year Transportation Facilities
23	Construction Program. Ms. Ward.
24	MS. WARD: Good morning.
25	CHAIRMAN ANDERSON: Money first, right?

2

3

4

24

25

37

MS. WARD: That's right. Actually, you took my very first line this morning. CHAIRMAN ANDERSON: I'm sorry about that. MS. WARD: No, no, no. Let's go straight to the budget. Everything when we start construction or the development of the tentative program, it all starts with money and how much is available that can support the program. So today, I'd like start with we're going to go over the financial foundation that actually supports the program, what are the revenue sources that are available and then one of the financing mechanisms that are available to accelerate projects. Then we'll move on to what we have in terms of operating cash, our current balances as well as the guidelines that we follow, our revenue forecasts for HURF, RARF and federal aid, and then move into the debt program, and ultimately the estimated funding available for the program. So, you know, the funding for the program is very complex, and it's very difficult to provide a comprehensive picture because there's so many -- many elements that flow into and support the program. Some of those things that flow in are things that the department oversees and has control over. Other times they're dollars that the local entities, local governments have decided to contribute into the program, maybe for something in their particular regions. So some funds available on an ongoing, and some of them are one time in nature.

> WWW.ARIZONACOURTREPORTERS.COM GRIFFIN AND ASSOCIATES - 602.264.2230

1 So often there's a mix-up between what we have in 2 terms of cash, actual dollars that we can expend, versus what we 3 have in terms of debt, which we have to pay back. So what these 4 green blocks represent are cash. These -- this is -- these are 5 actual sources that can be used to support the program. You'll 6 see at the very bottom, those are the ones I report to you on a 7 regular basis, HURF, State Highway Fund dollars, federal funds. 8 as well as regional area road funds.

9 On top of that, there are additional funds that go into the program that are dictated or developed with NPD and 10 11 the locals to potentially facilitate a facility in their region 12 that they want to contribute dollars to. So sometimes local funds like 12.62.6 moneys, these are dollars that flow from HURF 13 14 into the State Highway Fund and out to MAG and PAG. Sometimes 15 MAG or PAG will designate some of those funds to go into and support the state program. They also have -- locals also have 16 their own federal funds as well as their regional 17 18 transportation, the RTA funds. 19 Sometimes we get private dollars. I know that I 20 believe 347, I believe there's some discussion over the local government working with entities to try to perhaps bring dollars 21 22 into the mix. And then we've got grants. We've got, like. 23 TIGER grants. But these are intermittent, whereas those ones on 24 the bottom are ongoing funds that are available to support the 25 program.

> WWW.ARIZONACOURTREPORTERS.COM GRIFFIN AND ASSOCIATES - 602.264.2230

The last item is STAMP (phonetic), State
 Transportation Acceleration. It was a program where GF - sorry -- the state provided general funding to support
 transportation and accelerates the projects.

5 So after you add the cash that's at the base, 6 then you have the loans. You have the debt, and these are the 7 various financing mechanisms that are available to further 8 support -- to accelerate projects. And so you've got HURF 9 bonds, which I talk to you about pretty regularly, GANs, grant 10 anticipation notes, those are leveraging future federal funds, 11 and then RARF bonds, Regional Area Road Fund bonds that pay for 12 the regional system.

13 There are a whole host on top of that of little 14 items, (inaudible) public private partnerships where the private 15 partners will put in equity, HELP loans, the Highway Expansion 16 Loan Project. I -- sometimes I give you the numbers on that. 17 There's about \$78 million in that program. EFOs, (inaudible) 18 obligations.

19Each one of these are debt that can -- that20either the local can bring to the table or are available to the21department, but mainly we're not utilizing either, because it22just doesn't -- we can't support it financially. But I want you23to know that these are all of the elements that fold in.

 24
 Now, the ones that we are going to focus on today

 25
 are those -- because the MAG and PAG funding hasn't fully been

WWW.ARIZONACOURTREPORTERS.COM GRIFFIN AND ASSOCIATES - 602.264.2230

1 ironed out for the tentative, that fund sourcing, what we're 2 going to focus on today is the HURF, State Highway Fund, fed funds and regional area road funds, as well as our HURF bonds 3 4 and RARF bonds that are folding in to support the program. 5 As we have future presentations on the tentative. 6 I will provide you a full and comprehensive picture of every 7 fund source and every debt instrument that is supporting this 8 program, and you will know that in detail. 9 CHAIRMAN ANDERSON: Oh, boy 10 MS. WARD: The items that have the little magic 11 eight ball are the ones that we actually provide forecast, FMS, 12 Financial Management Services, does the forecasting for. We 13 handle those at ADOT. And then a last little attribute is those 14 ones with little crosses there, actually little directional 15 arrows, those are what sources are included in the RAAC 16 allocation, Resource and Allocation Advisory Committee, which is 17 the 50/37/13 breakdown. Is everybody familiar with... 18 All right. So let's start with cash. State 19 Operating Highway Fund, our operating cash balance. I wanted to 20 let you know, and I've spoken to you briefly about these before, 21 but the department seeks to establish a \$150 million operating 22 cash balance in the State Highway Fund, and we have been consciously moving towards that for the last few years. We need 23 24 to have this cash balance, and last summer was a perfect example 25 of it. We we need to have that cash balance in order to ensure

2

3

4

that we can tighten the payments out to our contractors, we have adequate funds to go do the -- max the federal funds we receive, timely pay the debts or just, you know, pesky little things like payroll and so forth.

5 And the reason we have to keep that buffer is we 6 actually have had recent incidents that where had we not had 7 that buffer, it would have been a problem. But I think it was 8 so -- it was just last -- in the last two months, we had three 9 consecutive weeks where our federal funding reimbursement was delayed, because it went from FHLBA, and it went around the 10 11 corner, and the treasury offset program snagged it and said. 12 hold on, don't give that to them yet. There's this little 13 \$2,000 payment that the state hasn't made from another agency. 14 So they delayed our reimbursement because of a --15 I probably shouldn't say pathetic on the public record -- a 16 dinky, little payment was due to another -- that was due from

17 another entity in the state, but our payment got held up. But 18 we still have to make the payments to the contractors.

19 The other things, they -- we had a problem with 20 -- they shorted one of our GAN debt service, when our GAN debt 21 service was due. Our federal reimbursement was diminished.

22 So these type of incidences -- and oh, let me 23 point out this last one. Remember, the highway trust fund and 24 insolvency issue we dealt with last summer when we were facing 25 their cash management measures which would have delayed

> WWW.ARIZONACOURTREPORTERS.COM GRIFFIN AND ASSOCIATES - 602.264.2230

reimbursements to the state, all of those types of factors are what dictate that we need to maintain a balance, an adequate operating cash balance in the highway -- in the State Highway Fund.

5 So what you see here is a -- an actual performance measure that we use in FFS. These are the balance 6 7 that we are going for. This chart reflects FY '15. Our target 8 is 87. -- by the end of FY '15 to have an \$87.8 million balance, 9 operating cash balance in the State Highway Fund. You can see 10 that we're very close to target. And in subsequent years, in FY '16, by the end of '16, we're aiming for 120 million, and then 11 12 from '17 through '20, we should achieve that 150 and we will 13 maintain there.

14 So revenue forecasts. In terms of HURF and RARF, 15 the federal aid, after we assess the cash position, we then go 16 into what we expect in those -- from those major revenue sources 17 I discussed with you. What you see, the blue bars represent the 18 actual revenues we received, and those brown bars represent the 19 forecasts that we have for '15 and going into the five-year 20 program. 21 The department went through its normal risk 22 analysis process. It's our forecasting process where we gather

23 economists together, and those panelists then give us their

24 estimates for major variables. Overall, the panel members were

25 not particularly optimistic. They were not happy. They were

WWW.ARIZONACOURTREPORTERS.COM GRIFFIN AND ASSOCIATES - 602.264.2230

the HURF forecast as well as the RARF forecast. That red line depicts the actual growth rates. We anticipate growth rates will be 2-and-a-half and 3-and-a-half percent over the life of the program in HURF revenues. CHAIRMAN ANDERSON: Kristine, one second.

43

Mr. Christy, are you still there? Hopefully he calls back in. Looks like we may have lost Mr. Christy. Sorry. MS. WARD: Yeah, he cuts out during the financial (inaudible).

concerned about employment growth, population growth and

personal income growth, and that -- those concerns impact both

1 2

3

4

5

6

7

8

9 10

11

12

13

(Speaking simultaneously.) MR. ROEHRICH: Hold on. I think he's --

Mr. Christy, are you back? 14 15 MR. CHRISTY: Yeah, I am. I'm sorry. The phone went dead. 16 MR. ROEHRICH: That's okay. When your phone went 17 dead, that was where Kristine said that she's cutting all the 18

19 funds to Pima County. 20 MS. WARD: That would be an inaccurate 21 representation by Mr. Roehrich.

22 MR. ROEHRICH: My mistake. I guess I wasn't 23 paying attention. MR. CHRISTY: Some things never change. 24 25

MS. WARD: What did he --

WWW.ARIZONACOURTREPORTERS.COM GRIFFIN AND ASSOCIATES - 602.264.2230

	44
1	CHAIRMAN ANDERSON: Some things never change.
2	MR. ROEHRICH: Some things neve change.
3	MS. WARD: That is just that's just
4	MR. ROEHRICH: No, about my
5	(Speaking simultaneously.)
6	CHAIRMAN ANDERSON: Order, order.
7	MS. WARD: Okay. In terms of what these
8	forecasts mean to the overall program and the impact, this is
9	the net change to the HURF revenue forecast between our last
10	forecast and the current forecast. So it's a difference of
11	about it increases the revenues flowing in estimates by about
12	\$74 million. Of that, about 30 million of that, 31 million of
13	that will flow into the State Highway Fund and be available for
14	the program of meeting those cash balance requirements.
15	In terms of RARF, the same picture. Again, as I
16	said, panelists were not real excited. And the general their
17	general feeling on this was that we are just not going to
18	achieve for some time the growth rates that we experienced pre
19	the Great Recession, and subsequently, we are just their
20	growth rates they projected are very, very low.
21	In terms of the impact to the program, RARF last
22	year, compared to this year's forecast, it's a reduction of \$29
23	million to flowing into the program, estimated to flow into
24	the program. In the scheme of the RTP program, \$29 million is
25	small potatoes, so but nonetheless, we are not seeing the

1	growth, we're not benefiting from the growth (inaudible).
2	Now, I think I showed you this wonderfully
3	discouraging slide at the last board meeting. This is the
4	projections for the highway trust fund. The insolvency issue
5	that was originally scheduled for August of 2014 has now been
6	moved to August of 2015. Unless Congress acts, we're going to
7	have difficulties, and in order to not impact payments of
8	contractors, this is one of the reasons we have to keep that
9	State Highway Fund balance adequate. So the assumptions that we
10	have made going into the development of the tentative program is
11	that federal aid will remain flat. Some might say (inaudible).
12	In terms of financing mechanisms that are built
13	into the tentative program, we are at this point only
14	forecasting or planning the use of HURF bonds and RARF bonds.
15	We have not yet employed the use of grant anticipation notes.
16	We will look at that on a case-by-case basis. We might swap
17	things out as we get closer to the necessity to issue debt.
18	But as it stands, we estimate issuing \$1.1
19	billion in debt over the '16 to '20 program. I don't know if
20	you'll recall, but this is a substantially higher number than I
21	have provided to you before, and the reason for that is because
22	of South Mountain. South Mountain is scheduled, under the
23	current hopes for acceleration there, we need to we will be
24	financing more this period.
25	The blue bar represents the RARF bond issues.

WWW.ARIZONACOURTREPORTERS.COM GRIFFIN AND ASSOCIATES - 602.264.2230 The tan represents the HURF issues, totaling about 300 million
there. And then that tan with texture kind of issue, that -those are HURF bonds that will be issued on behalf of the RTP
program. So the MAG program will take those dollars, pay the
debt service associated with that HURF bond issue. Those -that 200 million for the MAG RTP program, those will be paid for
with the MAG's (inaudible).

8 So what funding is available for the program itself? Just look at the big blue lines. They're kind of the 9 summation. The next State Highway Fund, 190 million will flow 10 11 into the '16 to '20 program. You'll note that there's operating 12 -- that operating cash requirements just up above the net State Highway blue line. That is where we anticipate achieving the 13 14 \$150 million balance, and it's from that point on that the 15 dollars are flowing into and supporting the program. Net 16 federal aid, the financing mechanisms, all combined for your total sources for the statewide program, not the MAG RTP, and 17 PAG, 2.9, almost \$3 billion in support of the program, available 18 19 (inaudible) . In terms of usage, what this reflects, when I 20 showed you those new revenue forecasts and so forth, plus the 21 22 additional changes, overall, there's an additional \$96 million 23 flowing into the program greater than originally estimated. What you see here are that we are modifying what was originally 24 25 passed '15 to '19 program, and adding \$25 million to '16, 25

> WWW.ARIZONACOURTREPORTERS.COM GRIFFIN AND ASSOCIATES - 602.264.2230

47

1 million to '17, '18 and '19, and then we have a new sixth year 2 number, funding available for the new sixth year -- for the new 3 fifth year, excuse me, of \$600 million dollars.

So then (inaudible) you got to be scared.
Let's keep in mind that the state has got -- has
a minor budgetary issue. So right now one of our major risks is
legislative action that will -- due to the state budget
shortfalls that will hit us, whether they might be fund sweeps
or something, but we just -- we don't know what they'll -- how
they'll be dealing with the issue.

11 The executive budget right now holds HURF, the 12 State Highway Fund, harmless. The legislative proposal is not 13 yet known, and the fund transfers and diversions right now, 14 there's about 20 million that the executive has built in to take 15 out of the HELP program, and 15 million out of the aviation 16 program in terms of funds used.

Other risks to the program, Congressional action. 17 We don't know what's going to happen with MAP-21 18 19 re-authorization as well as the highway trust fund insolvency 20 issue. We also have -- you know, and then there's the standard. 21 We have economic conditions. Keep in mind that 22 the recessionary cycle tends to run at about five to seven 23 years, a recession (inaudible) recession every five to seven years. Well, guess what? We're in that a year -- this program 24 25 is within that period. So if history held true, we would

> WWW.ARIZONACOURTREPORTERS.COM GRIFFIN AND ASSOCIATES - 602.264.2230

1	potentially be experiencing another recession in this program's
2	period.
3	And then we've got South Mountain. South
4	Mountain is the largest project that the State has ever
5	undertaken, and to the tune of \$1.7 to \$1.9 billion. And so how
6	that project rolls out and how what costs we actually
7	experience, it's a concern. (Inaudible.)
8	With that, I would gladly take any questions.
9	CHAIRMAN ANDERSON: Any questions on money for
10	Ms. Ward? I'm sure we will be hearing more as we go along
11	through the hearing process and
12	MS. WARD: (Inaudible.)
13	MR. LA RUE: So Kristine, I can't help to think
14	about the 150 million cash balance that we're trying to achieve,
15	which is prudent. And that's you know, looks like 30-some
16	million this year, and then 30-some million the next two fiscal
17	years to make sure we get there. How much of that 150, to keep
18	that prudence, is because of the what's going on in
19	Washington and the fear of this you know, they're only
20	they're only extending out a few months at a time, versus if
21	they came and really put out there on a long-term trajectory,
22	funded it satisfactorily, would we re-look at the cash balance
23	number and say, maybe 80 million is the correct number? I mean,
24	what sensitivity is on that number?
25	MS. WARD: The highway trust fund insolvency

1	
1	issue is largely is a large consideration in this. But the
2	issues some of the issues and incidences that we have
3	encountered have nothing to do with the insolvency. They have
4	system issues where (inaudible) but, I mean, the systems,
5	literally, we will there will be another entity within the
6	federal government that will snag our reimbursement before it
7	gets to us. That has nothing to do with insolvency.
8	There will be changes in the two systems as they
9	the federal system, FEMAS (phonetic), and the state system,
10	Advantage, and there take, for instance, the \$62 million
11	issue was because of security patches. Our two systems could
12	not talk to one another because some security patches had been
13	implemented. So some of these are just natural, just natural
14	preparation for instances like that that had nothing to do with
15	long-term authorizations.
16	CHAIRMAN ANDERSON: So what I'm hearing is then
17	that 150 is a standard that's pretty well set no matter what
18	happens on the
19	MS. WARD: Yeah.
20	CHAIRMAN ANDERSON: insolvency issue.
21	MS. WARD: We look at the 150 every year, and we
22	look at it in terms of, okay, what's my maximum exposure in
23	terms of contractor payments? We do not want to delay payments
24	to our contractors. We do not want to miss a payroll. So as
25	the program shrinks or grows, that 150 will change. If our

WWW.ARIZONACOURTREPORTERS.COM GRIFFIN AND ASSOCIATES - 602.264.2230

contractor -- if our program grows and the payments due to 1 2 contractors grow, then I'm likely going to be looking at that 150 to say, what's our risk to contractors? So it will increase 3 with that or shrink. 4 5 CHAIRMAN ANDERSON: Okay. 6 MS. WARD: Does that answer your question? 7 CHAIRMAN ANDERSON: Yeah, yeah. 8 MR. CHRISTY: Mr. Chairman. 9 CHAIRMAN ANDERSON: Mr. Christy. 10 MR. CHRISTY: We haven't really touched upon it, 11 though it has arisen in the past couple years, but what is the 12 contingency plan for road emergencies, like we saw with the washout up north -- northern Arizona and then the I-15 bridge 13 14 issues? What happens if there's a major issue with some roadway 15 or a bridge that either collapses or washes out or has some sort 16 of calamity? How do we adjust to that? Because if it's an emergency situation, we have to come up with funds right away to 17 18 deal with it. How do you deal with that in your budget, I 19 guess, or views? MS. WARD: There are a few different ways, 20 21 Mr. Christy. Some of those are -- one of those is the feds --22 FHWA gives us a mechanism to request emergency funds. The other is -- there are a couple. The other is the state highway 23 operating cash balance. That gives us a tool in our toolbox. 24 25 Next, we look at what ability do we have to issue debt and issue

> WWW.ARIZONACOURTREPORTERS.COM GRIFFIN AND ASSOCIATES - 602.264.2230

49

Page 48 of 202

tely max out our capacity	1	flexibility within the program. But if given the magnitude,
another tool in the	2	again, you don't know the magnitude, but given the magnitude, it
e maximize the amount of	3	could end up that we have to come in and reprioritize and shift
we keep a prudent back	4	some things around to deal with the emergency situation and move
handle emergency projects.	5	off some of these other things a little bit longer, and that's
question, sir?	6	exactly how the agency and the board addressed 89 in the long
does. I just recall, you	7	run.
ple of those incidents, and	8	MR. CHRISTY: Yeah. Okay. Thank you.
don't have any money to	9	CHAIRMAN ANDERSON: Further questions?
e up with money for an	10	MS. WARD: Thank you very much.
	11	CHAIRMAN ANDERSON: Thank you.
Any further questions?	12	Before we move on to Scott, is there a need for a
estions?	13	break, a short break?
mer just came up here and	14	Scott, how long do you think we'll take? An
e throw certain projects	15	hour? Hour-and-a-half? Couple hours?
rogram and other projects	16	MR. OMER: Let me just get the sundial out.
ituations. That actually	17	Well, my presentation's probably 30 minutes, and then all the
hat happened with 89.	18	interaction, so it's
ir, Mr. Christy, this is	19	CHAIRMAN ANDERSON: Okay.
	20	MR. OMER: (Inaudible.)
erybody that that came to	21	CHAIRMAN ANDERSON: Don't see any requests, so
staff level. Then the	22	we'll move forward.
ed how we're going to deal	23	MR. OMER: Okay. (Inaudible.) Thank you.
of times if it's of a	24	(Inaudible.)
e'll look for the	25	Mr. Chair, as Lynn gets me on the right page. As
	6	

WWW.ARIZONACOURTREPORTERS.COM GRIFFIN AND ASSOCIATES - 602.264.2230

WWW.ARIZONACOURTREPORTERS.COM GRIFFIN AND ASSOCIATES - 602.264.2230

1	it quickly. So if we max out, completely max out our capacity
2	to issue debt, we will not that is another tool in the
3	toolbox. Make sure that we keep we maximize the amount of
4	dollars flowing into the program, but we keep a prudent back
5	pocket amount of bonding capacity to handle emergency projects
6	Does that answer your question, sir?
7	MR. CHRISTY: Yeah, it does. I just recall, yo
8	know, the last couple of years, a couple of those incidents, a
9	there's a lot of scrambling, and you don't have any money to
10	begin with. How are you going to come up with money for an
11	emergency?
12	MS. WARD: Understood. Any further questions?
13	CHAIRMAN ANDERSON: Questions?
14	MS. WARD: Oh, Scott Omer just came up here and
15	whispered in my ear, do recall that we throw certain projects
16	we move certain projects out of the program and other projects
17	into the program to deal with those situations. That actually
18	is I apologize. That's actually what happened with 89.
19	MR. ROEHRICH: Mr. Chair, Mr. Christy, this is
20	Floyd.
21	I do want to remind everybody that that came to
22	the board. We worked out that at the staff level. Then the
23	analysis came to the board and assessed how we're going to dea
24	with this emerging situation. A lot of times if it's of a
25	smaller incident, as Kristine said, we'll look for the

1	usual, it's pretty hard to keep me in line and on the right	1
2	page.	2
3	But so thanks for letting us do this study	3
4	session. I thought it was very helpful last year to have this	4

53

13

with all those.

5 conversation, you know, with the board at one time. So we 6 thought we'd try the same process again.

7 So what we're going to talk about is really very 8 brief over -- well, before I do that, let me tell you what's in 9 your packet. So in your packets, you'll have -- the beginning of the packet is the presentation that we're going to do here 10 11 today. Behind -- oh, I'm teasing Bret now. Behind first blank 12 tab number one, you will see the entire draft tentative program. 13 It's just basically the Excel files that we printed out for you. 14 So all the projects themselves are there, including in the MAG and PAG regions, but I don't think their major projects are in 15 16 there, just like the preservation stuff that would be inside of 17 there. And the airport projects are there as well.

18 And then behind the last -- the second blank tab 19 is just some background information about some previous years, 20 some extra information, you know, you can look at at your 21 leisure.

I won't be going through the stuff behind those tabs unless you have specific questions about those. Okay? What I will talk about is our process, that's the P to P process. We'll go over the asset condition, so basically

> WWW.ARIZONACOURTREPORTERS.COM GRIFFIN AND ASSOCIATES - 602.264.2230

our performance of the system itself. We'll go through the tentative five-year program -- sorry, the draft of the five-year program, the development program, PAG and MAG's programs and the airport program. Okay?

5 So every year we do the same thing. We come to the State Transportation Board, in coordination with the board, 6 7 with the -- basically the three major divisions and areas inside 8 of ADOT that work on the program is ITD, which Dallas, you know, is a deputy director and state engineer, oversees Finance, which 9 10 our CFO, Kristine Ward, oversees, and then the Planning Division, which I oversee. In addition with our regional 11 12 partners, we develop our program in coordination, collaboration

We talked about how the state and federal tax 14 15 dollars are going to be obligated over the next five years and 16 then planned over the following five years. Last year was the 17 first time we went into a ten-year program. We ask the board to approve it every year. Our fiscal year starts on July 1st. 18 19 Minor things like our five-year program up front 20 has to be fiscally constrained, not to the federal definition of "fiscal constraint," which Kristine tells you before you adopt 21 the final program every year that this program is fiscally 22

and find program crery your ende ento program in ribearry

- 23 constrained, and she has to -- she does have to sign off to
- 24 that. And then our development program, the second five years
- 25 is financially constrained, which is realistically about the

1 same thing. It's just not quite as detailed, but we don't plan 2 more than we reasonably expect to have money for in that second 3 ten years -- second five years. Sorry.

4 MAP-21 brought up the requirements as it passed 5 in 2012 that we have to live up to. And really, that second 6 part of this is about the National Highway Performance Program. 7 The notice of proposed rule makings are out now, and the overall 8 transportation system performance in these specific areas, like 9 safety and infrastructure condition, congestion (inaudible) all 10 either out are in the process of coming out.

Why that's important to us as when we start talking about overall transportation system condition and how the system performs, this is what we're referring back to to make sure that we're not only meeting state targets, but also the federal requirements for system performance as that's released.

17 Then lastly, when we developed our P to P
18 process, it was specifically (inaudible) performance-based
19 system, which they called out for. So we're well ahead of the
20 game when it comes to that.

So our process, the P to P process that we follow really incorporates our vision and long-range plan, along with the implementation of a performance-based process. That's how this works. It goes and starts out when we originally started our vision with bqAZ in the 2007 time frame when it first began,

> WWW.ARIZONACOURTREPORTERS.COM GRIFFIN AND ASSOCIATES - 602.264.2230

it talked about what should the entire transportation system in 1 Arizona look like? We refined that down when we developed our 2 3 long-range transportation plan to just along the state highway 4 system, and we broke that out into the categories: Modernization, expansion, preservation, and non-highway modes at 5 6 that time, and that's still today. When we talk to you about what our program looks like, it's in those categories of 7 8 modernization, expansion and preservation. Now as we move into the individual five-year 9 program and to the development program, we move along further to 10 the performance scoring. That's when we prioritize and look at 11 12 exactly where we have the transportation needs. So that's the process we follow. When we bring you projects, we've brought it 13 through this whole process. 14 Our goal when we developed P to P -- I actually 15 -- I was telling the team last week -- we meet weekly, and you 16 know, we come up with this program -- is the original goal was 17 to make sure that we could be transparent and defensible 18 19 (inaudible) and reproducible. You know, knock on wood, unless 20 something very unforeseen happens, this was one of the easier programs for us to put together as staff, because I think we 21 have a very good process in place now. And the coordination 2.2 23 that we do, not only with the board, but our regional partners is really probably the best that I've seen in our staff working 24 relationships between NPD and ITD, and even finance is pretty 25

1 good, so... If they gave us more money, it would be much
2 better, so...

MS. WARD: Yeah.

3

MR. OMER: I don't have control over that. 4 5 But here's graphically what it's all about for 6 us. It's about system performance being the foundation of what 7 we do. It's how we develop our delivery program, keys into system performance and feeds off of that. Our development 8 program feeds into our delivery program. So we're not starting 9 over every fifth year with a brand-new process. It actually 10 comes in that way. And it originally starts with our long-range 11 12 planning process. So this is kind of, in a nutshell, the entire 13 process.

So we want to look -- the first thing we'll look 14 at what our asset conditions look like, see kind of what system 15 performance looks like, at least as far as the asset conditions 16 themselves. We updated the numbers and we have about a \$19.7 17 18 billion system today is the numbers that we come up with. 19 That's how it's valued. And remember a couple years ago we 20 talked about if we were to replace the system, you know, for every dollar that you spend in preservation, it's probably going 21 22 to cost you anywhere from, you know, that \$7 to \$14 range to replace it. So if you're replacing a \$20 billion system, it's 23 likely to cost you \$200 dollars to replace the whole system. 24 25 So, of course, we never expect that to happen, but that's

> WWW.ARIZONACOURTREPORTERS.COM GRIFFIN AND ASSOCIATES - 602.264.2230

1 probably what the value would be. And it goes to show that you 2 have to keep your system well maintained and preserved and take 3 care of it (inaudible) replacement cost down the road is 4 something that it's unfathomable for the department to have to 5 do. 6 We know that preservation saves us money. You 7 pay more now -- or you pay now or you pay much more later on for

8 that entire process of system replacement. Public feedback, it 9 also tells us that maintaining our current transportation system is -- in a state of good repair is very important. And this 10 study actually came out of an Arizona study. Plus it's -- you 11 12 know, it's -- as stewards of the state transportation system, 13 not only as the department, but as the board as well, that's all of our responsibilities. MAP-21 specifically addresses these 14 15 areas, and I think we're doing a pretty good job of making sure 16 we're preserving the system ourselves.

High level look at bridge conditions across the 17 state. I will point out there is a little bit of a Freudian 18 19 error here. 20 CHAIRMAN ANDERSON: Okay. I hope so, or I'm not 21 driving anywhere. 22 MR. OMER: That should say "fair." Okay? (Inaudible) said "fail," (inaudible). It should say "fair." 23 CHAIRMAN ANDERSON: I'm going to guit driving in 24

the state.

25

	59	
1	MR. OMER: I know. I saw it and I almost	
2	that's why I almost fell out of my chair back there. When I ran	
3	across this, I go, oh my Lord, so	
4	About 95 percent of our bridges are in fair to	
5	good condition, and so which means we've been doing the right	
6	thing. Yes, we do have some that are in poor condition, but in	
7	general, they're fair to good condition. And I will tell you,	
8	we will correct this before the next meeting.	
9	UNIDENTIFIED SPEAKER: I would like to correct it	
10	before we post it on the	
11	CHAIRMAN ANDERSON: Yeah.	
12	MR. LA RUE: Exactly.	
13	UNIDENTIFIED SPEAKER: board's web site.	
14	MR. OMER: It will be. Thank you.	
15	UNIDENTIFIED SPEAKER: (Inaudible) say there was	
16	a lot of green in Maricopa County, so	
17	MR. OMER: So here's a couple of examples of what	
18	we do with our bridge preservation funding and making sure that	
19	our bridges are in a state of repair. This is (inaudible) Wash	
20	on SR-186 near Willcox. As you can see on the the poor	
21	conditions on the left, this was a two (inaudible) box culvert	
22	which had severe scour, and you can see it was not in the best	
23	condition after the bridge was redone. The after condition on	
24	the right is in much better condition. Our bridge group is very	
25	proud, because the design of this bridge and the development was	

WWW.ARIZONACOURTREPORTERS.COM GRIFFIN AND ASSOCIATES - 602.264.2230

all done in house using ADOT forces. 1 2 The SR-77 Dripping Springs Wash Bridge, again, 3 this is what it looked like before. You can see the pavement 4 condition on the top of the bridge, and the old bridge rail 5 versus the new -- newer bridge after it was rehabbed on the 6 other side. 7 The SR-87 Limestone Wash Bridge, the before condition versus the after. We were talking about this 8 9 yesterday, and one of Kristine's people that work for her, 10 Patrick Stone, found this bridge, and believe it or not, the old 11 bridge was on the ugliest bridges web site. So he looked up 12 SR-87 Limestone Wash Bridge, and that's the site that he came 13 upon. So we thought it, you know, rustic. They called it ugly, 14 SO... 15 The I-15 implementation plan, so what this is, you know, we've been talking to the board now since, well, 2010 16 17 when I came back about I-15. I-15, while we have made the 18 decision -- the board made a decision awhile ago about not going 19 in and completely replacing everything at one time and spending 20 a huge amount of money, we do feel as a department, and the 21 board has invested also, in making sure that we're keeping the 22 I-15 corridor in acceptable conditions. So we actually did go out and do an I-15 study that looked at current existing 23 24 conditions, the corridor as well as what we need to do to that 25 corridor to keep it to acceptable levels.

> WWW.ARIZONACOURTREPORTERS.COM GRIFFIN AND ASSOCIATES - 602.264.2230

1	As part of that, we looked at, you know,	
2	increasing the amount of investment in I-15, and really by	
3	increasing 20 percent over the maintenance costs, so a little	
4	bit more of the entire maintenance cost, we can get an	
5	additional 60 years of added life to the bridges along the	
6	corridor. So we thought it was pretty important,	
7	So as we move through the presentation, you'll	
8	see spots where we we're not, you know, hiding. We actually	
9	show I-15, bridge number whatever it is, with the cost in there.	
10	Generally, it will show up as in the modernization category.	
11	Maybe some are in preservation, but it's we're culling it	
12	out. This is the year that we recommend making these	
13	improvements to make sure that we can get to that point of	
14	keeping that corridor in acceptable conditions for us.	
15	While we've done a really good job on bridges,	
16	we've done a good job on pavement in certain aspects of it. Our	
17	interstate conditions, you can see, are about 90 percent in the	
18	good, and that's the goal that ADOT established years ago, was	
19	to keep the interstates at 90 percent of the interstate	
20	condition should be classified as good, the way that we classify	
21	in ADOT (inaudible) doing that. That comes at a cost. It does	
22	come at a cost of keeping the non-interstate condition in the	
23	same level. So we have made a choice. So the non-interstates	
24	are not as in good of a condition. Our pleas to you every year	
25	about increasing the amount of funding and preservation, what	

61

WWW.ARIZONACOURTREPORTERS.COM GRIFFIN AND ASSOCIATES - 602.264.2230

that will allow us to do is increase the amount of funding in 1 2 the non-interstate system. I guess the other part where this really comes 3 into play is MAP-21 is -- came up with a not -- the national 4 highway system and expanded the national highway system. And a 5 6 lot of the facilities now that are non-interstates are on the 7 national highway system, and there will be some specific 8 performance criteria and condition criteria that as a department we'll have to meet. So as those rules come out and we know what 9 those -- what the goals are that the federal highway 10 11 administration puts out, we set our targets, we'll have to come 12 back and talk about exactly how much should be invested in 13 preservation of the national highway system. So especially the stuff that's the non-interstate part. 14 So as we've done, we've attempted to increase the 15 amount of funding for preservation in every year. We feel that 16 the right number is about \$260 million a year in preservation. 17 18 Preservation includes not only pavement, but also bridge 19 preservation, preservation of some of our other ancillary 20 assets. But when we look at that, that's where we feel we 21 should be, and we think if we can invest that much money in 22 preservation of the system, we'll be okay. We're never going to be great just because as our system continues to age. So we 23 feel that's where we need to be at. If we were to ask -- when 24 we complete our asset management plan this year, I'm sure we'll 25

> WWW.ARIZONACOURTREPORTERS.COM GRIFFIN AND ASSOCIATES - 602.264.2230

Page 53 of 202

1 come up with some further recommendations, but for now, this is 2 where we're at. We'll also is part of developing a long-range 3 plan, which will start this year, too, and it incorporates the 4 asset management plan into it. We might have to come back and 5 re-address our goals for how much we expand in each one of those 6 categories.

7 Having said that, and when we passed our last long-range plan, you could see -- you've seen this quite a bit, 8 that we broke up our categories in expansion, modernization and 9 preservation of the system. We had set aside some for 10 11 non-highway -- for the non-highway modes. We do have the 12 statutory requirements of (inaudible) invest our highway funds in the highway itself. So we really don't invest in the 13 non-highway mode. We've basically invested everything we can in 14 15 preservation, modernization and expansion of the system. 16 So from 2016 to '20, the tentative program years in place, if you look at greater Arizona MAG and PAG, the amount 17 18 of funding to expansion is about 59 percent, 29 percent in

19 preservation and 12 percent in modernization. As I move

20 forward, you'll see how that kind of plays out.
21 The greater Arizona piece of it, of course, is
22 primarily preservation. 68 percent of all the funding in

22 primarily preservation. 68 percent of all the funding in
23 greater Arizona is culled out for preservation of the system.
24 Again, that's something that we feel very strongly we need to

25 continue doing, with 24 percent in modernization.

WWW.ARIZONACOURTREPORTERS.COM GRIFFIN AND ASSOCIATES - 602.264.2230

[
1	Modernization, oftentimes what we'll see, those are safety
2	projects, and we'll show you some examples of those in a few
3	minutes. And then lastly would be expansion of the system.
4	So this is our tentative program and we've showed
5	you this, this specific type of slide in the past. If you would
6	start from the bottom by color, the orange color is the amount
7	of funding in that runs our planning for the entire
8	department and also funds all the regional planning across the
9	state. The project development is in purple. The amount of
10	funding in preservation is identified in the green. The amount
11	of funding in modernization is identified in the reddish brick
12	color, whatever that is. And then lastly, the amount of funding
13	in expansion is in blue.
14	So in each one of the years, we've identified
15	what the major projects are, and you can see in FY '16, we still
16	have the SR-260 Thousand Trails project in, and the current cost
17	estimates are \$62 million for that specific project.
18	The SR-347 overpass is five-and-a-half million
19	dollars of right-of-way identified in FY '16.
20	The SR-189 Nogales project at Mariposa I'm
21	sorry, the 189 project itself (inaudible) is about \$2 million
22	dollars in environmental in FY '16.
23	FY '17 includes the SR-89 Deep Well Ranch Road
24	project and the SR-347 additional funding for right-of-way that
25	year as well.

4 this is a new one that you haven't seen before. It's called 5 Cane Springs, and the value of that project is \$5 million for 6 the design of the project, which you'll see later on into the 7 development program itself. And then lastly, in FY '20 is the SR-347 8 construction project. Total cost of that -- of the construction 9 of the project is \$36.2 million, and that's broken down with 10 \$28.2 million from the greater Arizona share and \$8 million in 11 12 local funds. I had talked to the city itself and the mayor and the staff. I said we would show this as (inaudible) funding. 13 And so they were aware this is how it would play out, but the 14 15 total cost of that is \$36.2 million. So that's the major projects that we recommend 16 for the tentative program itself. We can -- I can pause here, 17 or if you want me to keep on going, if there's a question. This 18 19 is just the greater Arizona piece. 20 Okay. Hearing nothing, I'd ask for a motion to 21 approve and we could adjourn. 22 So the preservation program, I will say when you 23 see up here, it says (inaudible), it was too late yesterday when we asked staff to throw in some bridge preservation (inaudible), 24 but there's plenty of bridge preservation projects in the 25 WWW.ARIZONACOURTREPORTERS.COM GRIFFIN AND ASSOCIATES - 602.264.2230

FY 2018 has the US-60 Show Low Little Mormon Lake

FY '19 has the US-93 Cane Springs project. So

1

2

3

project at \$6 million.

front-end part of the tentative program itself. But these are 1 2 some examples, not every preservation project by any means, but 3 these are some examples in each one of the fiscal years on the 4 facilities on our existing routes what some of these pavement 5 preservation projects would be 6 As you can see, you know, if you just went for a 7 vear, I-10 from US-60 to Milepost 42 in 2016 shows a project 8 that's \$20.3 million. If you went down to FY '17, US-93 will be 9 (inaudible) projects in here, so on and so forth. So these are 10 just examples of the preservation projects that are in our 11 program. 12 The way that we identify the specific projects 13 itself is two-fold. ADOT has a pavement management system, 14 which is the technical side of what's the pavement data look 15 like, and they'll say that these are the projects that they feel 16 have the most immediate need for preservation of the system. We run that through the P to P process then, which looks at, you 17 18 know, economic development and some of the specific policy goals 19 that we have. We balance those out, and we'll come up with the 20 individual projects, where we think they should land in between the fiscal vears. 21 22 Going on to the modernization program, you can 23 see an example of modernization is on 264, the (inaudible) to Fish Wash project, construct shoulder widening. Now, the reason 24 that this is a modernization project is -- it's a safety type of 25

project. It's one of the specific -- I don't want to lose the term, but it's one of the specific areas of focus in our strategic highway safety plan to stop run-off-the-road types of accidents and so vehicles have room to correct. So this is a modernization project, and it helps the overall safety of the system.

As well, on many of our rural highways, as you 7 have driven, you'll notice that we have very little shoulders in 8 many cases, and this is an area that we see that we need 9 improvements on. So some of -- these are some of the types of 10 individual projects. You may see construction of roundabouts 11 12 and rock fall mitigation and then things like installing variable message signs. These are the types of examples of 13 specific modernization problems that we include and the amounts 14 15 for the program itself.

And then we go on to the expansion projects. So 16 these are the expansion projects that we have identified in the 17 18 program. We just went through those a second ago, Thousand 19 Trails and the 347 project and 189 and the Junction 89 project, 20 but what this shows you is the specific year, the amount, and if it's -- the type of work. So it's either the construction of 21 the project, if it's right-of-way or environmental or the design 22 of the project. This is all how it shows up. And then you'll 23 see the US-93 to Cane Spring projects. This is in FY 19. 24 So in summary, what we do every year is go 25

> WWW.ARIZONACOURTREPORTERS.COM GRIFFIN AND ASSOCIATES - 602.264.2230

1	
1	through and update our overall project costs, and we do that so
2	that we have the most updated information when we're
3	developing our program. We don't want to leave a project either
4	under or overfunded during the process. So we pay specific
5	attention to the first year of the program, but we look at every
6	project in the program. So this the activities we've done, I
7	will say if you look down to the US-93 project, that should not
8	say Carrow Stephens (phonetic). It should say Cane Springs.
9	That was a design project in FY '19. The Carrow Stephens
10	project is already designed, and it's currently in the program.
11	Moving on to our development program, again, this
12	is an amount of funding that we (inaudible) we proposed into
13	(inaudible) these categories, preservation, modernization and
14	expansion. The projects that we talked about in the development
15	program, you can see an example in FY '21, the I-15 Bridge
16	Number 7 shows up as a preservation project. This is a
17	(inaudible) preservation project, and it's a \$26.7 million
18	project in FY '21. And then if you go to the very end on FY
19	'25, the I-15 climbing lanes, those are a modernization project,
20	and specifically based on safety that was recommended in the
21	investment study itself.
22	The major projects that we would recommend in the
23	development program, the 189 project last year was in FY '21.
24	It remains in FY '21 this year. We feel comfortable that that's
25	when the project will be ready to be delivered, and that's a \$64

	69			
1	million project.		1	dollars to go arou
2	The I-10, SR-87 Picacho projects, \$85 million.		2	because it is more
3	That was in FY '22 last year. It's the same here, in this year.		3	looks like we've m
4	FY '23, we recommend the I-10 to (inaudible)		4	to 2023.
5	project. It was the same last fiscal year, and we'd recommend		5	MR.
6	in addition to that the US-93 Carrow Stephens projects, which		6	take this off of m
7	the current cost estimates are \$31 million in FY '23.		7	But I think we act
8	We follow that up with the US-93 Cane Spring		8	that the SR-260
9	project at \$45 million in FY '24.		9	(Sp
10	Then lastly, the SR-260 Lion Springs project is		10	MR.
11	\$45 million, and that will be in FY '25.		11	would be moved in.
12	So those are the major projects that staff would		12	when we moved it or
13	recommend moving forward with.		13	Now
14	Just share that's the greater Arizona piece.		14	where we have fund
15	Next I'll move into the PAG 10 program.		15	decision to move p
16	MS. BEAVER: I would like to on on the greater		16	The
17	Arizona.		17	at the I-10 corrido
18	CHAIRMAN ANDERSON: Ms. Beaver.		18	at, you know, the
19	MS. BEAVER: With regard to the US-93 Carrow		19	amount of freight a
20	Stephens, that was originally in the FY '14, '18, and then it		20	the two corridors,
21	was totally moved out, and then in the FY '15, '19, it was put		21	corridor is a much
22	in at the 2022. When it was originally in there, there must		22	to the department a
23	have been a reason for it to have that priority, and I realize		23	those projects ear
24	that I believe it was the US-60, Show Low, Little Mormon Lake		24	We d
25	was when it was kind of swapped. I guess there's only so many		25	project back in, in

WWW.ARIZONACOURTREPORTERS.COM GRIFFIN AND ASSOCIATES - 602.264.2230 nd. I was just wondering with that piece, rural, why the significance? And now it oved it as prospective back to 2023 -- or out OMER: Yes, ma'am. So -- and I'm going to y remembrance, so it might be a little skewed. ually moved the Carrow Stephens project out so eaking simultaneously.) OMER: -- the I-17, Thousand Trails project That was a \$62 million project, and that's ut. It was to make room for that project. , whether it's in FY '22 or FY '23, that's ling available for it. The board would make a rojects around. department's view on this is that if you look or versus the US-93 corridor, if you just look traffic volumes, you know, accidents and the and economic development that are on between it really isn't that close. The I-10 higher priority, not only to the board, but and the state. So that's why we would have lier on. did feel very strongly about bringing that nto the program. We thought we had capacity

> WWW.ARIZONACOURTREPORTERS.COM GRIFFIN AND ASSOCIATES - 602.264.2230

in FY '23. That's why it wound up in that fiscal year. I would
say, again, this is staff's recommendation. I'm glad we're
having the conversation today, you know, with the board, but we
would if we were strictly speaking, you know, the I-10
corridor is much more a higher priority to the department, to
the state, and there was a board priority on it as well in past
years.
MS. BEAVER: I just find it interesting. Now
it's at '31 and it was, I believe, '21
MR. OMER: '22.
MS. BEAVER: '22.
MR. OMER: Yes, ma'am. I can address that.
So remember what I did say is we update the
project costs every year. The US-93 Carrow Stevens project is
I'm looking (inaudible) still here. I think it's just about
fully designed or it's very close to being fully designed. So
we have a very good handle on the overall cost of the project
itself. Some projects, as they're earlier in the development
phase of the project, you know, we will have an instance where
we're constantly adjusting the cost, you know, during the
development process. But this project is pretty close to being
fully designed, and we're very comfortable with the overall
construction cost estimate, and that cost estimate, $\texttt{I'm}$
assuming, would also include all the development costs, so the
right-of-way and any of the other environmental clearance fees
WWW.ARIZONACOURTREPORTERS.COM GRIFFIN AND ASSOCIATES - 602.264.2230

that would be included. I don't know that specifically, but that's my understanding. So we did update the cost. That's the number we come up with. MS. BEAVER: Thank you. CHAIRMAN ANDERSON: Thank you. Further questions of Scott? MR. LA RUE: This is Joe La Rue. So I don't know if it's a question more than maybe how you can help us next time with some of the information. You know, as you know, we're really trying to push the cross border agenda, and so the way this booklet is structured, I can pick out pieces that says, okay, I see how we're promoting that agenda. It might be nice if you could in some -- some organized format really show how these -- whether it's a preservation, expansion, modernization project, whether it's in this proposed five year or in the developmental five-year after that, how are we -- how are we moving that agenda forward with these different projects? And I think what you just mentioned was what I'm trying to key on is, you know, the US-93, if that's all you're thinking about, you say, well, that's important for, you know, creating a corridor and making sure it's a safe corridor. But at the same time, before they get there, they're coming up I-10, and I-10 needs improvements. So we're really looking to you to say, you know, here is the series of improvements that you

> WWW.ARIZONACOURTREPORTERS.COM GRIFFIN AND ASSOCIATES - 602.264.2230

recommend to move that agenda that we're all promoting around 1 the state to say how to grow trade in the state of Arizona. 2 3

4

MR. OMER: Mr. Chair, Mr. La Rue, it's a great question. I appreciate the feedback.

5 So in our prioritization process, and I wish I 6 had I had it in front of me to tell you whatever one of those 7 specific priorities are, we do look at those -- the things that 8 you talked about, you know, the overall, you know, general transportation types of information that we need to make a 9 10 decision. So the amount of traffic that's on the facility, the amount of truck percentages and the total traffic truck volumes, 11 12 safety of the facility, so the number of accidents, fatalities and the likelihood of accidents and fatalities. 13

And then we also look at other things like 14 15 economic development potential, and that's specifically where 16 areas like the promotion of trade and moving projects across the 17 border, moving projects along our key commerce corridors, which you know our interstates and US-93 and I-19, for example, those 18 19 are all included.

20 So while those are not the reason we select a project, it does actually come into our prioritization process 21 to make sure that they're included. The exact reason, you know, 22 23 that separates US-93 and I-10 is -- really it's math. If you 2.4 look at the I-10 corridor, it probably carries, as an example, five times the amount of traffic along that section of the 25

> WWW.ARIZONACOURTREPORTERS.COM GRIFFIN AND ASSOCIATES - 602.264.2230

corridor, if not more, and the truck percentages would be triple 1 the amount. You know, then you start looking at safety and 2 those things in particular is the reason that I-10 would be a 3 Δ much higher rated priority versus US-93, and that will go along 5 any corridors you look at. So those are just some of the 6 criteria we would view. What we can do is give you a little bit more 7 detailed look and provide some of our backup information for the 8 9 -- for your information before, you know, the next meeting where you're adopting a draft program or the tentative program that 10 shows some high level look at what some of the specific criteria 11 12 and prioritization process was. So I look back to Mike Keis, he's in the audience, so we'll pull that together and ask for 13 14 it, and expect me to send that out to you guys. MR. LA RUE: Yeah, I would greatly appreciate it. 15 16 Thank you for that. And then as I think about our DPS conversation 17 this morning, how does DPS play into what we're, you know -- how 18 19 do they have a voice in -- or at least what they see on the 20 highway? I mean, they're -- they're a primary user. MR. OMER: Right. (Inaudible). I thought it was 21 a statement. 22 23 MR. LA RUE: No. MR. OMER: That was a question. 2.4 25 So Mr. Anderson, Mr. La Rue, we -- I guess I

> WWW.ARIZONACOURTREPORTERS.COM GRIFFIN AND ASSOCIATES - 602.264.2230

would say that we probably don't have a direct conversation with 1 2 the DPS, but we do have direct conversations with our operations 3 side of the house, which include our districts, which are in 4 constant contact with DPS. They're the people that, you know, 5 are often out doing traffic control for DPS. They see the exact 6 same accidents when the roads are closed. So they're very 7 familiar with the process, and many especially of our rural 8 districts, and even here in the Phoenix metro area and Tucson, the working relationships between the district offices are --9 10 you know, emergency response teams and DPS are very, very good. So there's always an open line of communication. 11

12 While we don't go to DPS and say, can you give us an example of the project you think we should include in the 13 14 program this year, I would say that they're still, you know, 15 involved in the process from the outside. They would look at 16 our list of projects as well and identify, yeah, these are 17 really the facilities that have the highest accident potential. 18 Again, this is just a very high cross-section look. It's not 19 all the individual projects. While there may be some individual 20 corridor with a much higher accident rate or something, as an example, they probably wouldn't have all the other criteria that 21 we look to to move it forward to the front. 22

 23
 CHAIRMAN ANDERSON: Scott, when we were in

 24
 Cottonwood several months ago, there's a lot of appreciation for

 25
 the Thousand Trails project moving forward, and you've always

WWW.ARIZONACOURTREPORTERS.COM GRIFFIN AND ASSOCIATES - 602.264.2230

talked about that corridor. and specifically the Lion Springs 1 2 being a major part of that 260 corridor for transit as well as 3 economic development. How do we keep that project, not in the 4 limelight, but in -- you know, kind of on the side burner, and 5 whatever needs it needs in terms of engineering, feasibility 6 studies, whatever it might need? How do we keep that from not 7 -- pushed out even further? 8 MR. OMER: Mr. Chair, the first step is keeping it in the development program, and that's our recommendation. 9 10 That really is our placeholder. That's -- you know, this is our 11 business plan about the upcoming projects that we're going to be

12 including. That specific project, I don't recall if we -- I
13 know, of course, we've done the preliminary engineering on the
14 project in the past, and we've had DCRs and some preliminary

15 environmental work. I'm not sure if we've ever started the

16 design on the project at all. Dallas says we haven't.

But if that project is programmed in FY '24 in
the development program, you can realistically look at four to
five years in front of that, we'd probably bring in -- start the
beginning of the final design of it. So it wouldn't show up in
this five-year program. It may show up in -- at the end of next
year's five-year program or the one after that.
How do we keep it there? Staff has it in the

24 front of our mind. It's moving forward in the process, and it's

25 | really transportation board as well. If their priorities don't

3	CHAIRMAN ANDERSON: Thank you. Other questions?	3	year of it will
4	MR. OMER: Mr. Chair, so we'll move on down to	4	will be construc
5	the PAG and MAG (inaudible). This is very brief compared to	5	project split in
6	what we do for greater Arizona. Really the things that we	6	know, part of th
7	talked about is we have a lot of collaboration with PAG	7	But this is c
8	first. PAG, we sat down my staff and the district itself	8	projects.
9	sits down with PAG staff and goes through the tentative program	9	Ŧ
10	and really what PAG regional council feels is appropriate for	10	and '20 is the I
11	inclusion into the program. We do that on an annual basis with	11	the I-10 (inaudi
12	PAG and MAG both.	12	a total of \$14 m
13	PAG regional council approved these specific	13	projects that ha
14	projects and this specific, I guess, tentative program, and	14	district agrees
15	there (inaudible) approved by regional council on January 22nd.	15	recommendation a
16	So it's already been through the regional council.	16	P
17	Mr. Christy, I do apologize. I wasn't aware that	17	to Mr. Christy s
18	you didn't get the program up front. So we'll make sure that we	18	W
19	e-mail it to you after its over. But you were I'm sure you	19	Μ
20	were at the regional council meeting in January, and really what	20	C
21	we're doing in FY '16 and '17, through FY '19, is incorporating	21	Μ
22	the projects that were in the previous programs. I don't know	22	all that informa
23	if there were any very large changes to what was in the program	23	this point, PAG
24	last year, but what was improved in '16 and '17 was the I-10,	24	resolution regar
25	Ina Road project, and then the I-10 Houghton Road project in FY	25	make a note that

WWW, ARIZONACOURTREPORTERS, COM GRIFFIN AND ASSOCIATES - 602.264.2230

change, this board -- prior boards (inaudible). We agree that

we should get some of these corridors completed, if possible.

CHAIRMAN ANDERSON: Thank you. Other questions?

1

2

3

'16 through '19. 1

2

So when they have two years like this, the first 3 year of it will be development of the project, and the last year uction of the project. Oftentimes you'll see the in half, and it will be phased construction. You the project will be one year and part the next. covers the design and the construction of those

FY '17 and '18 is the I-10 Ruthrauff TI, FY '18 I-10 Country Club Road TI. I-10, '19 and '20 is dible) Road TI of the design and right-of-way, for million. You go down the list. This is the have the region -- (inaudible) important, the s as well as the staff. So this would be our as we proceed forward. And like I said, I'll make sure that we get this so he has a chance to look at it. We also see --MR. CHRISTY: Mr. Chairman. CHAIRMAN ANDERSON: Mr. Christy. MR. CHRISTY: I appreciate the fact that I'll get mation. One thing I just want to interject at G regional council did send ADOT and the board a

arding the Sonora corridor, and I just want to

at I'll be looking for a resolution to be passed

WWW.ARIZONACOURTREPORTERS.COM GRIFFIN AND ASSOCIATES - 602.264.2230

by the board, hopefully by the February meeting. I think 1 2 everybody should have a copy of the resolution regarding that 3 project of the Sonoran corridor. So I just want to give the 4 staff a heads up that I will be looking to hopefully get that 5 agendized for February.

6 MR. OMER: Yes, sir. And then I want to point 7 out now if we look at the bottom of the screen, we talked about 8 preservation, modernization and expansion, and if you look in 9 the region, you know, about 95 percent of the projects in that 10 region are in expansion. Yes, we do go through and we have 11 preservation projects in there. Those generally show up on the 12 statewide side, greater Arizona.

13 The MAG program, we're not as far along in 14 coordination with MAG. What -- I guess I shouldn't put it that 15 way. We're very far along in the coordination with MAG. The 16 approval process is not as far along. So I believe what (inaudible) told me is next week will be the first committee 17 18 meeting, TRC that will go through these recommendations. MAG 19 regional council would go to (inaudible) on February 26th, which 20 is after our meeting; however, that's not uncommon that we've done that in the past, that we would bring projects into the 21 22 tentative program before they have final approval through the 23 regional council. 24

So we have continuous communication with MAG,

25 both at -- through the planning division and through the Phoenix

> WWW.ARIZONACOURTREPORTERS.COM GRIFFIN AND ASSOCIATES - 602.264.2230

district office, but also Ms. Ward has a conversation on a 1 2 regular basis with MAG about cash flow and those types of 3 issues. Those all come into coordination when you talk about 4 the projects and the program. So, you know, 97 percent of their 5 program is really about expansion of the system. The SR-202 6 loop, the South Mountain project is really the lion's share of 7 that program, with a total of \$1.14 billion. 8 The other projects, the US-60 Thompson Road TI, 9 the 303 I-10 interchange is -- the next phase of that project 10 will go south of I-10. The -- in FY '16 through '20, the I-10, 11 32nd Street, the SR-202 loop, and then last in FY '20, the US-60 12 Crimson Road to (inaudible) TI. The projects that would be in 13 the MAG regional program. 14 MR. LA RUE: You know, Scott, and I noticed that you mentioned Thompson Ranch TI, but I think there's also a Bell 15 16 and Grand overpass. And maybe that's in more detail, but that's 17 something that I know the area is interested in. 18 MR. OMER: Mr. Chair, Mr. La Rue, Mr. Hammit has 19 pointed out that's in this fiscal year. 20 MR. LA RUE: Oh, that's in this year? Okay. 21 Thank you, Wow. (Inaudible) mouth shut. 22 (Speaking simultaneously.) 23 MR. LA RUE: The chair said I better attend the 24 meetings.

WWW.ARIZONACOURTREPORTERS.COM

CHAIRMAN ANDERSON: Mr. Cuthbertson.

25

GRIFFIN AND ASSOCIATES - 602.264.2230

Page 62 of 202

2 I'm trying to understand these graphs, make sure I kind of 3 appreciate. You said something on the MAG region. So you see 4 such small preservation percentages in the MAG and the PAG 5 region. Are part of those preservation dollars what we see in 6 the graph of the state wide?

MR. CUTHBERTSON: I just had a question. I quess

1

7 MR. OMER: Mr. Cuthbertson, I'm pretty sure they 8 are. They show up in the statewide percentage. The other 9 reason why a lot of the MAG region, specifically, and some of 10 the PAG region -- you'll see, like, the preservation number is 11 much lower -- is the system is much newer, and we haven't gotten 12 to the point of really the critical necessity for preservation 13 to the magnitude that we do in greater Arizona. However, that 14 day is -- it's not sneaking up on us. It's getting here really 15 quickly that we -- we'll have to make those conscious efforts as 16 regions and as the State's preserving those systems, or it could 17 come back later on.

18 I know we've had the conversations with MAG and PAG as well about -- and they are aware, and they take that into 19 20 consideration about preservation is something that's vitally 21 important. Here in the valley, you know, we talk about 22 preservation projects, and again, I don't think it's gotten to 23 the critical mass point yet. Dallas and Floyd might disagree, 24 but it's really getting to that point. We have -- we're going 25 to have to take that into consideration.

> WWW.ARIZONACOURTREPORTERS.COM GRIFFIN AND ASSOCIATES - 602.264.2230

1	MR. OMER: Moving on to the airport program. So
2	the FY '16, '20 airport tentative program we recommend does take
3	into consideration the \$15 million sweep that from the State
4	Aviation Fund. Mr. Klein had this program put together
5	completely well in advance of this and then had to go back and
6	send it back out to re-look at it after the proposed sweeps of
7	\$15 million in the budget.

82

8 So those are included in this estimate or this 9 tentative program. These are the specific statutes that cover 10 the state aviation program and the board requirements for these 11 programs. The revenue that comes in in FY '14 was about 12 \$24-and-a-half million, with about 50 percent of that coming 13 from flight property taxes, or \$12 million. So this is 14 specifically where the revenue comes in to support the program 15 itself. And then the next largest, of course, is the aircraft 16 registration fees. 17 The expenditures that would go out in FY '14, the 18 example is 61 percent went out to the Airport Pavement 19 Management System. So basically preservation of the runways and preservation to the airports is how we expand the majority of 20 21 the funding. 22 The federal, state and local is really about when 23 we provide the match on -- for the federal grant. So you'll 24 see -- for example, if you think about PPAC items that you 25 approve on a regular basis, there will be an FAA portion, a

1 federal share of a loan. I'll use \$10 million as an example.
2 And then you'll see a state and local share. That's how we're
3 paying for the state and local share, out of this, and then the
4 other 14 percent is if there is no federal aviation percentage,
5 and I hope I got that right. And if I didn't, Mr. Klein will
6 correct me, so...

You'll see in the -- what we're presenting or proposing for FY '16, we're not presenting any funding for the Airport Development Loan Program. While that may look harsh, we really haven't been expanding very much in the loan department anyway. So we zeroed that out to help with the overall proposed sweeps in the program.

13 So what we would do next is, again, ask you again 14 today for comments on what we've done so far, what you want us 15 to incorporate and include. We would move forward with 16 finalizing a tentative program to the board and present that to 17 you in February in Clifton. If the board approves the tentative 18 program, at that point we would go out to our three rounds of 19 public meetings in Tucson, Phoenix and Chino Valley in March, 20 April and May, and then present the final program to the board 21 in June. And then that's it after the governor signs it.

22 So that's our process. That completes the 23 presentation part. So Mr. Chair, any questions, I'll be glad to 24 answer.

25

CHAIRMAN ANDERSON: Scott, are you still planning

WWW.ARIZONACOURTREPORTERS.COM GRIFFIN AND ASSOCIATES - 602.264.2230

1	a work session after the May 15th board meeting like we did last
2	year?
3	MR. ROEHRICH: Mr. Chair, that is correct. There
4	is a study session after the May board meeting that month, the
5	last week of May, and that will be to have the board's
6	discussion about the comments they've seen in the public
7	hearing, any adjustments you want to look at before we finalize
8	it for a June action.
9	MR. OMER: Mr. Chair, I will make sure that we
10	include that on this slide. You see this every month, so I'm
11	glad you brought it up. That was a very helpful meeting last
12	year.
13	CHAIRMAN ANDERSON: Yeah.
14	MR. OMER: As this one, the beginning and kind
15	of starting and ending the process with the study session was
16	very helpful for us.
17	MR. LA RUE: Mr. Chair, if I may?
18	CHAIRMAN ANDERSON: Mr. La Rue.
19	MR. LA RUE: You know, Scott, I lose track of
20	this every so often, and I think every time I mention it, you
21	remind me, but, you know, in Wickenburg, every time we go out to
22	Wickenburg in there, it seems like we hear from the town about
23	just north of Wickenburg on US-93, the road narrows, and then it
24	opens up and there's a gap, and then there's new development
25	there. Are we actively addressing what the issues are going to

1 be there when that new development comes online and when we fix 2 some of 93 to the north? It seems like there's going -- you 3 know, we keep hearing about there's an issue from Wickenburg, 4 so...

5 MR. OMER: Mr. La Rue, Dallas saw me squirming,
6 so he's going to come up and talk. He knows me. He knows that
7 I was going to struggle. I was going to make something up,
8 so...

9 MR. HAMMIT: Mr. Chairman, Mr. La Rue, on that 10 the district is working with that developer. In each of the 11 years you saw on the modernization, we have a minor projects 12 program, and these are small projects that the district competes 13 for. There's \$20 million total. We used to divide that up, and 14 they found a way to do it -- well, we found out we couldn't 15 build a road project with that small amount of money. So we put 16 it all in one pile, and each district competes for that. 17 The Prescott district, we're -- that project's

18 in -- has been competing working with that developer, leveraging 19 funds to expand. To do the ideal project, we would get a big 20 chunk of money and go from the interim bypass all the way down 21 on 89, but we're doing it in small chunks until we get that big 22 chunk.

MR. LA RUE: Okay. Thank you. MR. HAMMIT: So we are focusing on that. MR. LA RUE: Thank you.

23

24

25

WWW.ARIZONACOURTREPORTERS.COM GRIFFIN AND ASSOCIATES - 602.264.2230

1	MR. OMER: And that kind of jogged my memory,
2	Mr. Chair, Mr. La Rue. The District Minor Program is something
3	that's invaluable to the districts. I'm sure that all of you
4	have been approached by your district engineers in the past.
5	They've heard about the District Minor Program.
6	How we address that is if Lynn, can you find
7	the development program for me real quick?
8	UNIDENTIFIED SPEAKER: In here?
9	MR. OMER: Yeah.
10	So in the development program itself, we
11	actually, in the modernization category back up one in the
12	modernization category, you can see, for example, in FY '21
13	through '24, there's \$60 million. For this purpose, we include
14	that District Minor Program there. So there's about \$20 million
15	a year set aside in the modernization pot for the specific
16	District Minor Program. And as Dallas said, that's a
17	competitive process. Not that when we say "competitive," we
18	let all the districts put in their idea for what the best
19	projects should be, and then there's a selection panel from the
20	state engineer's office that includes, you know, planning as
21	well. We short list that, and then we bring (inaudible)
22	recommendations back to the board for approval and inclusion in
23	the program. So that's included in the modernization pot.
24	CHAIRMAN ANDERSON: Okay.
25	MR. CHRISTY: Mr. Chairman.

WWW.ARIZONACOURTREPORTERS.COM GRIFFIN AND ASSOCIATES - 602.264.2230

	88
1	MR. CHRISTY: Okay. I appreciate that
2	clarification. Thank you.
3	MR. OMER: Yes, sir. That's a good question.
4	CHAIRMAN ANDERSON: And Scott, that's one that
5	came up in PPAC, right?
6	MR. OMER: Yes, sir.
7	CHAIRMAN ANDERSON: EIS.
8	Further questions, comments from the board for
9	Mr. Omer?
10	Scott, are you pretty much
11	MR. OMER: Thank you, sir.
12	CHAIRMAN ANDERSON: That's it. Thank you.
13	MR. ROEHRICH: Mr. Chair
14	CHAIRMAN ANDERSON: Mr Floyd.
15	MR. ROEHRICH: Just as a follow-up, as Scott had
16	outlined on the next steps, I did want to remind any the
17	board members, as you go back and you start looking through the
18	detail, and if you've got questions, please give myself or Scott
19	a call on that. And individually, we'll try to, again, answer
20	any questions to help you get prepared, so at the February board
21	meeting when we do bring to this board the motion or the action
22	to approve the tentative start the process, we can finalize
23	any other comments or discussions you may have to make sure it's
24	clear in your mind exactly what this tentative is that's going
25	to the public, all the public hearings.

1	And then as we've already identified in late May,
2	we'll have another study session to address anything you've
3	heard from the public, as well as any other questions you may
4	have developed over time as you've continued to hear the
5	program. So again, we're going down to the start of the public
6	hearing process, but we will have a chance or this board,
7	this board will have a chance to make any final questions,
8	reviews or adjustments prior to approving that in June of this
9	year.
10	CHAIRMAN ANDERSON: Anything else from the board?
11	If not, I'll entertain a motion for adjournment.
12	MS. BEAVER: You know what
13	CHAIRMAN ANDERSON: Okay
14	MS. BEAVER: I only want to follow up on
15	Mr. Christy's, Chairman. He was wanting the item on the agenda
16	for
17	CHAIRMAN ANDERSON: The resolution.
18	UNIDENTIFIED SPEAKER: (Inaudible.)
19	CHAIRMAN ANDERSON: Yeah.
20	MR. ROEHRICH: Mr. Chair, Ms. Beaver, we don't
21	set the agenda in this meeting, but we have an agenda setting
22	meeting with the board chair, and I expect at that time we'll
23	address those issues.
24	(End of excerpt.)
25	

WWW.ARIZONACOURTREPORTERS.COM GRIFFIN AND ASSOCIATES - 602.264.2230

A motion to adjourn was made by Joe La Rue and seconded by Jack Sellers. In a voice vote, the motion carries.

Meeting adjourned at 9:03 a.m. MST

Kelly Anderson, Chairman State Transportation Board

Floyd P. Roehrich, Jr., Deputy Director for Policy Arizona Department of Transportation March 20, 2015

RES. NO. 2015-03-A-015 PROJECT: 019 PM PPM H8286 / TEA-019-A(214)T HIGHWAY: NOGALES - TUCSON HIGHWAY SECTION: Esperanza Boulevard, La Canada Drive to Abrego Drive ROUTE NO.: Interstate Route 19 ENG. DIST.: Tucson COUNTY: Pima

REPORT AND RECOMMENDATION

TO THE HONORABLE ARIZONA TRANSPORTATION BOARD:

The Intermodal Transportation Division has made a thorough investigation concerning the establishment of new right of way as a state route and state highway for the improvement of the Interstate Route 19 Traffic Interchange at Esperanza Boulevard within the above referenced project.

The existing alignment was previously established as a state route and state highway, designated U. S. Route 89 by Resolution of the Arizona State Highway Commission, dated September 09, 1927, entered on Page 26 of its Official Minutes, and depicted on its Official Map of State Routes and State Highways, incorporated by reference therein. This alignment was recommended for inclusion with the National System of Interstate Highways by the Resolution dated June 08, 1945, entered on Page 70 of the The Canada to Mexico Highway was realigned by Official Minutes. the Resolution dated April 05, 1946, shown on Page 286 of the Official Minutes; and the American Association of State Highway Officials was therein petitioned to designate a uniform number for this route from Sweet Grass, Montana to Nogales, Arizona. In the Resolution dated April 04, 1950, shown on Page 350 of the Official Minutes, additional right of way was established as a state highway for location, relocation, and alteration of the Tucson - Nogales Highway along a relocated centerline, under Federal Interstate Project 86. Thereafter, by Resolution 67-38, dated May 12, 1967, additional right of way was established as a controlled-access state highway, under Project I-19-1(43)38, for the improvement thereof, then as part of Interstate Route 19.

March 20, 2015

RES. NO. 2015-03-A-015 PROJECT: 019 PM PPM H8286 / TEA-019-A(214)T HIGHWAY: NOGALES - TUCSON HIGHWAY SECTION: Esperanza Boulevard, La Canada Drive to Abrego Drive ROUTE NO.: Interstate Route 19 ENG. DIST.: Tucson COUNTY: Pima

New right of way is now needed to facilitate the imminent construction phase of the Esperanza Boulevard, La Canada Drive to Abrego Drive Project for pedestrian and bicycle facility improvements necessary to enhance convenience and safety for the traveling public. Accordingly, it is necessary to establish and acquire the new right of way as a state route and state highway for this improvement project.

The new right of way to be established and acquired as a state route and state highway for necessary improvements is depicted in Appendix "A" and delineated on maps and plans on file in the office of the State Engineer, Intermodal Transportation Division, Phoenix, Arizona, entitled: "95% Design Plans, dated January 21, 2015, NOGALES - TUCSON HIGHWAY, Esperanza Boulevard, La Canada Drive to Abrego Drive, Project 019 PM PPM H8286 / TEA-019-A(214)T".

In the interest of public safety, necessity and convenience, I recommend that the new right of way depicted in Appendix "A" be established as a state route and state highway.

I recommend the acquisition of the new right of way, pursuant to Arizona Revised Statutes Sections 28-7092 and 28-7094, an estate in fee, or such other interest as required, to include advance, future and early acquisition, exchanges, donations or such other interest as is required, including material for construction, haul roads and various easements necessary for or incidental to the improvements as delineated on said maps and plans. March 20, 2015

RES. NO. 2015-03-A-015 PROJECT: 019 PM PPM H8286 / TEA-019-A(214)T HIGHWAY: NOGALES - TUCSON HIGHWAY SECTION: Esperanza Boulevard, La Canada Drive to Abrego Drive ROUTE NO.: Interstate Route 19 ENG. DIST.: Tucson COUNTY: Pima

I further recommend the immediate establishment of existing county, town and city roadways into the state highway system as a state route and state highway which are necessary for or incidental to the improvement as delineated on said maps and plans, to be effective upon signing of this recommendation. This resolution is considered the conveying document for such existing county, town and city roadways and no further conveyance is legally required.

Pursuant to Arizona Revised Statutes Section 28-7046, I recommend the adoption of a resolution making this recommendation effective.

Respectfully submitted,

JOHN S. HALIKOWSKI, Director Arizona Department of Transportation ARIZONA DEPARTMENT OF TRANSPORTATION 205 South 17th Avenue R/W Titles Section, MD 612E Phoenix, AZ 85007-3213

March 20, 2015

RES. NO. 2015-03-A-015 PROJECT: 019 PM PPM H8286 / TEA-019-A(214)T HIGHWAY: NOGALES - TUCSON HIGHWAY SECTION: Esperanza Boulevard, La Canada Drive to Abrego Drive ROUTE NO.: Interstate Route 19 ENG. DIST.: Tucson COUNTY: Pima

RESOLUTION OF ESTABLISHMENT

JOHN S. HALIKOWSKI, Director of the Arizona Department of Transportation, on March 20, 2015, presented and filed with this Transportation Board his written report under Arizona Revised Statutes Section 28-7046, recommending the establishment and acquisition of new right of way as a state route and state highway for the improvement of the Interstate Route 19 Traffic Interchange at Esperanza Boulevard, as set forth in the above referenced project.

New right of way is now needed to facilitate the imminent construction phase of the Esperanza Boulevard, La Canada Drive to Abrego Drive Project for pedestrian and bicycle facility improvements necessary to enhance convenience and safety for the traveling public. Accordingly, it is necessary to establish and acquire the new right of way as a state route and state highway for this improvement project.

The new right of way to be established as a state route and state highway and acquired for this improvement is depicted in Appendix "A" and delineated on maps and plans on file in the office of the State Engineer, Intermodal Transportation Division, Phoenix, Arizona, entitled: "95% Design Plans, dated January 21, 2015, NOGALES - TUCSON HIGHWAY, Esperanza Boulevard, La Canada Drive to Abrego Drive, Project 019 PM PPM H8286 / TEA-019-A(214)T".

RES. NO. 2015-03-A-015 PROJECT: 019 PM PPM H8286 / TEA-019-A(214)T HIGHWAY: NOGALES - TUCSON HIGHWAY SECTION: Esperanza Boulevard, La Canada Drive to Abrego Drive ROUTE NO.: Interstate Route 19 ENG. DIST.: Tucson COUNTY: Pima

WHEREAS establishment as a state route and state highway, and acquisition of the new right of way as an estate in fee, or such other interest as required, is necessary for this improvement, with authorization pursuant to Arizona Revised Statutes Sections 28-7092 and 28-7094, to include advance, future and early acquisition, exchanges and donations, including material for construction, haul roads and various easements in any property necessary for or incidental to the improvements as delineated on said maps and plans; and

WHEREAS because of these premises, this Board finds public safety, necessity and convenience require the recommended establishment and acquisition of the new right of way as a state route and state highway needed for this improvement; and

WHEREAS the existing county, town or city roadways as delineated on said maps and plans are hereby established as a state route and state highway by this resolution action and that no further conveying document is required; therefore, be it

RESOLVED that the recommendation of the Director is adopted and made part of this resolution; be it further

RESOLVED that the right of way depicted in Appendix "A" is hereby designated a state route and state highway, to include any existing county, town or city roadways necessary for or incidental to the improvements as delineated on said maps and plans; be it further

RES. NO. 2015-03-A-015 PROJECT: 019 PM PPM H8286 / TEA-019-A(214)T HIGHWAY: NOGALES - TUCSON HIGHWAY SECTION: Esperanza Boulevard, La Canada Drive to Abrego Drive ROUTE NO.: Interstate Route 19 ENG. DIST.: Tucson COUNTY: Pima

RESOLVED that the Director is hereby authorized to acquire by lawful means, pursuant to Arizona Revised Statutes Sections 28-7092 and 28-7094, an estate in fee, or such other interest as required, to include advance, future and early acquisition, exchanges and donations, including material for construction, haul roads and various easements in any property necessary for or incidental to the improvements as delineated on said maps and plans; be it further

RESOLVED that written notice be provided to the County Board of Supervisors in accordance with Arizona Revised Statute 28-7043, and to the affected governmental jurisdictions for whose local existing roadways are being immediately established as a state route and state highway herein; be it further

RESOLVED that the Director secure an appraisal of the property to be acquired and that necessary parties be compensated - with the exception of any existing county, town or city roadways being immediately established herein as a state route and state highway. Upon failure to acquire said lands by other lawful means, the Director is authorized to initiate condemnation proceedings.

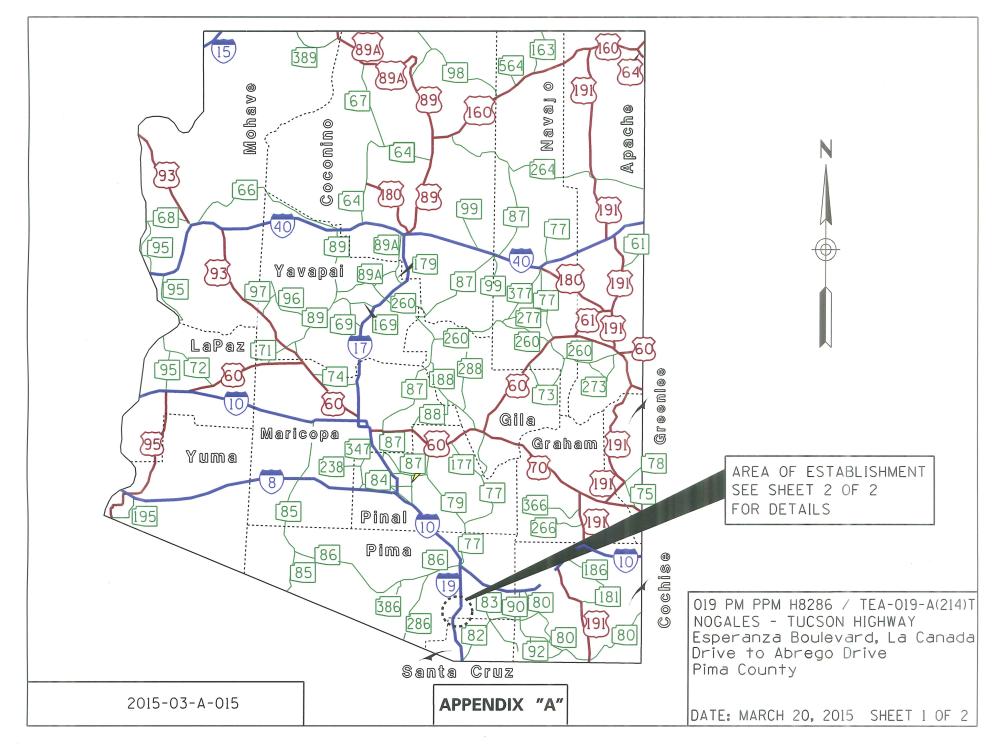
RES. NO. 2015-03-A-015 PROJECT: 019 PM PPM H8286 / TEA-019-A(214)T HIGHWAY: NOGALES - TUCSON HIGHWAY SECTION: Esperanza Boulevard, La Canada Drive to Abrego Drive ROUTE NO.: Interstate Route 19 ENG. DIST.: Tucson COUNTY: Pima

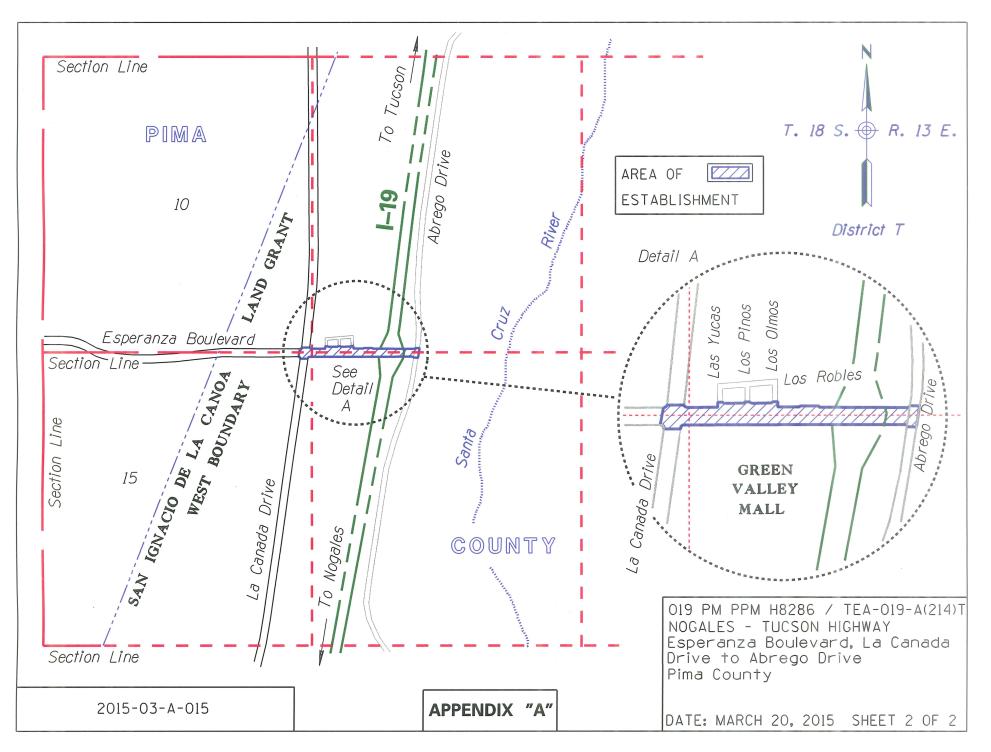
CERTIFICATION

I, JOHN S. HALIKOWSKI, Director of the Arizona Department of Transportation, do hereby certify that the foregoing is a true and correct copy from the minutes of the Arizona State Transportation Board, made in official session on March 20, 2015.

IN WITNESS WHEREOF I have hereunto set my hand and the official seal of the Transportation Board on March 20, 2015.

APPROVED 1 Assistant Attorney General Attorney for Department of Transportation Date 3/3/15 U





RES. NO. 2015-03-A-016 PROJECT: 010 CH 331 H8534 / 010-F(222)S HIGHWAY: BENSON - STEINS PASS HIGHWAY SECTION: Cochise T. I. WB ROUTE NO.: Interstate Route 10 ENG. DIST.: Safford COUNTY: Cochise

REPORT AND RECOMMENDATION

TO THE HONORABLE ARIZONA TRANSPORTATION BOARD:

The Intermodal Transportation Division has made a thorough investigation concerning the establishment and improvement of Interstate Route 10 within the above referenced project.

The existing alignment, previously a county road between Benson and the New Mexico State Line, was established as a state route by Resolution of the Arizona State Highway Commission, dated April 24, 1931, entered on Page 190 of its Official Minutes. Tt. was established as a state highway by the Resolution dated August 16, 1940, and shown on Page 22 of the Official Minutes, therein respecting the location and relocation of the Benson - Steins Pass Highway, designating it State Route 86. The Interstate Highway designation came with the Resolutions dated August 10, 1956, shown on Page 311; and dated September 13, 1956, shown on Page 343; and dated April 05, 1957, shown on Page 120; and dated October 26, 1957, shown on Page 432 of the Official Minutes. These Resolutions established as a state highway, additional right of way for the location, relocation, alteration and widening of the Benson - Steins Pass Highway under Federal Interstate Project F-002-5.

New right of way is now needed for reconfiguration of the Cochise Traffic Interchange for added capacity necessary to enhance convenience and safety for the traveling public. Accordingly, it is necessary to establish and acquire the new right of way as a state route and that access be controlled as necessary for this improvement project.

RES. NO. 2015-03-A-016 PROJECT: 010 CH 331 H8534 / 010-F(222)S HIGHWAY: BENSON - STEINS PASS HIGHWAY SECTION: Cochise T. I. WB ROUTE NO.: Interstate Route 10 ENG. DIST.: Safford COUNTY: Cochise

The new right of way to be established as a state route and acquired for this improvement, including access control as necessary, is depicted in Appendix "A" and delineated on maps and plans on file in the office of the State Engineer, Intermodal Transportation Division, Phoenix, Arizona, entitled: "60% Design Plans, dated August 22, 2014, BENSON - STEINS PASS HIGHWAY, Cochise T. I. WB, Project 010 CH 331 H8534 / 010-F(222)S".

In the interest of public safety, necessity and convenience, I recommend that the new right of way depicted in Appendix "A" be established and improved as a state route and that access be controlled, and that the new right of way shall be established as a state highway prior to construction.

I further recommend the acquisition of the new right of way pursuant to Arizona Revised Statutes Sections 28-7092 and 28-7094, an estate in fee, or such other interest as required, including advance, future and early acquisition, access control, exchanges donations, and material for construction, haul roads and various easements necessary for or incidental to the improvements as delineated on said maps and plans.

RES. NO. 2015-03-A-016 PROJECT: 010 CH 331 H8534 / 010-F(222)S HIGHWAY: BENSON - STEINS PASS HIGHWAY SECTION: Cochise T. I. WB ROUTE NO.: Interstate Route 10 ENG. DIST.: Safford COUNTY: Cochise

Pursuant to Arizona Revised Statutes Section 28-7046, I recommend the adoption of a resolution making this recommendation effective.

Respectfully submitted,

ARIZONA DEPARTMENT OF TRANSPORTATION 205 South 17th Avenue R/W Titles Section, MD 612E Phoenix, AZ 85007-3213

March 20, 2015

RES. NO. 2015-03-A-016 PROJECT: 010 CH 331 H8534 / 010-F(222)S HIGHWAY: BENSON - STEINS PASS HIGHWAY SECTION: Cochise T. I. WB ROUTE NO.: Interstate Route 10 ENG. DIST.: Safford COUNTY: Cochise

RESOLUTION OF ESTABLISHMENT

JOHN S. HALIKOWSKI, Director of the Arizona Department of Transportation, on March 20, 2015, presented and filed with this Transportation Board his written report under Arizona Revised Statutes Section 28-7046, recommending the establishment and acquisition of new right of way for the improvement of Interstate Route 10, as set forth in the above referenced project.

New right of way is now needed for reconfiguration of the Cochise Traffic Interchange for added capacity necessary to enhance convenience and safety for the traveling public. Accordingly, it is necessary to establish and acquire the new right of way as a state route and that access be controlled as necessary for this improvement project.

The new right of way to be established and acquired for this improvement, to include access control as necessary, is depicted in Appendix "A" and delineated on maps and plans on file in the office of the State Engineer, Intermodal Transportation Division, Phoenix, Arizona, entitled: "60% Design Plans, dated August 22, 2014, BENSON - STEINS PASS HIGHWAY, Cochise T. I. WB, Project 010 CH 331 H8534 / 010-F(222)S".

WHEREAS establishment as a state route, and acquisition of the new right of way as an estate in fee, or such other interest as required, is necessary for this improvement, with authorization pursuant to Arizona Revised Statutes Sections 28-7092 and 28-7094 to include advance, future and early acquisition, access control, exchanges, donations and material for construction, haul roads and various easements in any property necessary for or incidental to the improvements, as delineated on said maps and plans; and

RES. NO. 2015-03-A-016 PROJECT: 010 CH 331 H8534 / 010-F(222)S HIGHWAY: BENSON - STEINS PASS HIGHWAY SECTION: Cochise T. I. WB ROUTE NO.: Interstate Route 10 ENG. DIST.: Safford COUNTY: Cochise

WHEREAS because of these premises, this Board finds public safety, necessity and convenience require the recommended establishment and acquisition of the new right of way needed for this improvement and that access to the highway be controlled as delineated on the maps and plans; therefore, be it

RESOLVED that the recommendation of the Director is adopted and made part of this resolution; be it further

RESOLVED that the new right of way as depicted in Appendix "A" is hereby designated a controlled access state route, and that the new right of way shall be established as a state highway prior to construction, and that ingress and egress to and from the highway and to and from abutting, adjacent, or other lands be denied, controlled or regulated as indicated by the maps and plans. Where no access is shown, none will be allowed to exist; be it further

RESOLVED that the Director is hereby authorized to acquire by lawful means pursuant to Arizona Revised Statutes Sections 28-7092 and 28-7094, an estate in fee, or such other interest as required, to include advance, future and early acquisition, access control, exchanges, donations and material for construction, haul roads, and various easements in any property necessary for or incidental to the improvements as delineated on said maps and plans; be it further

RESOLVED that the Director secure an appraisal of the property to be acquired and that necessary parties be compensated. Upon failure to acquire said lands by other lawful means, the Director is authorized to initiate condemnation proceedings.

RES. NO. 2015-03-A-016 PROJECT: 010 CH 331 H8534 / 010-F(222)S HIGHWAY: BENSON - STEINS PASS HIGHWAY SECTION: Cochise T. I. WB ROUTE NO.: Interstate Route 10 ENG. DIST.: Safford COUNTY: Cochise

CERTIFICATION

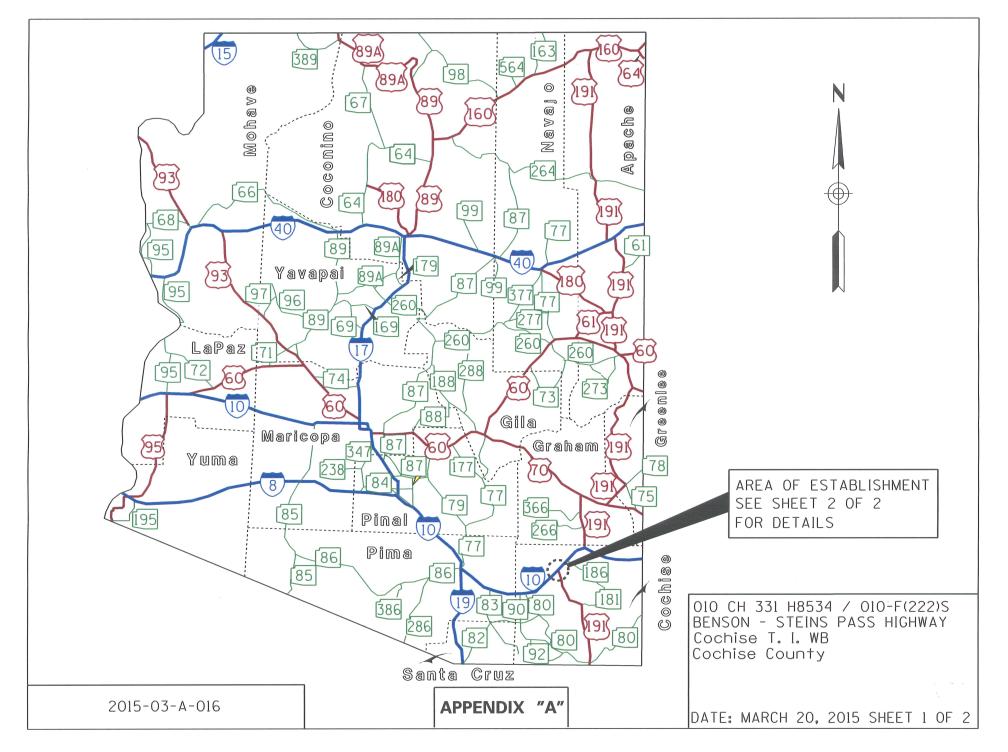
I, JOHN S. HALIKOWSKI, Director of the Arizona Department of Transportation, do hereby certify that the foregoing is a true and correct copy from the minutes of the Arizona State Transportation Board, made in official session on March 20, 2015.

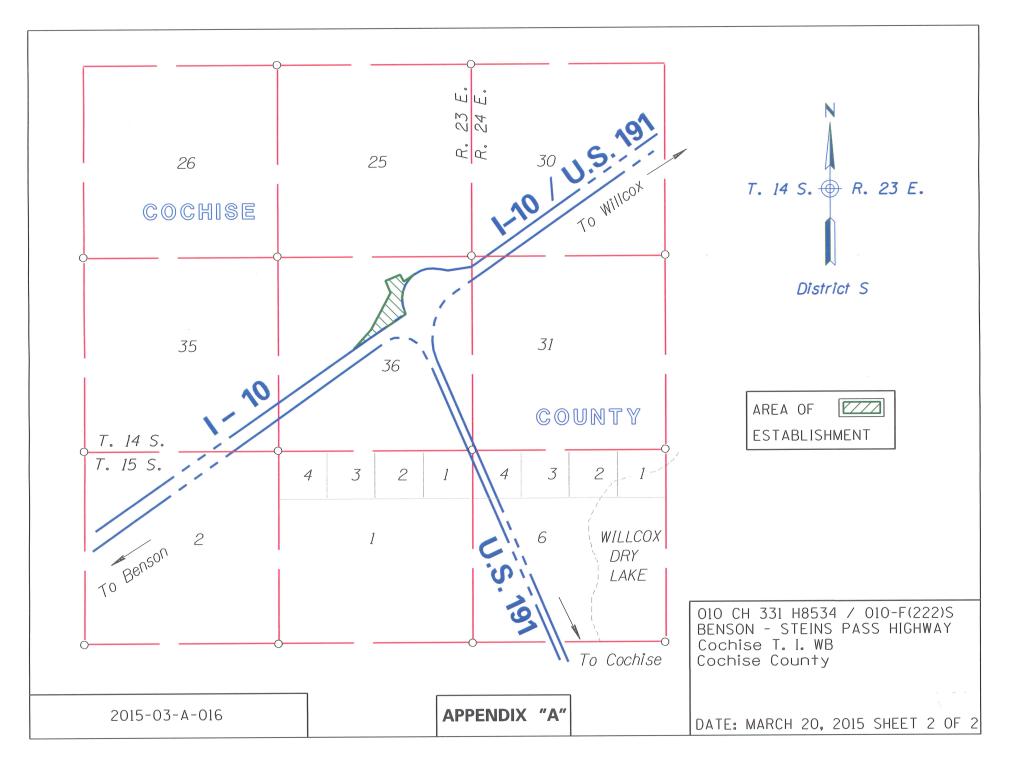
IN WITNESS WHEREOF I have hereunto set my hand and the official seal of the Transportation Board on March 20, 2015.

APPROVED

a Assistant Attorney General Attorney for Department of Transportation

Date 3/3/15





RES. NO. 2015-03-A-017 PROJECT: 999 SC 000 H8822 HIGHWAY: STATEWIDE FACILITY SITES SECTION: Nogales Maintenance Camp No. M. C. 2-11-B ENG. DIST.: Tucson COUNTY: Santa Cruz

REPORT AND RECOMMENDATION

TO THE HONORABLE ARIZONA TRANSPORTATION BOARD:

The Intermodal Transportation Division has made a thorough investigation concerning the establishment and acquisition of additional property for the existing Arizona Department of Transportation Nogales Maintenance Yard No. M. C. 2-11-B.

The establishment and acquisition of the property is necessary due to the need for expansion of the facility site to enhance convenience and safety of the traveling public.

Accordingly, I recommend the acquisition of land and improvements necessary for the operation and expansion of the existing Arizona Department of Transportation Nogales Maintenance Yard No. M. C. 2-11-B.

The area of the facility site is depicted in Appendix "A" and delineated on maps and plans on file in the office of the State Engineer, Intermodal Transportation Division, Phoenix, Arizona, entitled: "Nogales Maintenance Yard, Parcel 2-11-B".

In the interest of public safety, necessity and convenience, I recommend the establishment of the facility site, acquisition of land, and improvements necessary for the operation of the facility site.

RES. NO. 2015-03-A-017 PROJECT: 999 SC 000 H8822 HIGHWAY: STATEWIDE FACILITY SITES SECTION: Nogales Maintenance Camp No. M. C. 2-11-B ENG. DIST.: Tucson COUNTY: Santa Cruz

Pursuant to Arizona Revised Statutes Sections 28-304 and 28-7092, I recommend the adoption of a resolution making this recommendation effective.

Respectfully submitted,

ARIZONA DEPARTMENT OF TRANSPORTATION 205 South 17th Avenue R/W Titles Section, MD 612E Phoenix, AZ 85007-3213

March 20, 2015

RES. NO. 2015-03-A-017 PROJECT: 999 SC 000 H8822 HIGHWAY: STATEWIDE FACILITY SITES SECTION: Nogales Maintenance Camp No. M. C. 2-11-B ENG. DIST.: Tucson COUNTY: Santa Cruz

RESOLUTION OF ESTABLISHMENT

JOHN S. HALIKOWSKI, Director of the Arizona Department of Transportation, on March 20, 2015, presented and filed with this Transportation Board his written report under Arizona Revised Statutes Sections 28-304 and 28-7092, recommending the establishment and acquisition of additional property for the existing Arizona Department of Transportation Nogales Maintenance Yard No. M. C. 2-11-B.

The area of the expanded facility site is depicted in Appendix "A", and delineated on maps and plans on file in the office of the State Engineer, Intermodal Transportation Division, Phoenix, Arizona, entitled: "Nogales Maintenance Yard, Parcel 2-11-B".

WHEREAS the establishment and acquisition of this property is necessary due to the need for expansion of the existing Arizona Department of Transportation Nogales Maintenance Yard No. M. C. 2-11-B to enhance convenience and safety of the traveling public; and

WHEREAS because of these premises, this Board finds public safety, necessity and convenience require the establishment and acquisition of land for the facility site; and

WHEREAS improvements will be necessary for the operation of the facility site; therefore, be it

RESOLVED that the recommendation of the Director is adopted and made a part of this resolution; be it further

RES. NO. 2015-03-A-017 PROJECT: 999 SC 000 H8822 HIGHWAY: STATEWIDE FACILITY SITES SECTION: Nogales Maintenance Camp No. M. C. 2-11-B ENG. DIST.: Tucson COUNTY: Santa Cruz

RESOLVED that the area depicted in Appendix "A" is hereby designated the Nogales Maintenance Camp No. M. C. 2-11-B; be it further

RESOLVED that the Director is hereby authorized to acquire by lawful means, an estate in fee, or such other interest as is required, in any property necessary for or incidental to the facility site, and to make improvements necessary for the operation thereof; be it further

RESOLVED that the Director secure an appraisal of the property to be acquired and that necessary parties be compensated. Upon failure to acquire said lands by other lawful means, the Director is authorized to initiate condemnation proceedings.

RES. NO. 2015-03-A-017 PROJECT: 999 SC 000 H8822 HIGHWAY: STATEWIDE FACILITY SITES SECTION: Nogales Maintenance Camp No. M. C. 2-11-B ENG. DIST.: Tucson COUNTY: Santa Cruz

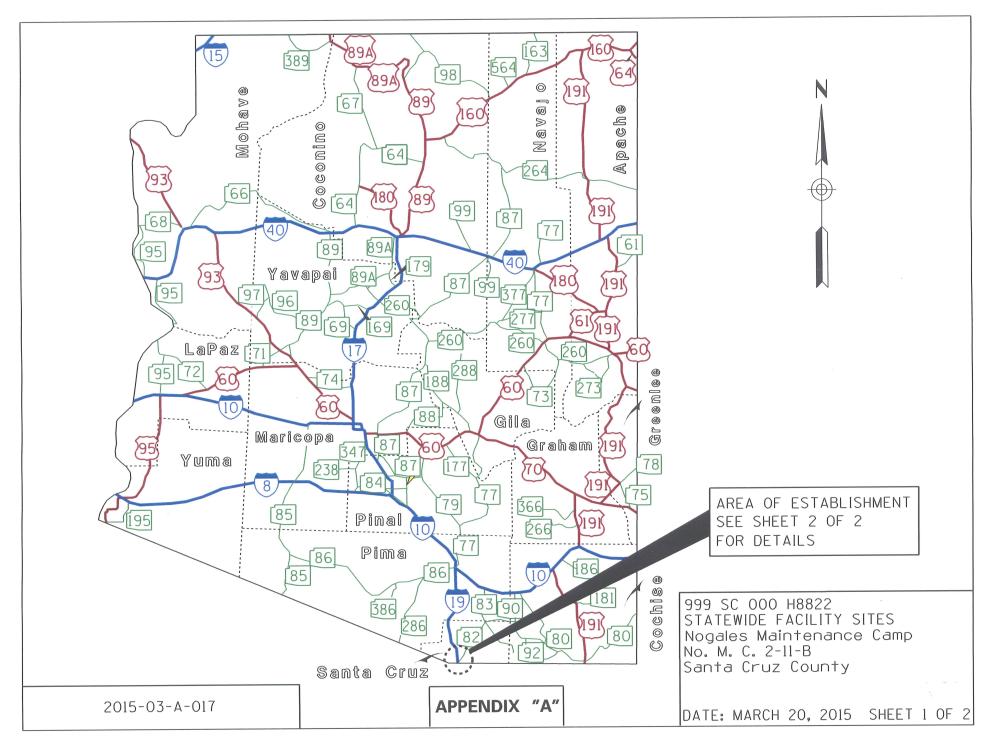
CERTIFICATION

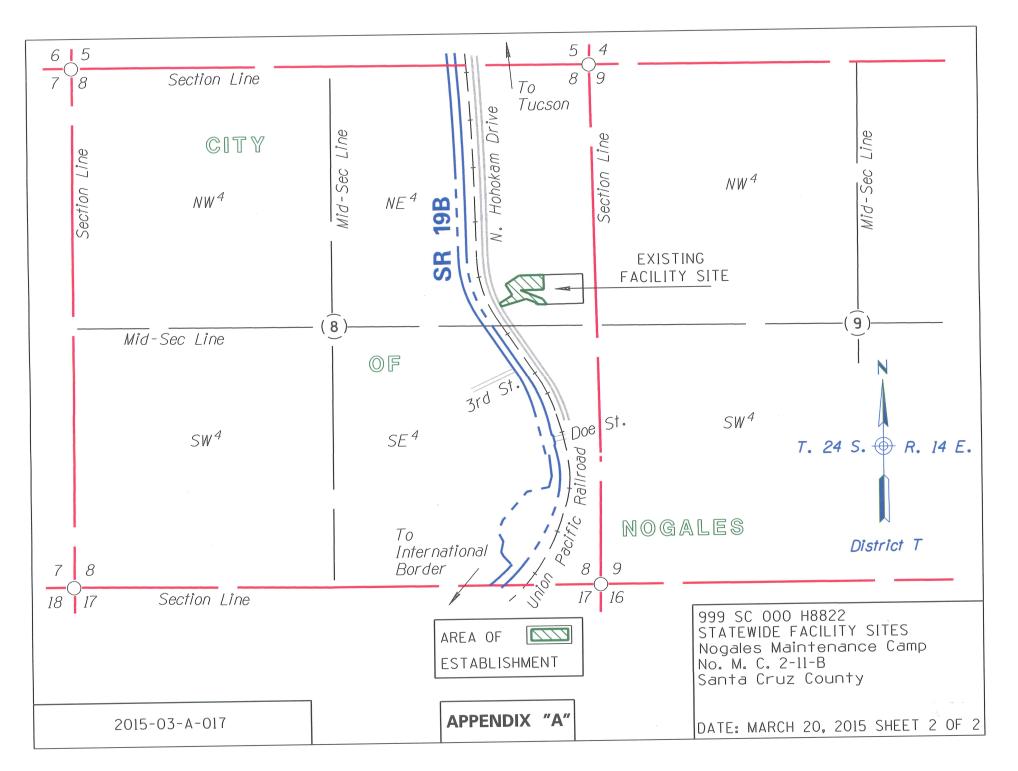
I, JOHN S. HALIKOWSKI, Director of the Arizona Department of Transportation, do hereby certify that the foregoing is a true and correct copy from the minutes of the Arizona State Transportation Board, made in official session on March 20, 2015.

IN WITNESS WHEREOF I have hereunto set my hand and the official seal of the Transportation Board on March 20, 2015.

APPROVED

U Assistant Attorney General Attorney for Department of Transportation Date 3/3/ 15





RES. NO. 2015-03-A-018 PROJECTS: 202L MA 000 H5439; and 202L MA 054 H5764 / NH-202-D (ADY) HIGHWAY: SOUTH MOUNTAIN FREEWAY SECTION: Jct. I-10 Maricopa Freeway - Jct. I-10 Papago Freeway ROUTE NO.: State Route 202 Loop ENG. DIST.: Phoenix COUNTY: Maricopa

REPORT AND RECOMMENDATION

TO THE HONORABLE ARIZONA TRANSPORTATION BOARD:

The Intermodal Transportation Division has made a thorough investigation concerning the establishment and improvement of State Route 202 Loop within the above referenced project.

The existing alignment was previously established as a State Route Plan and designated State Route 218 by Arizona State Transportation Board Resolution 85-04-A-33, dated April 26, 1985. Advance acquisition was provided for by Resolution 86-05-A-37, dated May 16, 1986; and by Resolution 86-12-A-77, dated November The State Route Plan was redefined by Resolution 87-21, 1986. 08-A-68, dated August 21, 1987; and further redefined by Resolution 87-11-A-98, dated November 20, 1987. This portion was renumbered and redesignated part of State Route 101 Loop in Resolution 87-11-A-105, dated December 18, 1987; and was subsequently renumbered and redesignated part of State Route 202 Loop in Resolution 91-07-A-56, dated July 19, 1991. Thereafter, Resolution 2015-01-A-005, dated January 09, 2015 provided for early acquisition of particular parcels necessary for new right of way.

The State Engineer recommends that the corridor as depicted in Appendix "A" and delineated on the Plans should be adopted and approved as a redefined portion of the State Route Plan for the South Mountain Freeway, and be established as a controlled access state route, designated State Route 202 Loop.

RES. NO. 2015-03-A-018 PROJECTS: 202L MA 000 H5439; and 202L MA 054 H5764 / NH-202-D (ADY) HIGHWAY: SOUTH MOUNTAIN FREEWAY SECTION: Jct. I-10 Maricopa Freeway - Jct. I-10 Papago Freeway ROUTE NO.: State Route 202 Loop ENG. DIST.: Phoenix COUNTY: Maricopa

New right of way is needed for a redefined corridor of the State Route Plan, and a controlled access state route. Accordingly, it is necessary to establish and acquire the new right of way as a state route and that access be controlled as necessary for this improvement project.

The new right of way to be established as a state route and acquired for this improvement, including access control as necessary, is depicted in Appendix "A" and delineated on maps and plans on file in the office of the State Engineer, Intermodal Transportation Division, Phoenix, Arizona, entitled: "Right of Way Plans for the SOUTH MOUNTAIN FREEWAY, Jct. I-10 Maricopa - 17th Avenue; 17th Avenue - 51st Avenue; 51st Avenue - Salt River; and Salt River - Jct. I-10 Papago, Project 202L MA 000 H5439"; and on those entitled: "15% Design Plans, dated August 12, 2014, SR 202L, I-10 (Maricopa) - I-10 (Papago), Project 202L MA 054 H5764 / NH-202-D (ADY)" (the "Plans").

In the interest of public safety, necessity and convenience, I recommend that the redefined corridor alignment and the new right of way depicted in Appendix "A" and delineated on the Plans be adopted, approved, established and improved as a State Route Plan for a controlled access state highway, and designated State Route 202 Loop. The new right of way shall be established as a state highway prior to construction.

RES. NO. 2015-03-A-018 PROJECTS: 202L MA 000 H5439; and 202L MA 054 H5764 / NH-202-D (ADY) HIGHWAY: SOUTH MOUNTAIN FREEWAY SECTION: Jct. I-10 Maricopa Freeway - Jct. I-10 Papago Freeway ROUTE NO.: State Route 202 Loop ENG. DIST.: Phoenix COUNTY: Maricopa

I further recommend the acquisition of the new right of way pursuant to Arizona Revised Statutes Sections 28-7092, 28-7094 and 28-7709, an estate in fee, or such other interest as required, including advance, future and early acquisition, access control, exchanges donations, and material for construction, haul roads and various easements necessary for or incidental to the improvements as delineated on said maps and plans.

Pursuant to Arizona Revised Statutes Section 28-7046, I recommend the adoption of a resolution making this recommendation effective.

Respectfully submitted,

ARIZONA DEPARTMENT OF TRANSPORTATION 205 South 17th Avenue R/W Titles Section, MD 612E Phoenix, AZ 85007-3213

March 20, 2015

RES. NO. 2015-03-A-018 PROJECTS: 202L MA 000 H5439; and 202L MA 054 H5764 / NH-202-D (ADY) HIGHWAY: SOUTH MOUNTAIN FREEWAY SECTION: Jct. I-10 Maricopa Freeway - Jct. I-10 Papago Freeway ROUTE NO.: State Route 202 Loop ENG. DIST.: Phoenix COUNTY: Maricopa

RESOLUTION OF ESTABLISHMENT

JOHN S. HALIKOWSKI, Director of the Arizona Department of Transportation, on March 20, 2015, presented and filed with this Transportation Board his written report under Arizona Revised Statutes Section 28-7046, recommending the establishment and acquisition of new right of way for the improvement of State Route 202 Loop, as set forth in the above referenced project.

New right of way is needed for a redefined corridor of the State Route Plan, and a controlled access state route. Accordingly, it is necessary to establish and acquire the new right of way as a state route and that access be controlled as necessary for this improvement project.

The new right of way to be established as a state route and acquired for this improvement, including access control as necessary, is depicted in Appendix "A" and delineated on maps and plans on file in the office of the State Engineer, Intermodal Transportation Division, Phoenix, Arizona, entitled: "Right of Way Plans for the SOUTH MOUNTAIN FREEWAY, Jct. I-10 Maricopa - 17th Avenue; 17th Avenue - 51st Avenue; 51st Avenue - Salt River; and Salt River - Jct. I-10 Papago, Project 202L MA 000 H5439"; and on those entitled: "15% Design Plans, dated August 12, 2014, SR 202L, I-10 (Maricopa) - I-10 (Papago), Project 202L MA 054 H5764 / NH-202-D (ADY)" (the "Plans").

RES. NO. 2015-03-A-018 PROJECTS: 202L MA 000 H5439; and 202L MA 054 H5764 / NH-202-D (ADY) HIGHWAY: SOUTH MOUNTAIN FREEWAY SECTION: Jct. I-10 Maricopa Freeway - Jct. I-10 Papago Freeway ROUTE NO.: State Route 202 Loop ENG. DIST.: Phoenix COUNTY: Maricopa

WHEREAS the Department has determined that the corridor as depicted in Appendix "A" and delineated on the Plans should be adopted and approved as a redefined portion of the State Route Plan for the South Mountain Freeway, and be established as a controlled access state route, designated State Route 202 Loop; and

WHEREAS establishment as a state route, and acquisition of the new right of way as an estate in fee, or such other interest as required, is necessary for this improvement, with authorization pursuant to Arizona Revised Statutes Sections 28-7092, 28-7094 and 28-7709, to include advance, future and early acquisition, access control, exchanges, donations and material for construction, haul roads and various easements in any property necessary for or incidental to the improvements, as delineated on said maps and plans; and

WHEREAS because of these premises, this Board finds public safety, necessity and convenience require the recommended establishment and acquisition of the new right of way needed for this improvement and that access to the highway be controlled as delineated on the maps and plans; and

RESOLVED that the recommendation of the Director is adopted and made part of this resolution; be it further

RESOLVED that the corridor as depicted in Appendix "A" and delineated on the Plans is hereby adopted and approved as a redefined portion of the State Route Plan for the South Mountain Freeway, and as a controlled access state route, designated State Route 202 Loop; be it further

RES. NO. 2015-03-A-018 PROJECTS: 202L MA 000 H5439; and 202L MA 054 H5764 / NH-202-D (ADY) HIGHWAY: SOUTH MOUNTAIN FREEWAY SECTION: Jct. I-10 Maricopa Freeway - Jct. I-10 Papago Freeway ROUTE NO.: State Route 202 Loop ENG. DIST.: Phoenix COUNTY: Maricopa

RESOLVED that the new right of way as depicted in Appendix "A" and delineated on the Plans is hereby designated a redefined state route corridor, and a controlled access state route, and that the new right of way shall be established as a state highway prior to construction, and that ingress and egress to and from the highway and to and from abutting, adjacent, or other lands be denied, controlled or regulated as indicated by the maps and plans. Where no access is shown, none will be allowed to exist; be it further

RESOLVED that the Director is hereby authorized to acquire by lawful means pursuant to Arizona Revised Statutes Sections 28-7092, 28-7094 and 28-7709, an estate in fee, or such other interest as required, to include advance, future and early acquisition, access control, exchanges, donations and material for construction, haul roads, and various easements in any property necessary for or incidental to the improvements as delineated on said maps and plans; be it further

RESOLVED that the Director secure an appraisal of the property to be acquired and that necessary parties be compensated. Upon failure to acquire said lands by other lawful means, the Director is authorized to initiate condemnation proceedings.

RES. NO. 2015-03-A-018 PROJECTS: 202L MA 000 H5439; and 202L MA 054 H5764 / NH-202-D (ADY) HIGHWAY: SOUTH MOUNTAIN FREEWAY SECTION: Jct. I-10 Maricopa Freeway - Jct. I-10 Papago Freeway ROUTE NO.: State Route 202 Loop ENG. DIST.: Phoenix COUNTY: Maricopa

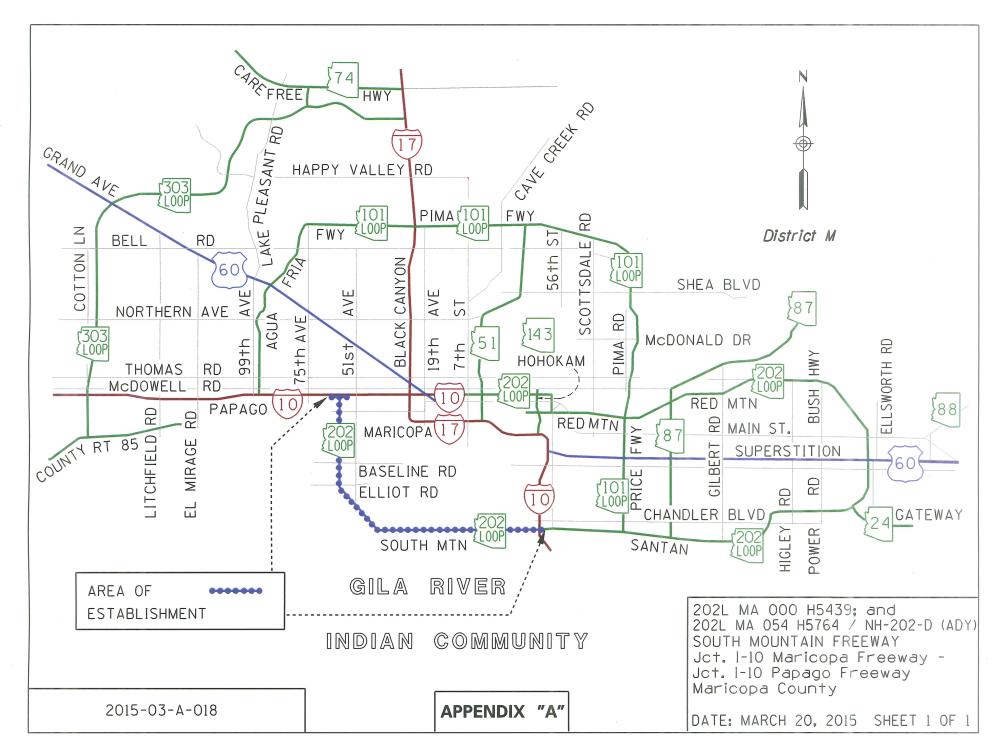
CERTIFICATION

I, JOHN S. HALIKOWSKI, Director of the Arizona Department of Transportation, do hereby certify that the foregoing is a true and correct copy from the minutes of the Arizona State Transportation Board, made in official session on March 20, 2015.

IN WITNESS WHEREOF I have hereunto set my hand and the official seal of the Transportation Board on March 20, 2015.

APPROVED

Axistant Altorney Generat Assistant Altorney Generat Attorney for Department of Transportation Date 3/3/15 1



PRIORITY PLANNING ADVISORY COMMITTEE (PPAC)

Project Modifications - *Items through 9a through 9I

New Projects – *Items through 9m through 9s

Airport Projects - *Item 9t

*ITEM 9a.

9a. RO	UTE NO:	SR 51 @ MP 14.0	Page	123
C	COUNTY:	Maricopa		
D	ISTRICT:	Phoenix Construction		
SCI	HEDULE:	FY 2015		
S	ECTION:	Black Mountain Blvd Ramps – SR 51		
TYPE OF	F WORK:	Construct CMAR, GMP 2 (Guarantee Maximum P	rice)	
	JPA:	2010-051 with the City of Phoenix		
PROGRAM AI	MOUNT:	\$ 16,534,000		
PROJECT MA	ANAGER:	Ronald McCally		
Р	ROJECT:	H808001C, ADOT TIP #4598		
REQUESTED	ACTION:	Increase the construction project by \$5,000,000 to \$21,534,000 in the Highway Construction Program		
		Funding sources are listed below.		
FY 2015 MAG RTP Contingency Fund #49915			\$ 3,266,0	000
FY 2015 MAG Regionwide – Freeway Service Patrols #42015			\$ 336,	000

FY 2015 Local Fund

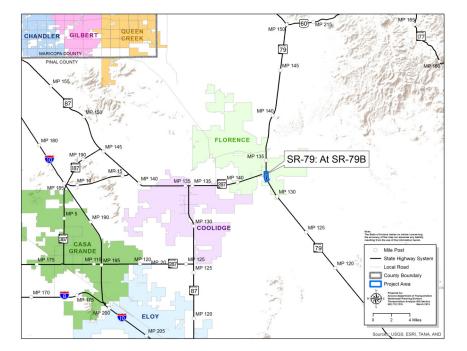
NEW PROGRAM AMOUNT:

8 W Happy Valley Rd SR 51, Black Mountain Blvd Ramps - SR 51 W Pinnac Thunderbird ark 78 MARIC 0 Z 40th E Bell Ro West Wor W Bell Rd St RIZON W Thun Thunder ird Rd rbird Ra 20 55 To W Cactus Rd E Cactus Rd -70 56th Gra 4th hea Blvd Peoria E Doubletree Ro (60) W Olive Ave W Dunlap Dreamy Draw F reation Area W Northern Ave Ave Glendale 16th Paradise Valley t N 67th Ave 7th 63 Ave 27th Salt River 24th z Indian Reservation Sqth V Camelback Rd E Ch parral Rd Blback Rd to Е dian School Rd Windian School Rd. E Indian chool Rd P P AVe Me 44th Scottsdale 9th 40th V Thomas Rd E Thomas Rd E E Thom z

\$ 1,398,000 \$ 21,534,000

*ITEM 9b.

ROUTE NO:	SR 79 @ MP 132.0	Page	125
COUNTY:	Pinal		
DISTRICT:	Tucson		
SCHEDULE:	FY 2015		
SECTION:	SR 79 at SR 79B		
TYPE OF WORK:	Construct Roundabout		
ADVERTISEMENT DATE:	November 15, 2015		
PROGRAM AMOUNT:	\$ 2,100,000		
PROJECT MANAGER:	Jody Rodriguez		
PROJECT:	H790401C, Item #22015, ADOT TIP #5019		
REQUESTED ACTION:	Defer the construction project from FY 2015 to FY 2016 in the Highway Construction Program. Trans- fer funds in the amount of \$2,100,000 to the FY 2015 Highway Safety Improvement Program #72815. Project will be reprogrammed in FY 2016		
NEW PROGRAM AMOUNT:		\$ 2,10	00,000



127

Page

*ITEM 9c.

ROUTE NO:	I-17 @ MP 232.0
COUNTY:	Yavapai
DISTRICT:	Prescott
SCHEDULE:	FY 2017
SECTION:	New River Road - Coldwater Canyon Road
TYPE OF WORK:	Design Pavement Preservation
ADVERTISEMENT DATE:	August 1, 2016
PROGRAM AMOUNT:	\$ 320,000
PROJECT MANAGER:	Vivian Li
PROJECT:	H879301D, Item #25315, ADOT TIP #4783
REQUESTED ACTION:	Increase the design by \$121,000 to \$441,000 in the Highway Construction Program. Funds are available from the FY 2015 Construction Prep- aration: Technical Engineering Group Fund #70015.

NEW PROGRAM AMOUNT:

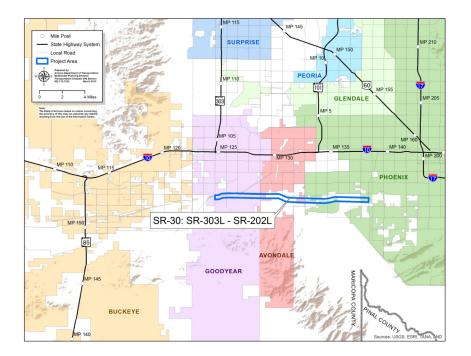
\$441,000



ROUTE NO:	SR 30 @ MP 0.0	Page	129
COUNTY:	Maricopa		
DISTRICT:	Phoenix Construction		
SCHEDULE:	FY 2015		
SECTION:	SR 303L - SR 202L		
TYPE OF WORK:	Study		
PROGRAM AMOUNT:	\$ 15,100,000		
PROJECT MANAGER:	Owen Mills		
PROJECT:	H687601L, Item #40208, ADOT TIP #5775		
REQUESTED ACTION:	Increase the study by \$329,000 to \$15,429,000 in Highway Construction Program. Funds are availab from the FY 2015 MAG Preliminary Engineering (Management Consultants, 30% Plans Design) Fut #42215.	ble	

NEW PROGRAM AMOUNT:

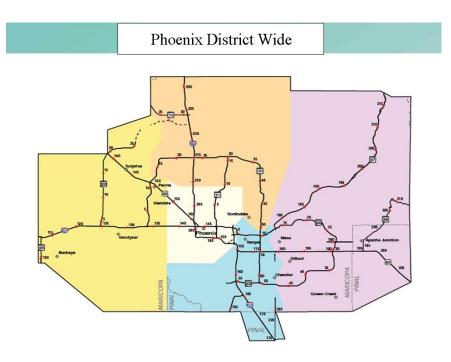
\$ 15,429,000



*ITEM 9e.

COUNTY:	Maricopa	Page	131
DISTRICT:	Phoenix Maintenance		
SCHEDULE:	FY 2015		
SECTION:	Pump Station Evaluation Plan		
TYPE OF WORK:	Study		
PROGRAM AMOUNT:	\$ 103,000		
PROJECT MANAGER:	Monica Baiza		
PROJECT:	HS02301L, Item #48914, ADOT TIP #5918		
REQUESTED ACTION:	Increase the study by \$300,000 to \$403,000 in the Highway Construction Program. Funds are availa- ble from the FY 2015 Construction Preparation: Technical Engineering Group #70015.		
NEW PROGRAM AMOUNT:		\$4	03,000

\$ 403,000



PPAC

			-	
*ITEM 9f.	ROUTE NO:	SR 80 @ MP 316.5	Page	133
	COUNTY:	Cochise	-	
	DISTRICT:	Safford		
	SCHEDULE:	FY 2015		
	SECTION:	Fremont Street, 3 rd Street – 6 th Street		
	TYPE OF WORK:	Lighting and Sidewalks		
	PROGRAM AMOUNT:	\$ 936,000		
	PROJECT MANAGER:	Mark Henige		
	PROJECT:	H800402C, Item # 15714, ADOT TIP #3170		
	JPA:	11-175-I with the City of Tombstone		
	REQUESTED ACTION:	Cancel the construction project for \$936,000 from the Highway Construction Program. Transfer fund to the FY 2015 Highway Safety Improvement Pro- gram #72815.	ls	
	NEW PROGRAM AMOUNT:	B		\$ 00
*ITEM 9g.	ROUTE NO:	SR 80 @ MP 317.1	Page	134
	COUNTY:	Cochise		
	DISTRICT:	Safford		
	SCHEDULE:	FY 2015		
	SECTION:	Fremont Street, 3rd Street - 6th Street		
	TYPE OF WORK:	Construct Sidewalks, Porch and Streetscape		
	ADVERTISEMENT DATE:	March 27, 2015		
	PROGRAM AMOUNT:	\$ 657,000		
	PROJECT MANAGER:	Mark Henige		
	PROJECT:	H747501C, Item # 21114, ADOT TIP #3265		
	JPA:	11-175-I with the City of Tombstone		
	REQUESTED ACTION:	Increase the construction project by \$936,000 to \$1,593,000 in the Highway Construction Program. Funds are available from the FY 2015 Highway Safety Improvement Program #72815.	<i>.</i>	02.000

NEW PROGRAM AMOUNT:

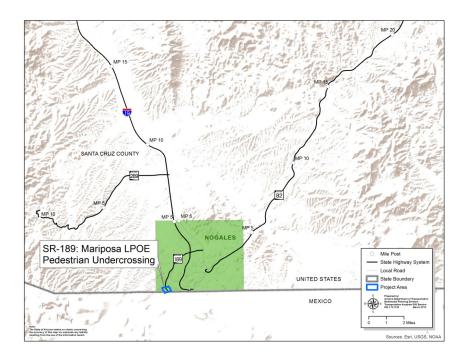


\$ 1,593,000

ROUTE NO:	SR 189 @ MP 0.0	Page	136
COUNTY:	Santa Cruz		
DISTRICT:	Tucson		
SCHEDULE:	FY 2015		
SECTION:	Mariposa LPOE Pedestrian Undercrossing		
TYPE OF WORK:	Construct Pedestrian Undercrossing		
ADVERTISEMENT DATE:	April 3, 2015		
PROGRAM AMOUNT:	\$ 2,500,000		
PROJECT MANAGER:	David Brauer		
PROJECT:	H872401C, Item # 20316, ADOT TIP #3278		
REQUESTED ACTION:	Increase the construction phase by \$400,000 to \$2,900,000 in the Highway Construction Program. Funds are available from the FY 2015 Statewide Contingency Fund #72315.		

NEW PROGRAM AMOUNT:

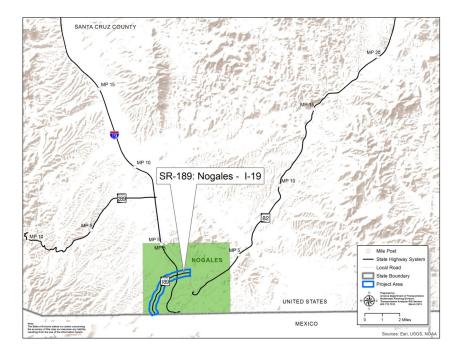
\$ 2,900,000



PPAC

*ITEM 9i.

ROUTE NO:	SR 189 @ MP 0.0	Page	138
COUNTY:	Santa Cruz		
DISTRICT:	Tucson		
SCHEDULE:	FY 2015		
SECTION:	Nogales - I-19		
TYPE OF WORK:	Design Concept Report / Environmental Document	t	
PROGRAM AMOUNT:	\$ 2,000,000		
PROJECT MANAGER:	Carlos Lopez		
PROJECT:	H804501L, Item #22710, ADOT TIP #5499		
REQUESTED ACTION:	Increase the design by \$740,000 to \$2,740,000 in t Highway Construction Program. Funds are availal from the FY 2015 Construction Preparation: Tech- nical Engineering Group Fund #70015.	ble	
NEW PROGRAM AMOUNT:		\$ 2,74	40,000

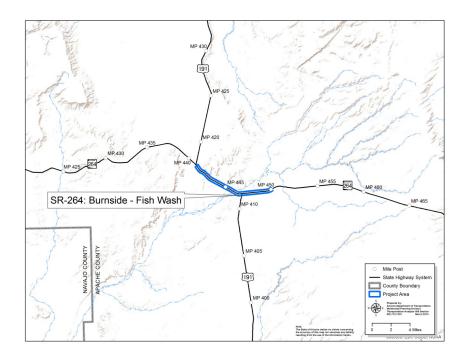


PPAC

*ITEM 9j.

ROUTE NO:	SR 264 @ MP 441.1	Page	140
COUNTY:	Apache		
DISTRICT:	Holbrook		
SCHEDULE:	FY 2016		
SECTION:	Burnside - Fish Wash		
TYPE OF WORK:	Fences, Cattleguard, Shoulder Widening, and Pave- ment Preservation		
ADVERTISEMENT DATE:	December 28, 2015		
PROGRAM AMOUNT:	\$ 1,101,000		
PROJECT MANAGER:	Erica Eggen		
PROJECT:	H824601D, Item #13516, ADOT TIP #3447		
REQUESTED ACTION:	Increase the design by \$1,000,000 to \$2,101,000 in the Highway Construction Program. Funds are available from the FY 2015 Construction Prepara- tion: Technical Engineering Group Fund.	I	
EW PROGRAM AMOUNT:		\$ 2,10	01,000

NEW PROGRAM AMOUNT:

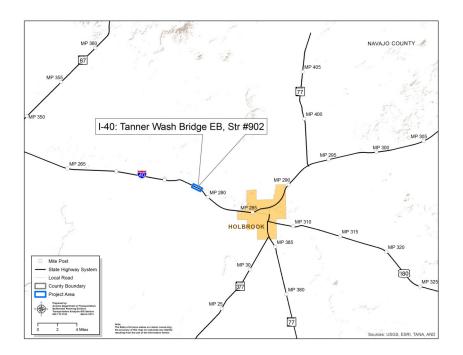


*ITEM 9k.

ROUTE NO:	I-40 @ MP 278.0	Page	142
COUNTY:	Navajo		
DISTRICT:	Holbrook		
SCHEDULE:	FY 2015		
SECTION:	Tanner Wash Bridge EB, Str #902		
TYPE OF WORK:	Bridge Replacement		
ADVERTISEMENT DATE:	April 1, 2015		
PROGRAM AMOUNT:	\$ 2,500,000		
PROJECT MANAGER:	Brian Park		
PROJECT:	H863501C, Item #16116, ADOT TIP #3402		
REQUESTED ACTION:	Increase the bridge project by \$600,000 to \$3,100,000 in the Highway Construction Program. Funds are available from the FY 2015 Statewide Contingency Fund #72315.		

NEW PROGRAM AMOUNT:

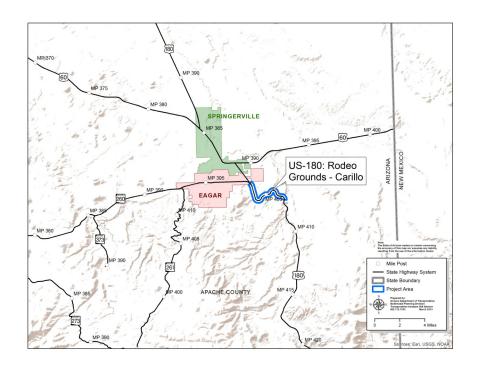
\$ 3,100,000



ROUTE NO:	US 180 @ MP 402.7	Page	144
COUNTY:	Apache		
DISTRICT:	Globe		
SCHEDULE:	FY 2015		
SECTION:	Rodeo Grounds – Carillo		
TYPE OF WORK:	Pavement Preservation (Chip Seal)		
ADVERTISEMENT DATE:	April 1, 2015		
PROGRAM AMOUNT:	\$ 475,000		
PROJECT MANAGER:	Kevin Robertson		
PROJECT:	H870801C, Item # 24015, ADOT TIP #5923		
REQUESTED ACTION:	Increase the pavement preservation project by \$210,000 to \$685,000 in the Highway Construction Program. Funds are available from the FY 2015 N nor and Preventative Pavement Preservation Fur #74815.	/li-	

NEW PROGRAM AMOUNT:

\$ 685,000



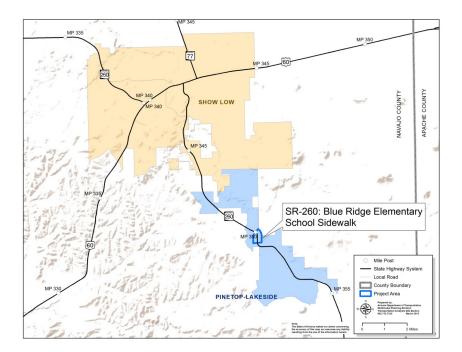
NEW PROJECTS

*ITEM 9	m.
---------	----

ROUTE NO:	SR 260 @ MP 250.0	Page	146
COUNTY:	Navajo		
DISTRICT:	Globe		
SCHEDULE:	New Project Request		
SECTION:	Blue Ridge Elementary School Sidewalk		
TYPE OF WORK:	Construct Sidewalk Improvements		
ADVERTISEMENT DATE:	April 1, 2015		
PROGRAM AMOUNT:	New Project		
PROJECT MANAGER:	Mike Marietti		
PROJECT:	H837801C, ADOT TIP #3176		
JPA:	11-187-I with the Town of Pinetop-Lakeside		
REQUESTED ACTION:	Establish the new construction project for \$340,000 in the Highway Construction Program. Funds are available from the FY 2015 Transportation Alterna- tives Fund #71615. Approved by the Safe Routes to School during Cycle 4, 2009.	-	

NEW PROGRAM AMOUNT:

\$ 340,000



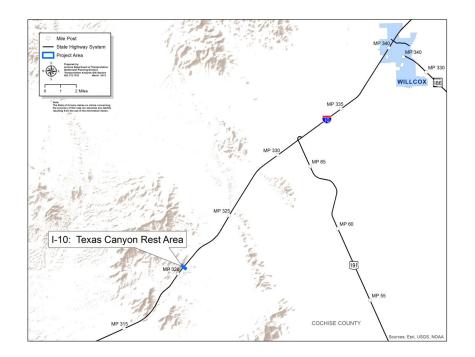
148

*ITEM 9n.

ROUTE NO:	I-10 @ MP 320.5	Page
COUNTY:	Cochise	
DISTRICT:	Safford	
SCHEDULE:	New Project Request	
SECTION:	Texas Canyon Rest Area	
TYPE OF WORK:	Rest Area Preservation	
ADVERTISEMENT DATE:	June 1, 2015	
PROGRAM AMOUNT:	New Project	
PROJECT MANAGER:	Giovanni Nabavi	
PROJECT:	H821101C, Item #12115, ADOT TIP #3255	
REQUESTED ACTION:	Establish the construction project for \$3,800,000 in the Highway Construction Pro- gram. Funds are available from the FY 2015 Statewide Contingency Fund #72315.	
	č ,	620

NEW PROGRAM AMOUNT:

\$ 3,800,000

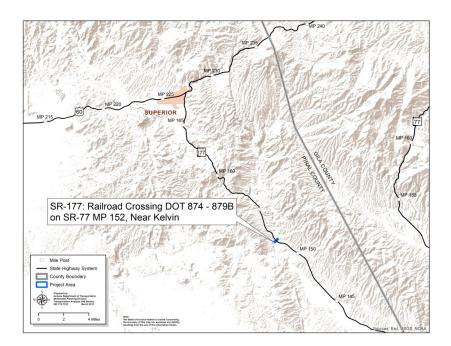


*ITEM 90.

ROUTE NO:	SR 177 @ MP 152.0	Page	150
COUNTY:	Pinal		
DISTRICT:	Globe		
SCHEDULE:	New Project Request		
SECTION:	Railroad Crossing DOT 874-879B on SR 77 MP 152 Near Kelvin	,	
TYPE OF WORK:	Design Rail Safety, Crossing Surface and Signal		
PROGRAM AMOUNT:	New Project		
PROJECT MANAGER:	Jason Pike		
PROJECT:	H879701D, ADOT TIP #5858		
REQUESTED ACTION:	Establish the new design project for \$31,000 in the Highway Construction Program. Funds are availa- ble from the FY 2015 Railway Highway Crossing Fund #72615.	-	

NEW PROGRAM AMOUNT:

\$ 31,000



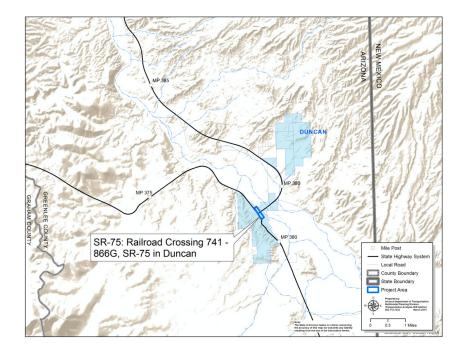
152

*ITEM 9p.

ROUTE NO:	SR 75 @ MP 379.0	Page	
COUNTY:	Greenlee		
DISTRICT:	Safford		
SCHEDULE:	New Project Request		
SECTION:	Railroad Crossing 741-866G, SR 75 in Duncan		
TYPE OF WORK:	Design Crossing Surface and Signal		
PROGRAM AMOUNT:	New Project		
PROJECT MANAGER:	Jason Pike		
PROJECT:	H879801D, ADOT TIP #5862		
REQUESTED ACTION:	Establish the new design project for \$31,000 in the Highway Construction Program. Funds are available from the FY 2015 Railway Highway Crossing Fund #72615.		

NEW PROGRAM AMOUNT:

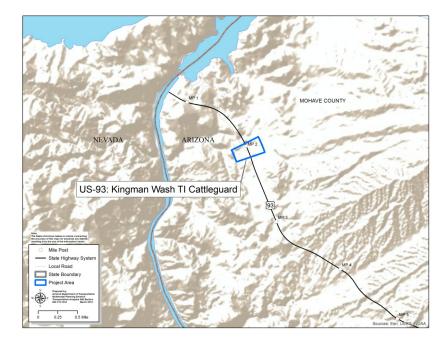
\$ 31,000



PPAC

*ITEM 9q.

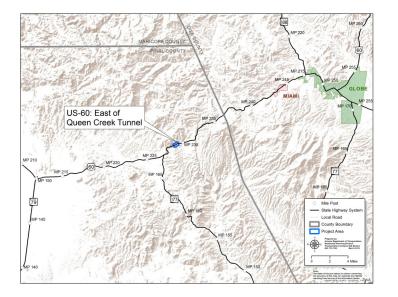
ROUTE NO:	US 93 @ MP 1.95	Page	154
COUNTY:	Mohave		
DISTRICT:	Kingman		
SCHEDULE:	New Project Request		
SECTION:	Kingman Wash TI Cattleguards		
TYPE OF WORK:	Enhance Wildlife Exclusion		
ADVERTISEMENT DATE:	June 5, 2015		
PROGRAM AMOUNT:	New Project		
PROJECT MANAGER:	Rashid Haque		
PROJECT:	H850001C, ADOT TIP #5866		
REQUESTED ACTION:	Establish the new construction project for \$280,00 in the Highway Construction Program. Funds sources are listed below.	00	
FY 2015 Environmental Stewards	hip Fund #79815	\$ 250,0	00
FY 2015 Roadside Improvement I	Fund #79715	\$ 30,0	00
NEW PROGRAM AMOUNT:		\$ 28	80,000



PPAC

ROUTE NO:	US 60 @ MP 228.8	Page	156
COUNTY:	Pinal	0	
DISTRICT:	Globe		
SCHEDULE:	New Project Request		
SECTION:	East of Queen Creek Tunnel		
TYPE OF WORK:	Rockfall Mitigation		
ADVERTISEMENT DATE:	April 1, 2015		
PROGRAM AMOUNT:	New Project		
PROJECT MANAGER:	Jeffrey Miles		
PROJECT:	H855801C, Item # 16515, ADOT TIP #3286		
REQUESTED ACTION:	Establish the new construction project for		
	\$1,300,000 in the Highway Construction Program.		
	Funds are available from the FY 2015 Statewide		
	Contingency Fund #72315.		
EW PROGRAM AMOUNT:		\$ 1,3	00,000

NEW PROGRAM AMOUNT:



*ITEM 9s.

COUNTY:	Maricopa	Page	157
DISTRICT:	Phoenix Construction		
SCHEDULE:	New Project Request		
SECTION:	Various Locations in MAG Regionwide		
TYPE OF WORK:	MAG Region Passive Acoustic Detectors (PAD) Rep	laceme	nt
PROGRAM AMOUNT:	New Project		
PROJECT MANAGER:	Farzana Yasmin		
PROJECT:	H880901D, ADOT TIP #4176		
REQUESTED ACTION:			
	Highway Construction Project. Funds available	_	
	from the FY 2015 FMS Rehabilitation Fund #4131	.5.	
	Identified in the MAG TIP as DOT 15-193.		
NEW PROGRAM AMOUNT:		\$ 39	95,000

AIRPORT PROJECT

*ITEM 9t.	AIRPORT NAME:	Phoenix Deer Valley	Page	159
	SPONSOR:	City of Phoenix		
	AIRPORT CATEGORY:	Reliever		
	SCHEDULE: PROJECT #:	FY 2015 – 2019 E5F3K		
	PROGRAM AMOUNT:	New Project		
	PROJECT MANAGER:	Kenneth Potts		
	PROJECT DESCRIPTION: REQUESTED ACTION:	Construct Taxiway (Taxiway A6 and A8 Recommend STB approval.	Connecto	rs).
	FUNDING SOURCES:	FAA	\$1,387,8	00
		Sponsor	\$68,1	.25
		State	\$68,1	.25

Total Program

\$1,524,050



PRB Item #: 01	INTERMODAL 1 WEB PRB RE			
GENERAL INFORMA	TION			
<u>3. Form Date:</u> 03/05/2015 <u>5. Form Created By:</u> Ronald Mccally	4. Project Manager / Presenter In Ronald Mccally 9019 Valley Proj Const Direct	nformation: (602) 712-7646 1611 W Jackson St, , EM01		
PROJECT INFORMA 6. Project Location / Nam Black Mountain Blvd Ram	ne:	7. Type of Work: Construction CMAR GMP 2		
8. CPS Id: 9. District: BF1L Phoenix	10. Route: 11. County: 051 Maricopa	12. Beg MP: 13. TRACS #: 14. Len (mi.): 15. Fed ID #: 014 H808001C 1 STP-051-A(203))S		
PROJECT REQUEST	SUMMARY			
16. Original Program Buc	<u>lget (in \$000):</u>	17. Original Program Item # (Current 5 Yr Program): 4598		
18. Current Approved Program Budget (in \$000 16,534		Program Budget 18b. Total Program Budget (in \$000): After Request (in \$000): 5,000 21,534		
19. Currently A	Approved Budget Funding List:	19a. New / Budget Change Request Funding List:		
Amount (in \$000): 4,81 Comments: Local Match Amount (in \$000): 11,7 Comments: ALCP - Arterial Life Cycle Program	0 <u>Fund Item #:</u> OTHR14 <u>Details:</u> FY:0	Amount (in \$000):336Fund Item #:42015Comments:Details:.FY:2015-MAG.REGIONWIDE-Freeway		
		Amount (in \$000):1,398Fund Item #:OTHR15Comments:Details:LocalFY:0-,		
I certify that	at I have verified AND received	approval for ALL of the new Funding Sources listed above.		
<u>20. JPA #s:</u> ALL of the JPA(s) been	2010-051/CAR 13-0000558 <u>signed?</u> Yes	ADOT will advertise this project? No		
	2015	CHANGE REQUEST / NEW PROJECT SCHEDULE		
21. Current Fiscal Year: 22. Current Bid Pkg Rea	•	21a. Request Fiscal Year to: 22a. Request Bid Pkg Ready Date to:		
23. Current Bid Adv Dat		23a. Request Bid Adv Date to:		
ADDITIONAL DETAILS				
	24a. Scope Changed?No	24c. Work Type Changed?No		
24b. Project Na	ne/Location Changed?No	24d. What is the current Stage? Post Stage IV		
	DNMENTAL Clearance?YES	Have MATERIALS Memo?YES		
ŀ	Have U&RR Clearance?YES Have R/W Clearance?YES	Have C&S Approval?NA Have CUSTOMIZED Schedule?YES		
Scoping	Document Completed?YES			
25. DESCRIPTION OF REQUEST:				

25. DESCRIPTION OF REQUEST:

Increase budget

The Black Mountain Boulevard (BMB) project is part of the FY 2015 Arterial Life Cycle Program. The project was divided into two phases. The first phase (project SS97901C) was negotiated as GMP 1 and is under construction and nearing completion. The cost of GMP 1 was \$8,508,610. Project H808001C is the second phase and will be GMP 2 of the over-all BMB CMAR project. The Construction budget for the over-all BMB CMAR project was \$25,000,000.

As design progressed on the second phase, H808001C, it became clear that a budget increase would be required. After considering various options, the option to increase the budget by the amount requested was agreed to by MAG, City of Phoenix and ADOT.

27. CONCERNS OF THE PROJECT TEAM REGARDING THE REQUEST:

28. OTHER ALTERNATIVES:

REQUESTED ACTIONS: Request to be in PPAC Agenda for 3/10/2015 . Change in Budget. APPROVED/RECOMMENDED ACTIONS: Item(s) Approved. Subject to PPAC Approval. PRB APPROVED

PRB Item		ARIZONA DEPARTMENT OF TRANSPORTATION INTERMODAL TRANSPORTATION DIVISION WEB PRB REQUEST FORM (version 3.0) 1. PRB MEETING DATE:02/03/2015 2. Phone Teleconference?No At Phone #: Video Teleconference?No <u>Click here to view all previous PRB Actions for this project</u>						<u>r this project</u>
GENERAL	INFORMA	TION						
3. Form Date 02/11/2015 5. Form Crea Jody Rodrigu	ated By:	<u>4. Project Manager / Presenter Informat</u> Jody Rodriguez 9019 Valley Proj Const Direct			ation: (520) 388-4218 1221 S 2nd Ave, , T100			
	INFORMA ocation / Nam R 79B	-			<u>7. Type of Work:</u> CONSTRUCT RC			
<u>8. CPS Id:</u> EI1K	<u>9. District:</u> Tucson	<u>10. Route:</u> 79	<u>11. County:</u> Pinal	<u>12. Beg</u> 132.0	<u>9 MP:</u> H79040 ⁻		<u>14. Len (mi.):</u> 1.0	<u>15. Fed ID #:</u> HSIP079-A(204)A
PROJECT	REQUEST	SUMMARY						
16. Original	Program Buc	<u>get (in \$000):</u>		<u>17. Ori</u>	ginal Program Item	# (Current 5	Yr Program):	22015
18. Current Approved 18a. (+/-) Program Budget				<mark>18b. Total Progra</mark> After Request (in 0	<u>\$000):</u>			
1	9. Currently A	Approved Budge	Funding List:		19a. New	/ Budget Ch	ange Request Fi	Inding List:
Amount (in <u>S</u> Comments:	<u>\$000):</u> 2,10	<u>Details:</u> FY:2015	<u>m #:</u> 22015 -SR 79 AT SR struct Roundabo	out	<u>Amount (in \$000):</u> <u>Comments:</u> ·	-2,100	IMPROVEMEN	
<u>20. JPA #s</u>	<u>:</u>						PROGRAM-Sa	itety
	CURREN	LY APPROVED	SCHEDULE		CHANGE	REQUEST /	NEW PROJECT	SCHEDULE
	t Fiscal Year:				21a. Request Fisc		16	
	<u>t Bid Pkg Rea</u> t Bid Adv Dat		/04/2015		22a. Request Bid			/15/2015
		e. 05	/29/2015		23a. Request Bid	<u>AUV Date to:</u>	11	/15/2015
ADDITION	AL DETAILS	24a. Scope Cha	naod2No		240	Work Type Cl	hangod2No	
24	. Project Na	ne/Location Cha					t Stage?Stage III	
						MATERIALS		
Have ENVIRONMENTAL Clearance?NO								

28. OTHER ALTERNATIVES:

25. DESCRIPTION OF REQUEST:

Defer project to FY16. **26. JUSTIFICATION:**

Have U&RR Clearance?NO

27. CONCERNS OF THE PROJECT TEAM REGARDING THE REQUEST:

Scoping Document Completed?YES

evaluate project, do data recovery and complete design.

Have R/W Clearance?NO

The project is situated in a rich cultural site, creating a lengthy data recovery phase. Therefore additional time is needed to

None

Have C&S Approval?NO

Have CUSTOMIZED Schedule? YES

REQUESTED ACTIONS:

Change in FY. Update/Establish Schedule. Change in Budget.

APPROVED/RECOMMENDED ACTIONS:

Item(s) Approved. Subject to PPAC Approval.



PRB Item	<u>#:</u> 0	2
----------	-------------	---



ARIZONA DEPARTMENT OF TRANSPORTATION INTERMODAL TRANSPORTATION DIVISION WEB PRB REQUEST FORM (version 3.0)

1. PRB MEETING DATE:02/03/2015 2. Phone Teleconference?No At Phone #:

Video Teleconference?No

Click here to view all previous PRB Actions for this project

GENERAL INFORM	ATION					
<u>3. Form Date:</u> 02/11/2015 <u>5. Form Created By:</u> Vivian Li	<u>4. Project Manager / Presenter Informatio</u> Vivian Li 9235 Proj Mgmt Grp-Const Chrgs				602) 712-8708 ve, 605E	
PROJECT INFORM <u>6. Project Location / Na</u> NEW RIVER ROAD - CO	me:	I ROAD		<u>7. Type of Work:</u> DESIGN PAVEMENT PR	ESERVATION	
8. CPS Id: 9. Distric EW1N Prescott		1 . County: ⁄avapai	<u>12. Beg</u> 232.0	MP: <u>13. TRACS #:</u> H879301D	<u>14. Len (mi.):</u> 12.0	<u>15. Fed ID #:</u> FA -017-A(241)T
PROJECT REQUES	T SUMMARY					
16. Original Program B	udget (in \$000):		<u> 17. Ori</u> o	ginal Program Item # (Curr	ent 5 Yr Program):	25315
18. Current Approved Program Budget (in \$00 320	<u>)0):</u>	<u>18a. (+/-)</u> <u>Request</u>			<u>18b. Total Progra After Request (ir</u> 44	<u>n \$000):</u>
19. Currently Approved Budget Funding List: 19a. New / Budget Change Request Funding List:				unding List:		
<u>Amount (in \$000):</u> 32 <u>Comments:</u> ·	Details: FY:2015-NE COLDWAT	#: 25315 EW RIVER RO ER ROAD-Des Preservation	AD -	<u>Amount (in \$000):</u> 121 <u>Comments:</u>	Fund Item #: Details: FY:2015-ENG SUPPORT-Co Preparation: T Engineering G	nstruction echnical
<u>20. JPA #s:</u>						
	NTLY APPROVED SC	HEDULE			EST / NEW PROJECT	SCHEDULE
21. Current Fiscal Yea				21a. Request Fiscal Year		7/01/2016
<u>22. Current Bid Pkg R</u> 23. Current Bid Adv D				22a. Request Bid Pkg Rea 23a. Request Bid Adv Dat		/01/2016
ADDITIONAL DETAILS				Roquoot Dia Aut Da		
ADDITIONAL DETAILS	24a. Scope Change	ed?Yes		24c. Work Ty	pe Changed?No	
24b. Project N	ame/Location Change				urrent Stage?Pre Stag	ge II
	ONMENTAL Clearan				RIALS Memo?NO	
	Have U&RR Clearan	<u>ce?</u> NO		Have Co	&S Approval?NO	
	Have R/W Clearan			Have CUSTOMIZE	ED Schedule?YES	
<u>Scoping</u>	g Document Complete	ed?NO				

25. DESCRIPTION OF REQUEST: Increase Design budget.

increase Scope.

From the field confirmation and consensus from Statewide, Pavement and District, there is need for immediate action to improve the deteriorating SB mainline roadway surfaces in project vicinity. The team recommends that the original scope of NB only for project H879301C expand to NB and SB. Funds are necessary to add the southbound scope.

Pavement preservation subprogram manager and district both agree to add the southbound lanes with the northbound lanes project and deliver a combined NEW RIVER ROAD - COLDWATER CANYON ROAD project in FY 17. To make capacity for this addition, the SR 69, JCT SR 169 - MENDECINO (H869301C) project will be postponed from FY17 to FY18 (item number 21415, \$7,100K). The NB only project is currently listed in FY 17 of the 2015-2019 ADOT Five-Year Transportation Facilities as item number 11817 (\$6,300K in FY 17).

Staff – \$84K Consultant – \$25K ICAP – \$12K 27. CONCERNS OF THE PROJECT TEAM REGARDING THE REQUEST:

28. OTHER ALTERNATIVES:

REQUESTED ACTIONS:	APPROVED/RECOMMENDED ACTIONS:	
Change in Scope.	Item(s) Approved. Subject to PPAC Approval.	PRB APPROVED
Change in Budget.		

PRB Item #: 06	INTERMODAI WEB PRB F	TRANSPORT REQUEST FOR EETING DATE:02 Io At Pho	ne #:	us PRB Actions for this project	
GENERAL INFORMATION	ON . Project Manager / Presenter	Information			
02/03/2015 C	owen Mills 019 Valley Proj Const	mormation.	(602) 1611 W Jackson) 712-8695 <i>St, , EM01</i>	
PROJECT INFORMATIOn <u>6. Project Location / Name:</u> SR 303L - SR 202L	NC	<u>7. Ty</u> Stud	be of Work: Y		
8. CPS Id:9. District:JG1HPhoenix	10. Route: 11. County: 30 Maricopa	<u>12. Beg MP:</u> 0.0	<u>13. TRACS #:</u> H687601L	<u>14. Len (mi.):</u> <u>15. Fed ID #:</u> 24.0	
PROJECT REQUEST SU 16. Original Program Budge 18. Current Approved Program Budget (in \$000): 15,100	<u>et (in \$000):</u> <u>18a. (+/-</u>	<u>17. Original Pr</u> -) Program Budg t (in \$000): 329	ogram Item # (Current et	<u>5 Yr Program):</u> <u>18b. Total Program Budget</u> <u>After Request (in \$000):</u> 15,429	
19. Currently Ap <u>Amount (in \$000):</u> 15,100 <u>Comments:</u>	proved Budget Funding List: <u>Fund Item #:</u> 40208 <u>Details:</u> FY:0	Amour Comm	<u>ıt (in \$000):</u> 329	Change Request Funding List: Fund Item #: 42215 Details: FY:2015-MAG REGIONWIDE-Preliminary Engineering (Management Consultants, 30% Plans Design)	
20. JPA #s: CURRENTLY APPROVED SCHEDULE CHANGE REQUEST / NEW PROJECT SCHEDULE					
21. Current Fiscal Year: 22. Current Bid Pkg Ready 23. Current Bid Adv Date:	15	22a. R	equest Fiscal Year to: equest Bid Pkg Ready equest Bid Adv Date to	Date to:	
ADDITIONAL DETAILS 24a. Scope Changed?No 24b. Project Name/Location Changed?No Have ENVIRONMENTAL Clearance?NO Have U&RR Clearance?NO			24c. Work Type 24d. What is the curre Have MATERIAL Have C&S A	ent Stage? Pre Stage II	
Have R/W Clearance?NO			Have CUSTOMIZED Schedule?NO		

25. DESCRIPTION OF REQUEST:

Increase Budget

26. JUSTIFICATION:

There are six remaining tasks which need to be completed to finish this project. These tasks include updating the L/DCR, public information meeting, update environmental technical reports, select a preferred alternative alignment, hazardous material ISA and public hearing.

Scoping Document Completed?NO

REQUESTED ACTIONS:	APPROVED/RECOMMENDED ACTIONS:	
Request to be in PPAC Agenda for 3/4/2015. Change in Budget.	Item(s) Approved. Subject to PPAC Approval.	PRB APPROVED

PRB Item #: 10	ARIZONA DEPARTMENT OF TRANSPORTATION INTERMODAL TRANSPORTATION DIVISION WEB PRB REQUEST FORM (version 3.0) 1. PRB MEETING DATE:02/24/2015 2. Phone Teleconference?No At Phone #: Video Teleconference?No <u>Click here to view all previous PRB Actions for this project</u>					
GENERAL INFORMA	TION					
3. Form Date: 02/24/2015 5. Form Created By: Monica Baiza Elser	4. Project Manager / Presenter Information: Monica Baiza (602) 712-4711 9252 Valley Proj Mgmt Rarf 1611 W Jackson St., EM01					
PROJECT INFORMA <u>6. Project Location / Nam</u> Pump Station Evaluation I	ne:	7. Type of Work: Study				
8. CPS Id:9. District:EF1NPhoenix	10. Route:11. County:888Maricopa	12. Beg MP: 13. TRACS #: 14. Len (mi.): 15. Fed ID #: 000 HS02301L 888-A(221)T				
PROJECT REQUEST	SUMMARY					
16. Original Program Bud		<u>17. Original Program Item # (Current 5 Yr Program):</u>				
18. Current Approved) Program Budget 18b. Total Program Budget				
Program Budget (in \$000 103	<u>Request</u>	t (in \$000): 300 After Request (in \$000): 403				
19. Currently A	Approved Budget Funding List:	19a. New / Budget Change Request Funding List:				
<u>Amount (in \$000):</u> 103 <u>Comments:</u>	<mark>Fund Item #:</mark> 70014 <u>Details:</u> FY:0	Amount (in \$000): 300 Fund Item #: 70015 Comments: Details: FY:2015-ENGINEERING SUPPORT-Construction Preparation: Technical Engineering Group Group Group				
L cortify the	at L have verified AND received	d approval for ALL of the new Funding Sources listed above.				
<u>20. JPA #s:</u>	at I have vernied AND received	a approval for ALL of the new Funding Sources listed above.				
CURREN	TLY APPROVED SCHEDULE	CHANGE REQUEST / NEW PROJECT SCHEDULE				
21. Current Fiscal Year:		21a. Request Fiscal Year to:				
22. Current Bid Pkg Rea		22a. Request Bid Pkg Ready Date to:				
23. Current Bid Adv Da	te:	23a. Request Bid Adv Date to:				
ADDITIONAL DETAILS						
24a. Scope Changed?Yes 24c. Work Type Changed?No						
	me/Location Changed?No	24d. What is the current Stage?N/A				
	DNMENTAL Clearance?NO	Have MATERIALS Memo?NO				
<u> </u>	Have U&RR Clearance?NO	Have C&S Approval?NO				
Sooring	Have R/W Clearance?NO	Have CUSTOMIZED Schedule?NO				
Scoping	Document Completed?NO					
25. DESCRIPTION OF R Change in scope Increase budget.	<u>EQUEST:</u>					

This study was originally initiated to perform a high-level condition assessment of 69 pump stations as well as develop a phased modernization plan. Subsequently, Phoenix Maintenance began discussions with ADOT's P3 group to develop a P3 project to operate and maintain ADOT's pump stations. The purpose of this project has now changed to providing a detailed condition assessment for each of ADOT's 72 pump stations. The result of the assessment will be provided to the P3 proposers to be used as the basis for their proposal.

Consultant - \$272k ICAP - \$28k

27. CONCERNS OF THE PROJECT TEAM REGARDING THE REQUEST:

28. OTHER ALTERNATIVES:

REQUESTED ACTIONS:

Change in Scope. Request to be in PPAC Agenda for 3/4/2015 . Change in Budget.

APPROVED/RECOMMENDED ACTIONS:

Item(s) Approved. Subject to PPAC Approval.



	PRB	Item	#:	03
--	-----	------	-----------	----



Delete Project.

Request to be in PPAC Agenda for 3/4/2015 .

ARIZONA DEPARTMENT OF TRANSPORTATION INTERMODAL TRANSPORTATION DIVISION WEB PRB REQUEST FORM (version 3.0)

1. PRB MEETING DATE:02/10/2015 At Phone #:

2. Phone Teleconference?No Video Teleconference?No

Click here to view all previous PRB Actions for this project

INFORMATION

GENERAL	INFORMA	TION							
3. Form Date	<u>.</u>	4. Project Mana	ager / Presen	ter Informatio	on:				
02/24/2015		Mark Henige			(602) 712-7132				
5. Form Created By:9235 Proj Mgmt Grp-Const ChrgsMark Henige		Chrgs		205 S 17th Ave	295, 614E				
PROJECT	-	-							
6. Project Lo						e of Work:			
FREMONT S	TREET, 3rd	STREET to 6th S	STREET		LIGHTI	NG AND SIDEWALKS	6		
8. CPS ld:	9. District:		<u>11. County</u>		<u> MP:</u>	<u>13. TRACS #:</u>	<u>14. Len (mi.):</u>	<u>15. Fed ID #:</u>	
WH1K	Safford	80	Cochise	316.5		H800402C	1.5	HSIP080-A(208	
)T	
PROJECT	REQUEST	SUMMARY							
16 Original I	Program Buc	<u>lget (in \$000):</u>		17 Oric	ninal Pr	ogram Item # (Currer	t 5 Yr Program):	15714	
	-								
18. Current A				(+/-) Program		<u>et</u>	18b. Total Program		
Program Bud		<u>):</u>	Requ	uest (in \$000)			After Request (in S	<u>\$000):</u>	
	936			-936	i		0		
19	. Currently A	Approved Budge	et Funding Li	st:		19a. New / Budget	Change Request Fui	nding List:	
Amount (in \$	000): 936	Fund Ite	em #: 1571	4	Amoun	<u>t (in \$000):</u> -936	Fund Item #:	72815	
Comments:	<u></u>	Details:			Comme		Details:	12010	
HIGHWAY S	AFFTY		- 5-TOMBSTON		<u></u>	<u>into:</u>	FY:2015-HIGHV	WAY SAFETY	
IMPROVEME			O MP 318.0-L				IMPROVEMEN		
		Sidewal					PROGRAM-Saf		
00 IDA #**		11-1751							
<u>20. JPA #s:</u>			es		ADOT	will advartice this pre	viect? Yes		
ALL OF the	JPA(s) been	TLY APPROVED			ADUT	will advertise this pro	T / NEW PROJECT S		
21 Current	Fiscal Year:				21a D	equest Fiscal Year to		DCHEDULE	
	Bid Pkg Rea		2/27/2015			equest Bid Pkg Read			
	Bid Adv Dat		3/27/2015			equest Bid Adv Date			
	Dia Adv Dat	<u>e.</u> 00	5/21/2010		200.10		<u></u>		
ADDITIONA	L DETAILS				_				
		24a. Scope Cha				24c. Work Type			
		me/Location Cha			24d. What is the current Stage?Post Stage IV				
<u> </u>		ONMENTAL Clea			Have MATERIALS Memo?YES				
Have U&RR Clearance?YES					Approval?YES				
Have R/W Clearance?YES				Have CUSTOMIZED	Schedule?YES				
	Scoping I	Document Comp	Dieted?YES						
25. DESCR	IPTION OF R	EQUEST:							
Cancel Proj	ect								
<u>26. JUSTIF</u>	CATION:								
Scope of wo	ork will be ad	ded to project H7	47501C.						
27. CONCE	RNS OF THE	PROJECT TEA	M REGARDIN	NG THE REQU	UEST:				
<u>28. OTHER</u>	ALTERNATI	VES:							
REQUEST	ED ACTIO	NS:		APPROVE	D/REC	OMMENDED ACT	IONS:		

Page 133 of 202

PRB Item #: 04 ARIZONA DEPARTMENT OF TRANSPORTATION INTERMODAL TRANSPORTATION DIVISION INTERMODAL TRANSPORTATION DIVISION WEB PRB REQUEST FORM (version 3.0) 1. PRB MEETING DATE:02/10/2015 1. PRB MEETING DATE:02/10/2015 2. Phone Teleconference?No Video Teleconference?No Click here to view all previous PRB Actions for this project						
GENERAL INFORMATION						
3. Form Date: 02/24/20154. Project Manager / Presente Mark Henige5. Form Created By: Mark Henige9235 Proj Mgmt Grp-Const Ch Mark Henige	(602) 712-7132					
PROJECT INFORMATION <u>6. Project Location / Name:</u> FREMONT ST, 3rd Street to 6th Street CONSTRUCT SIDEWALKS, PORCH & STREETSCAPE						
8. CPS Id: LU1J9. District: Safford10. Route: 8011. County: Cochise	12. Beg MP: 13. TRACS #: 14. Len (mi.): 15. Fed ID #: 317.1 H747501C 0 TEA-080-A(200))T)T)T					
PROJECT REQUEST SUMMARY						
<u>16. Original Program Budget (in \$000)</u>	17. Original Program Item # (Current 5 Yr Program): 21114					
	+/-) Program Budget18b. Total Program Budgetest (in \$000):After Request (in \$000):9361,593					
19. Currently Approved Budget Funding List	t: 19a. New / Budget Change Request Funding List:					
Amount (in \$000):592Fund Item #:32314Comments:Details:FY:2015-FREEMONTSTREET -TOMBSTONE-DesignSidewalk, Boardwalk,Landscaping, Streetsca	Comments: Details: . FY:2015-HIGHWAY SAFETY IMPROVEMENT PROGRAM-Safety					
Amount (in \$000): 65 Fund Item #: 32314 Comments: Details: . FY:2015-FREEMONT STREET - TOMBSTONE-Design Sidewalk, Boardwalk, Landscaping, Streetsca						
20. JPA #s: 11-175I ALL of the JPA(s) been signed? Yes	ADOT will advertise this project? Yes					
CURRENTLY APPROVED SCHEDULE 21. Current Fiscal Year: 2014	CHANGE REQUEST / NEW PROJECT SCHEDULE					
<u>21. Current Fiscal Year:</u> 2014 <u>22. Current Bid Pkg Ready Date:</u> 02/27/2015	21a. Request Fiscal Year to: 22a. Request Bid Pkg Ready Date to:					
23. Current Bid Adv Date: 03/27/2015	23a. Request Bid Adv Date to:					
ADDITIONAL DETAILS						
24a. Scope Changed?No	24c. Work Type Changed?No					
24b. Project Name/Location Changed?No	24d. What is the current Stage? Post Stage IV					
Have ENVIRONMENTAL Clearance?YES	Have MATERIALS Memo?YES					
Have U&RR Clearance?YES	Have C&S Approval?YES					

25. DESCRIPTION OF REQUEST:

Increase budget.

Add scope of work from project H800402C.

Have R/W Clearance? YES

Scoping Document Completed? YES

Have CUSTOMIZED Schedule? YES

This is a Round 15 State TE project approved in 2007. The application approved by the State Transportation Board was for \$1,021,703 of federal funding, which covered \$26,352 for design and \$995,351 for construction.

This project includes District Minor work to remove the existing piers that remain from a pedestrian bridge that was removed by permit.

The location for this project and project H800402C are the same. Including the scope of work from project H800402C will allow easier administration for Construction.

27. CONCERNS OF THE PROJECT TEAM REGARDING THE REQUEST:

28. OTHER ALTERNATIVES:

REQUESTED ACTIONS:

APPROVED/RECOMMENDED ACTIONS:

Request to be in PPAC Agenda for 3/4/2015 . Change in Budget.

Item(s) Approved. Subject to PPAC Approval.



PRB Item #: 04 ARIZONA DEPARTMENT OF TRANSPORTATION INTERMODAL TRANSPORTATION DIVISION WEB PRB REQUEST FORM (version 3.0) 1. PRB MEETING DATE:02/17/2015 2. Phone Teleconference?No At Phone #: Video Teleconference?No Video Teleconference?No Click here to view all previous PRB Actions for this project							
GENERAL INFORM	TION						
3. Form Date:4. Project Manager / Presenter Information:02/25/2015David Brauer5. Form Created By:9019 Urban Project ManagementDavid Brauer1221 S 2nd Ave, T100							
PROJECT INFORMATION 6. Project Location / Name: Mariposa LPOE Pedestian Undercrossing 7. Type of Work: CONSTRUCT PEDESTRIAN UNDERCROSSING							
8. CPS Id:9. DistrictVN1MTucson	<u>: 10. Route:</u> <u>11. Cou</u> 189 Santa C		H872	RACS #: 401C # not in Adv)	<u>14. Len (mi.):</u> 0.3	<u>15. Fed ID #:</u> 189-A(205)T	
PROJECT REQUEST	SUMMARY						
16. Original Program Bu	16. Original Program Budget (in \$000): 17. Original Program Item # (Current 5 Yr Program):						
18. Current Approved Program Budget (in \$00 2,500		8a. (+/-) Program Request (in \$000 400)):		b. Total Program ter Request (in \$ 2,900	6000):	
19. Currently <u>Amount (in \$000):</u> 2,5 <u>Comments:</u>	Approved Budget Funding 00 <u>Fund Item #:</u> 2 <u>Details:</u> FY:2015-MARIPC PEDESTRIAN	0316	19a. N <u>Amount (in \$00</u> <u>Comments:</u>	lew / Budget Char <u>0):</u> 400	Fund Item #: Details: FY:2015-CONT	72315	
PEDESTRIAN gram Cost Adjustments UNDERCROSSING-Construct Pedestrian Crossing I certify that I have verified AND received approval for ALL of the new Funding Sources listed above. 20. JPA #s:							
CURREN 21. Current Fiscal Yea 22. Current Bid Pkg Re 23. Current Bid Adv Da	ady Date: 01/30/2015	LE	<mark>21a. Request F</mark> 22a. Request B	IGE REQUEST / N iscal Year to: iid Pkg Ready Dat iid Adv Date to:	<u>te to:</u> 03/2	CHEDULE 20/2015 03/2015	
ADDITIONAL DETAILS							
	24a. Scope Changed?No			c. Work Type Cha			
	me/Location Changed?No			hat is the current s		e IV	
	ONMENTAL Clearance? YE Have U&RR Clearance?NC		H	ave MATERIALS M Have C&S App			
	Have R/W Clearance?YE Document Completed?YE	S	Have C	USTOMIZED Sch			
25. DESCRIPTION OF	REQUEST:		-				

Increase budget.

Move project from 3rd quarter to 4th quarter FY 2015.

The following summary reflects key areas where the project opinion of probable cost varied between the Study and the final design submittal:

ITEM DESCRIPTION	AMOUNT	
Maintenance of Traffic (r	educed)	(\$53K)
Removals (Footprint incr	eased by removal to PCCP joint li	ines) \$39K
Roadway (Increased foo	tprint to facilitate truck tracking)	\$60K
Utilities (Force Account f	or Electric and Fiber)	\$15K

Architectural Features & Stairwells (Light Tubes vs skylight, Gate, increased retaining wall due to more complex design) \$100K Undercrossing (Added Geomembrane at joints to keep water tight) \$20K High Mast Light and Median Modification (Increased Roadway quantities) \$30K Over-excavation (3' over-excavation required based on Geotech Report) \$88K

SUBTOTAL \$299K

CONSTRUCTION ENGINEERING (16pct)	\$48
CONSTRUCTION CONTINGENCY (5pct)	\$15K

PROJECT COST \$362K INDIRECT COST ALLOCATION (10.39pct) \$38K PROJECT COST INCREASE = \$400K 27. CONCERNS OF THE PROJECT TEAM REGARDING THE REQUEST:

28. OTHER ALTERNATIVES:

REQUESTED ACTIONS:	APPROVED/RECOMMENDED ACTIONS:	
Update/Establish Schedule. Change in Budget.	Item(s) Approved. Subject to PPAC Approval.	PRB APPROVED

PRB Item #: 10	INTERMODAL TRANS WEB PRB REQUES 1. PRB MEETING D	IT OF TRANSPORTATION SPORTATION DIVISION ST FORM (version 3.0) DATE:02/17/2015 At Phone #: <u>Click here to view all previous PRB Actions for this pro</u>	<u>piect</u>
GENERAL INFORMA	TION		
<u>3. Form Date:</u> 02/24/2015 <u>5. Form Created By:</u> Carlos Lopez	<u>4. Project Manager / Presenter Informati</u> Carlos Lopez 3222 Plann`/Gis Spr Pos	ion: (602) 712-4786 206 S 17th Ave, , 310B	
PROJECT INFORMA 6. Project Location / Nam Nogales - I-19	<u>ne:</u>	<u>7. Type of Work:</u> Design Concept Report / Environmental Document	
8. CPS Id:9. District:MU1KTucson	<u>10. Route:</u> <u>11. County:</u> <u>12. Bec</u> 189 Santa Cruz 0.0		ed ID #: \(201)A
PROJECT REQUEST 16. Original Program Bud 18. Current Approved Program Budget (in \$000 2,000 19. Currently A Amount (in \$000): 2,00 Comments:	dget (in \$000): 17. Original 18a. (+/-) Program 18a. (+/-) Program)): Request (in \$000) 740 740): After Request (in \$000):	st: G
20. JPA #s: CURREN 21. Current Fiscal Year 22. Current Bid Pkg Rea 23. Current Bid Adv Da	ady Date:	CHANGE REQUEST / NEW PROJECT SCHEDU 21a. Request Fiscal Year to: 22a. Request Bid Pkg Ready Date to: 23a. Request Bid Adv Date to:	LE
ADDITIONAL DETAILS			
<u>24b. Project Na</u> <u>Have ENVIRC</u> I	24a. Scope Changed?Yes me/Location Changed?No DMENTAL Clearance?NO Have U&RR Clearance?NO Have R/W Clearance?NO	24c. Work Type Changed?No 24d. What is the current Stage?Pre Stage II Have MATERIALS Memo?NO Have C&S Approval?NO Have CUSTOMIZED Schedule?YES	
<u>Scoping</u>	Document Completed?NO		

25. DESCRIPTION OF REQUEST:

Increase Budget

The State Route 189 (SR 189): MP 0.00 to MP 3.75 in Nogales, AZ is recommending improvements along the existing corridor and at SR 189 and Interstate 19 (I-19) traffic interchange (TI).

This section provides background on the SR 189 study and justification for the requested budget increase.

This study started in January 2011 scoped for a design concept report (DCR) and environmental assessment (EA). The study identified several corridor options linking the Mariposa Port of Entry to I-19. Also, several ramp options were evaluated at the SR 189 and I-19 TI. In 2013, however, the project was identified as not fiscally constrained. As a result, the study transitioned from a decision document in the EA to a Planning and Environmental Linkages (PEL) document. Furthermore, additional effort in traffic operations modeling assessing the corridor alternatives and TI options were completed as part of the study.

This past summer of 2014, the State Transportation Board allocated funding in the (FY 2015-2019) Five-Year Transportation Facilities Construction Program for the environmental study and design. Also, planned funding for construction is identified in the development program FY 2020-2024. As a result the SR 189 study is now fiscally constrained and can advance with environmental clearance in developing the EA.

The justification for this budget increase is due to the additional effort in the traffic operations modeling for the alternatives linking the Mariposa Port of Entry to I-19 and the traffic interchange options at the SR 189 and I-19 TI. In addition, the budget increase funds the added scope of work to complete the environmental clearance in developing the environmental assessment.

Consultant: \$670,000 ICAP: \$70,000 Total: \$ 740,000 <u>27. CONCERNS OF THE PROJECT TEAM REGARDING THE REQUEST:</u>

28. OTHER ALTERNATIVES:

REQUESTED ACTIONS: Change in Scope. Request to be in PPAC Agenda for 3/4/2015. Change in Budget.

APPROVED/RECOMMENDED ACTIONS:

Item(s) Approved. Subject to PPAC Approval.



PRB Item #: 11 ARIZONA DEPARTMENT OF TRANSPORTATION INTERMODAL TRANSPORTATION DIVISION WEB PRB REQUEST FORM (version 3.0) 1. PRB MEETING DATE:02/17/2015 2. Phone Teleconference?No At Phone #: Video Teleconference?No Video Teleconference?No Click here to view all previous PRB Actions for this project						this project
GENERAL INFORMA	TION					
<u>3. Form Date:</u> 02/24/2015 <u>5. Form Created By:</u> Erica Eggen	<u>on:</u> 205 S	(602) 17th Ave, ,	712-7653 614E			
PROJECT INFORMA 6. Project Location / Nan BURNSIDE - FISH WASH	ne:		<u>7. Type of Work:</u> FENCE&CATTLEC PRES	GUARD&S	HOULDER WIDENI	NG&PAVE
<u>8. CPS Id:</u> <u>9. District</u> HR1L Holbrook	: <u>10. Route:</u> <u>11. Co</u> 264 Apacl	ounty: <u>12. Beo</u> he 441.1	<u>a MP:</u> <u>13. TRAC</u> H8246011		<u>14. Len (mi.):</u> 9.0	<u>15. Fed ID #:</u> HSIP264-A(211)T
PROJECT REQUEST	PROJECT REQUEST SUMMARY					
16. Original Program Bu	<u>dget (in \$000):</u>	<u>17. O</u>	riginal Program Item	# (Curren	t 5 Yr Program):	13516
18. Current Approved 18a. (+/-) Program Program Budget (in \$000): Request (in \$000) 1,101 1,00		<u>):</u>		18b. Total Program After Request (in 9 2,10	\$000) <u>:</u>	
19. Currently	Approved Budget Fundir	ng List:	19a. New /	Budget C	hange Request Fu	nding List:
<u>Amount (in \$000):</u> 632 <u>Comments:</u> FY11	<mark>Fund Item #:</mark> <u>Details:</u> FY:0	VARIOUS	<u>Amount (in \$000):</u> <u>Comments:</u>	1,000	Fund Item #: Details: FY:2015-ENGIN SUPPORT-Con	struction
Amount (in \$000): 94 Comments: FY12	<mark>Fund Item #:</mark> <u>Details:</u> FY:0	72812			Preparation: Te Engineering Gro	
Amount (in \$000): 375 Comments: FY13	<u>Fund Item #:</u> <u>Details:</u> FY:0	72813				

<u>20. JPA #s:</u>

CURRENTLY APPROVED SCHEDULE	CHANGE REQUEST / NEW PROJECT SCHEDULE
21. Current Fiscal Year: 16	21a. Request Fiscal Year to:
22. Current Bid Pkg Ready Date: 12/18/2015	22a. Request Bid Pkg Ready Date to:
23. Current Bid Adv Date: 12/28/2015	23a. Request Bid Adv Date to:
ADDITIONAL DETAILS	
24a. Scope Changed?No	24c. Work Type Changed?No
24b. Project Name/Location Changed?No	24d. What is the current Stage? Stage II
Have ENVIRONMENTAL Clearance?NO	Have MATERIALS Memo?NO
Have U&RR Clearance?NO	Have C&S Approval?NO
Have R/W Clearance?NO	Have CUSTOMIZED Schedule? YES
Scoping Document Completed?	

25. DESCRIPTION OF REQUEST:

Increase budget.

Project H8246 was established in 2011 as a 24.61 mile shoulder widening project on SR 264 from MP 441.19 to 465.80. Project H8246 has several subphases that have been combined into H824601D. TRACS No H8246 was used for the following expenditures during scoping.

\$ 243 K Consultant (Scoping document, stage II plans on SR 264 MP 441.19 to 465.8, traffic safety study, environmental SR 264 MP 441.19 to 465.8).
\$ 262 K Survey (SR 264 MP 441.19 to 465.8)
\$ 231 K ADOT (coordination, review, project administration and other activities)
\$ 736 K Total Expended

After the scoping work for project H8246 was complete, the corridor was divided into three separate projects:

1) Pavement preservation project H7863, SR 264 Cross Canyon to Summit was scoped under TRACS No H786301D. The scope from project H8246 (from MP 459.0 to 465.8) was added to this project and district minor work was also included. See PRB action for project H786301D on 3/9/2013 for more information. Development was completed in FY 2014.

2) Pavement preservation project H8133 Burnside to Cross Canyon was scoped under TRACS No H813301D. The scope of project H8246 (from MP 450.0 to 459.0) was added to project H8133. See PRB action for project H813301D on 3/19/2013 for more information. Bridge work (H8295) was also added to this project, see PRB action for project H813301D on 10/21/2014 for more information. Project H8133 has been advertised and development was completed in FY 2015.

3) Project H8246 SR 264 Burnside to Fish Wash from MP 441.19 to 450.0 will be developed in FY 2016 under TRACS No H824601D. The scope from SR 264 Burnside to Summit (Fence & Cattle Guard, CPS ID ED1M) from MP 441.19 to 450.0 was added to project H8246. See PRB action for project H824601D from 3/19/2013 for more information. Development will be completed in FY 2016.

Additional design budget needed for in house staff and consultants to develop the third segment.

\$ 386 K ADOT Staff (roadway design, pavement design report, C&S, drainage report, project coordination for clearances, review and project administration),

\$ 850 K Consultant (data recovery for 9 miles, environmental, utilities, geotechnical investigation, traffic design, roadside development)

\$ 128 K ICAP

\$ 1364 K Total Needed

Below summarizes the request to meet the budget needs:
\$ 364 K Available (including encumbered amount)
\$ 1364 K Needed
\$ 1000 K Requested
27. CONCERNS OF THE PROJECT TEAM REGARDING THE REQUEST:

28. OTHER ALTERNATIVES:

REQUESTED ACTIONS: Request to be in PPAC Agenda for 3/4/2015 . Change in Budget. APPROVED/RECOMMENDED ACTIONS:

Item(s) Approved. Subject to PPAC Approval.



PRB Item #: 08



ARIZONA DEPARTMENT OF TRANSPORTATION INTERMODAL TRANSPORTATION DIVISION WEB PRB REQUEST FORM (version 3.0)

1. PRB MEETING DATE:02/17/2015 At Phone #:

2. Phone Teleconference?No Video Teleconference?No

Click here to view all previous PRB Actions for this project

GENERAL INFORM	ATION					
<u>3. Form Date:</u> 02/25/2015 <u>5. Form Created By:</u> Brian Park	<u>4. Project Manager / Prese</u> Brian Park 9235 Proj Mgmt Grp-Cons [.]		ion: (602) 712-8987 205 S 17th Ave, 295, 614E			
PROJECT INFORMA 6. Project Location / Nai TANNER WASH BRIDGI	<u>ne:</u>		<u>7. Type of Work:</u> BRIDGE REPLACEI	MENT		
8. CPS Id: 9. District JW1M Holbrook	<u>:: 10. Route: 11. Cou</u> 40 Navajo	n <u>ty:</u> <u>12. Bec</u> 278.0	<u>13. TRACS</u> H863501C	#: <u>14. Len (</u> 1.0	(mi.): <u>15. Fed ID #:</u> BR 040-D(229)T	
PROJECT REQUES	SUMMARY					
16. Original Program Bu	<u>ıdget (in \$000):</u>	<u>17. Ori</u>	ginal Program Item #	(Current 5 Yr Program	<u>m):</u> 16116	
<u>18. Current Approved</u> Program Budget (in \$00 2,500		<u>a. (+/-) Progran</u> equest (in \$000) 600):		Program Budget_ est (in \$000): 3,100	
19. Currently	Approved Budget Funding	List:	19a. New / E	Budget Change Requ	est Funding List:	
<u>Amount (in \$000):</u> 2,5 <u>Comments:</u> BRIDGE REPLACEMEN REHABILITATION	Details:	WASH	<u>Amount (in \$000):</u> <u>Comments:</u>		<u>m #:</u> 72315 -CONTINGENCY-Pro st Adjustments	
<u>20. JPA #s:</u>						
	ITLY APPROVED SCHEDUL	E		EQUEST / NEW PRO	JECT SCHEDULE	
21. Current Fiscal Year			21a. Request Fiscal			
22. Current Bid Pkg Re 23. Current Bid Adv Da			22a. Request Bid Pkg 23a. Request Bid Ad		04/01/2015	
ADDITIONAL DETAILS						
ADDITIONAL DETAILS	24a. Scope Changed?No		24c. Wo	rk Type Changed?No)	
24b. Project Na	ame/Location Changed?No			the current Stage?Po		
	ONMENTAL Clearance?	\$		ATERIALS Memo?	-	
	Have U&RR Clearance?		Ha	ve C&S Approval?N	C	
	Have R/W Clearance?YES		Have CUSTC	MIZED Schedule?	ES	
Scoping	Document Completed?YES	6				

25. DESCRIPTION OF REQUEST:

Increase Construction Budget. Move from 3rd quarter to 4th quarter.

The PA estimate and the Stage 3 estimate were very similar in total dollar amount. However, as the project was further developed, the items listed below increased the cost estimate:

Traffic Control, Pavement Markings, and Erosion Control were estimated using a fixed percentage and were grossly underestimated. The Guardrail work was also underestimated.

Traffic Control (includes Pavement Markings) – \$230k

Erosion Control - \$60k

Guardrail, End Treatments, Etc. - \$15K

The AB thickness was increased due to a very low R-value of the existing soil for the temporary crossover detour. AB – \$35k

The AC quantity was originally the amount for the widening and the crossover detour. District requested that the mainline lanes be milled and replaced. The increase in AC is a result of this added work.

AC – \$50k

The mobilization cost increased as all the work and cost of the work was more reasonably quantified.

Mobilization – \$70k

Construction Engineering, Construction Contingency, and ICAP all increased since they are percentages of the above construction items.

CE, CC, & ICAP - \$140k

27. CONCERNS OF THE PROJECT TEAM REGARDING THE REQUEST:

28. OTHER ALTERNATIVES:

REQUESTED ACTIONS:	APPROVED/RECOMMENDED ACTIONS:		
Update/Establish Schedule. Change in Budget.	Item(s) Approved. Subject to PPAC Approval.	PRB APPROVED	

PRB Item #: 01	ARIZONA DEPARTMENT OF TRANSPORTATION INTERMODAL TRANSPORTATION DIVISION WEB PRB REQUEST FORM (version 3.0) 1. PRB MEETING DATE:02/24/2015 2. Phone Teleconference?No At Phone #: Video Teleconference?No <u>Click here to view all previous PRB Actions for this project</u>							
GENERAL INFORMA	TION							
<u>3. Form Date:</u> 02/25/2015 <u>5. Form Created By:</u> Kevin Robertson	 <u>4. Project Manager / Presenter Informatio</u> Kevin Robertson 9975 Materials Group-Cons Chrgs 			<u>on:</u> (602) 712-3131 <i>1221 N 21st Ave, , 068R</i>				
PROJECT INFORMATION6. Project Location / Name:RODEO GROUNDS - CARILLOPAVEMENT PRESERVATION (CHIP SEAL)								
8. CPS Id:9. DistrictVW1MGlobe	10. Route: 180	<u>11. County:</u> Apache	<u>12. Beg</u> 402.7	<u>1 MP:</u>	<u>13. TRAC</u> H8708010		<u>14. Len (mi.):</u> 4.3	<u>15. Fed ID #:</u> STP-180-C(205)T
PROJECT REQUEST	SUMMARY							
<u>16. Original Program Bu</u>	dget (in \$000):		<u> 17. Oric</u>	ginal Prog	ram Item #	# (Current 5	<u>; Yr Program):</u>	24015
<u>18. Current Approved</u> <u>Program Budget (in \$000</u> 475	0): Request (in \$000 210): After			. Total Program Budget er Request (in \$000): 685		
19. Currently Approved Budget Funding List: 19a. New / Budget Change Request Funding			iding List:					
<u>Amount (in \$000):</u> 475 <u>Comments:</u>				Amount (in \$000): 210 Fund Item #: 74815 Comments: Details: FY:2015-MINOR & FY:2015-MINOR & PREVENTATIVE PAVEM PRESERVATION-Minor PRESERVATION-Minor Preventative Pavement Preservation		R & E PAVEMENT N-Minor &		
I certify that I have verified AND received approval for ALL of the new Funding Sources listed above.								
<u>20. JPA #s:</u>								
CURREN	TLY APPROVED S	CHEDULE			CHANGE I	REQUEST /	NEW PROJECT S	CHEDULE
21. Current Fiscal Year				21a. Request Fiscal Year to:				
22. Current Bid Pkg Re	Ready Date: 02/23/2015 22a. Request Bid Pkg Ready Date to:							

21. Current Fiscal Year:	15	21a. Request Fiscal Year to:	
22. Current Bid Pkg Ready Date:	02/23/2015	22a. Request Bid Pkg Ready Date to:	
23. Current Bid Adv Date:	03/23/2015	23a. Request Bid Adv Date to:	04/01/2015
ADDITIONAL DETAILS			

24a. Scope Changed?No24c. Work Type Changed?No24b. Project Name/Location Changed?No24d. What is the current Stage?N/AHave ENVIRONMENTAL Clearance?YESHave MATERIALS Memo?YESHave U&RR Clearance?YESHave C&S Approval?YESHave R/W Clearance?YESHave C&S Approval?YESHave R/W Clearance?YESHave CUSTOMIZED Schedule?NAScoping Document Completed?NAFrame Completed?NA

25. DESCRIPTION OF REQUEST:

Increase budget Move project from 3rd to 4th quarter

26. JUSTIFICATION:

This project was originally scoped as a standard Double Application Chip Seal. During final design it was changed into a Hot Pre-Coated Asphalt Rubber Chip Seal. This is a much more durable surface coating in this snow removal area, but the material costs are greater. Quantity increases, additional mobilization costs and increased application rates added to the increase in cost. Traffic control and mobilization cost were also greater than originally estimated.

Increases are as follows:

 Materials
 \$120k

 Traffic Control
 \$50k

 Mobilization
 \$20k

 ICAP
 \$20k

 Total
 \$210k

 27. CONCERNS OF THE PROJECT TEAM REGARDING THE REQUEST:

28. OTHER ALTERNATIVES:

REQUESTED ACTIONS:

Update/Establish Schedule. Request to be in PPAC Agenda for 3/4/2015 . Change in Budget.

APPROVED/RECOMMENDED ACTIONS:

Item(s) Approved. Subject to PPAC Approval.



PRB Item #: 07 ARIZONA DEPARTMENT OF TRANSPORTATION INTERMODAL TRANSPORTATION DIVISION INTERMODAL TRANSPORTATION DIVISION WEB PRB REQUEST FORM (version 3.0) 1. PRB MEETING DATE:02/24/2015 1. PRB MEETING DATE:02/24/2015 2. Phone Teleconference?No Video Teleconference?No At Phone #: Video Teleconference?No Click here to view all previous PRB Actions for this project								
GENERAL INFORM	ATION							
<u>3. Form Date:</u> 02/25/2015 <u>5. Form Created By:</u> Michael Marietti	4. Project Manager / Presenter Information:Michael Marietti(602) 712-71099235 Proj Mgmt Grp-Const Chrgs205 S 17th Ave, 295, 614E							
PROJECT INFORMATION6. Project Location / Name:BLUE RIDGE ELEMENTARY SCHOOL SIDEWALKCONSTRUCT SIDEWALK IMPROVEMENTS								
8. CPS Id: 9. Distric ML1M Globe		11. County: Navajo	<u>12. Beg</u> 350.0	<u>a MP:</u>	<u>13. TRAC</u> H8378010		<u>14. Len (</u> 1 0.5	<u>mi.):</u> <u>15. Fed ID #:</u> 260-C(206)T
PROJECT REQUEST SUMMARY								
16. Original Program Budget (in \$000): 17. Original Program Item # (Current 5 Yr Program):								
18. Current Approved18a. (+/-) Program Budget18b. Total Program BudgetProgram Budget (in \$000):Request (in \$000):After Request (in \$000):0340340					est (in \$000):			
19. Currenti	y Approved Budget F	unding List:			19a. New /	Budget C	hange Reque	est Funding List:
<u>Amount (in \$000):</u> Comments:	<u>Fund Item</u> <u>Details:</u>	<u>#:</u>		<u>Amount</u> Commen	(<u>in \$000):</u> <u>ts:</u>	340		<u>n #:</u> 71615 TRANSPORTATION ATIVES-Projects of
								ity Local TA projects
I certify	hat I have verified	AND receive	d approv	al for Al	L of the r	new Fund	ing Sources	s listed above.
<u>20. JPA #s:</u>	11-187-I							
ALL of the JPA(s) be				ADOT w	ill advertise			es
	NTLY APPROVED SO	HEDULE		24 a. D			/ NEW PROJ	IECT SCHEDULE
21. Current Fiscal Yea 22. Current Bid Pkg F					<u>uest Fisca</u> uest Bid P		Date to:	03/01/2015
23. Current Bid Adv					uest Bid A			04/01/2015
ADDITIONAL DETAIL								
	24a. Scope Chang	ed?No			24c. W	ork Type (Changed?No	
24b. Project N	lame/Location Chang			2			nt Stage?Sta	
	RONMENTAL Clearar						.S Memo?YE	
	Have U&RR Clearar						Approval?YE	
	Have R/W Clearar				Have CUST	OMIZED S	Schedule?YE	S
<u>Scopin</u>	g Document Comple	ed ? YES						
25. DESCRIPTION OF Establish construction 26. JUSTIFICATION: This is a SRTS Transr	project.	t project from 2	2010. Roi	und 18. Th	ne original l	GA was for	r \$292 022 (\$	18.750 was

This is a SRTS Transportation Enhancement project from 2010, Round 18. The original IGA was for \$292,022 (\$18,750 was for scoping, \$51,063 was for design and environmental clearance documents, and \$226,209 for construction). ICAP was not included in cost estimate at time of submittal. The increase in the construction budget is due to some work items being overlooked/omitted and some items being underestimated. The current construction budget includes ICAP. An additional \$12K is included in the requested to cover ICAP on Development costs.

27. CONCERNS OF THE PROJECT TEAM REGARDING THE REQUEST:

REQUESTED ACTIONS:

Establish a New Project. Request to be in PPAC Agenda for 3/4/2015 .

APPROVED/RECOMMENDED ACTIONS:

Item(s) Approved. Subject to PPAC Approval.



PRB Item #		ARIZONA DEPARTMENT OF TRANSPORTATION INTERMODAL TRANSPORTATION DIVISION WEB PRB REQUEST FORM (version 3.0) 1. PRB MEETING DATE:02/10/2015 2. Phone Teleconference?No At Phone #: Video Teleconference?No Click here to view all previous PRB Actions for this project							
GENERAL	INFORMA	TION							
3. Form Date 03/04/2015 5. Form Crea Jeff Ross	-	<u>4. Project Mana</u> Giovanni Nabavi 0390 Facilities P		<u>Information</u>	<u>on:</u>	1655 V		712-7486 St, 125, 100F	
PROJECT	cation / Nam	<u>e:</u>			<u>7. Type o</u> REST AF		SERVATIO	N	
<u>8. CPS ld:</u> YB1K	<u>9. District:</u> Safford	<u>10. Route:</u> 10	<u>11. County:</u> Cochise	<u>12. Bec</u> 320.5		<u>13. TRAC</u> H8211010		<u>14. Len (mi.)</u> 0	<u>: 15. Fed ID #:</u> NH 010-F(208)T
PROJECT F	REQUEST	SUMMARY							
<u>16. Original P</u>	rogram Bud	lget (in \$000):		<u> 17. Ori</u>	ginal Prog	ram Item :	# (Current	<u>5 Yr Program):</u>	12115
<u>18. Current A</u> Program Bud		<u>):</u>		• <u>) Progran</u> t (in \$000) 3,80				18b. Total Prog After Request (3	
19	. Currently A	Approved Budget	Funding List:		1	9a. New	Budget C	hange Request	Funding List:
<u>Amount (in \$</u> Comments:	<u>000):</u>	<u>Fund Ite</u> Details:	<u>m #:</u>		<u>Amount (i</u> <u>Comment</u> :		3,800	<mark>Fund Item #</mark> <u>Details:</u> FY:2015-CO gram Cost A	- NTINGENCY-Pro
<u>20. JPA #s:</u>									
			SCHEDULE					/ NEW PROJEC	
21. Current	<u>Fiscal Year:</u> Bid Pkg Rea				21a. Requ 22a. Requ		l <u>l Year to:</u> kg Ready l	Date to:	2015 05/01/2015
	Bid Adv Dat						dv Date to		06/01/2015
ADDITIONA	L DETAILS								

ADDITIONAL DETAILS

24a. Scope Changed?No	24c. Work Type Changed?No
24b. Project Name/Location Changed?No	24d. What is the current Stage? Stage IV
Have ENVIRONMENTAL Clearance?YES	Have MATERIALS Memo?YES
Have U&RR Clearance?YES	Have C&S Approval?NO
Have R/W Clearance?NO	Have CUSTOMIZED Schedule?YES
Scoping Document Completed?NO	

25. DESCRIPTION OF REQUEST:

Establish construction project.

26. JUSTIFICATION:

This project was originally funded as line item #12115 in the 5 year program but was shelved due to funding constraints in order to fund the Intermountain West Corridor Study project. This request is to establish this project for advertisement this fiscal year with funds from 72315.

Budget request includes ICAP. 27. CONCERNS OF THE PROJECT TEAM REGARDING THE REQUEST:

28. OTHER ALTERNATIVES:

REQUESTED ACTIONS:

Establish a New Project. Request to be in PPAC Agenda for 3/4/2015 .

APPROVED/RECOMMENDED ACTIONS:

Item(s) Approved. Subject to PPAC Approval.



PRB Item #: 01	ARIZONA DEPAR INTERMODAL WEB PRB RI 1. PRB MEE 2. Phone Teleconference?No Video Teleconference?No	TRANS EQUES [®] ETING DA	PORTAT T FORM (ATE:02/17/2 At Phone #	ION DIVISION version 3.0) 1015		<u>s for this project</u>
GENERAL INFORMA	TION					
<u>3. Form Date:</u> 02/24/2015 <u>5. Form Created By:</u> Jason Pike	4. Project Manager / Presenter Information:Jason Pike(602) 712-71499440 Utility/Rr Engineering Sect205 S 17th Ave, 357, 618E					
PROJECT INFORMATION7. Type of Work:6. Project Location / Name:7. Type of Work:RR Crossing DOT 874-879B on SR177 MP152, Near KelvinDesign Rail-Safety, Crossing Surface and Signal						
8. CPS Id:9. District:KZ1NGlobe	10. Route:11. County:SR177Pinal	<u>12. Beg</u> 152		<u>3. TRACS #:</u> l879701D	<u>14. Len (mi</u> 0.1	.): <u>15. Fed ID #:</u> 999-A(467)T
PROJECT REQUEST SUMMARY						
16. Original Program Budget (in \$000): 17. Original Program Item # (Current 5 Yr Program):						
<u>18. Current Approved</u> Program Budget (in \$000 0			<u>n Budget</u> :		<u>18b. Total Pro</u> After Request	
19. Currently /	Approved Budget Funding List:		19	9a. New / Budget (Change Reques	t Funding List:
<u>Amount (in \$000):</u> Comments:	<u>Fund Item #:</u> <u>Details:</u>		Amount (in Comments PRELIMINA ENGINEER AND ADOT	RY ING RR DESIGN	Fund Item Details: FY:2015-R/ CROSSINC	
<mark>I certify th</mark> a 20. JPA #s:	at I have verified AND received	l approv	al for ALL	of the new Fun	ding Sources I	isted above.
CURREN 21. Current Fiscal Year: 22. Current Bid Pkg Rea 23. Current Bid Adv Dat	ady Date:		21a. Reque 22a. Reque	HANGE REQUES est Fiscal Year to: est Bid Pkg Ready est Bid Adv Date t	/ Date to:	CT SCHEDULE 2015 TBD TBD
ADDITIONAL DETAILS				A. 14. · -		
Have ENVIRO	24a. Scope Changed?No me/Location Changed?No DNMENTAL Clearance?NO Have U&RR Clearance?NO Have R/W Clearance?NO Document Completed?NO			24c. Work Type I. What is the curr Have MATERIA Have C&S ve CUSTOMIZED	rent Stage?N/A LS Memo?NO Approval?NO	
25. DESCRIPTION OF R Establish a new project.			1			

26. JUSTIFICATION:

Preliminary Engineering request for railroad design of signal and surface and ADOT staff time. Globe district intends to develop a project to improve vertical curve at SR 177 & RR. This crossing and the road approach receive regular complaints from drivers. Rail-Safety project on the 2013 Array.

Staff - \$8,000 Env - \$10,000 RR Agreement - \$10,000 ICAP - \$3000 27. CONCERNS OF THE PROJECT TEAM REGARDING THE REQUEST:

REQUESTED ACTIONS:	APPROVED/RECOMMENDED ACTIONS:
Establish a New Project. Request to be in PPAC Agenda for 3/4/2015.	Item(s) Approved. Subject to PPAC Approval.



PRB Item #: 02	ARIZONA DEPARTMENT OF TRANSPORTATION INTERMODAL TRANSPORTATION DIVISION WEB PRB REQUEST FORM (version 3.0) 1. PRB MEETING DATE:02/17/2015 2. Phone Teleconference?No At Phone #: Video Teleconference?No <u>Click here to view all previous PRB Actions for this project</u>						
GENERAL INFORMA	TION						
<u>3. Form Date:</u> 02/24/2015 <u>5. Form Created By:</u> Jason Pike	4. Project Manager / Presenter Information:Jason Pike(602) 712-71499440 Utility/Rr Engineering Sect205 S 17th Ave, 357, 618E						
PROJECT INFORMATION6. Project Location / Name:RR Crossing 741-866G, SR75 in Duncan7. Type of Work:Design Crossing Surface and Signal							
8. CPS Id:9. District:LA1NSafford	10. Route:11. County:SR75Greenlee	12. Beg MP: 13. TRACS #: 14. Len (mi.): 15. Fed ID #: 379 H879801D 0.1 075-A(203)T					
PROJECT REQUEST SUMMARY							
16. Original Program Budget (in \$000): 17. Original Program Item # (Current 5 Yr Program):							
18. Current Approved18a. (+/-) Program Budget18b. Total Program BudgetProgram Budget (in \$000):Request (in \$000):After Request (in \$000):03131							
19. Currently A	Approved Budget Funding List:	19a. New / Budget Change Request Funding List:					
Amount (in \$000): Comments:	<u>Fund Item #:</u> <u>Details:</u>	Amount (in \$000): 31 Fund Item #: 72615 Comments: Details: PRELIMINARY FY:2015-RAILWAY HIGHWAY ENGINEERING FOR RR CROSSING-Safety DESIGN AND ADOT STAFF Details is in the new Funding Sources listed above.					
20. JPA #s:		a approval for ALL of the new randing obdices listed above.					
CURREN 21. Current Fiscal Year: 22. Current Bid Pkg Rea 23. Current Bid Adv Dat	ady Date:	CHANGE REQUEST / NEW PROJECT SCHEDULE21a. Request Fiscal Year to:201522a. Request Bid Pkg Ready Date to:23a. Request Bid Adv Date to:					
ADDITIONAL DETAILS	ADDITIONAL DETAILS						
	24a. Scope Changed?No ne/Location Changed?No NMENTAL Clearance?NO	24c. Work Type Changed?No 24d. What is the current Stage?N/A Have MATERIALS Memo?NO					
<u> </u>	lave U&RR Clearance?NO Have R/W Clearance?NO Document Completed?NO	Have C&S Approval?NO Have CUSTOMIZED Schedule?NO					
25. DESCRIPTION OF R Establish a new project. 26. JUSTIFICATION:	EQUEST:						

Preliminary Engineering request for railroad design of signal and surface and ADOT staff time. Joint project with H8152 pavement preservation project. Rail-Safety project on the 2013 Array.

Staff - \$8000 Env - \$10,000 RR Agreement - \$10,000 ICAP - \$3000 27. CONCERNS OF THE PROJECT TEAM REGARDING THE REQUEST:

REQUESTED ACTIONS:	APPROVED/RECOMMENDED ACTIONS:
Establish a New Project. Request to be in PPAC Agenda for 3/4/2015.	Item(s) Approved. Subject to PPAC Approval.



PRB Item #: 05 ARIZONA DEPARTMENT OF TRANSPORTATION INTERMODAL TRANSPORTATION DIVISION WEB PRB REQUEST FORM (version 3.0) 1. PRB MEETING DATE:02/17/2015 2. Phone Teleconference?No At Phone #: Video Teleconference?No Video Teleconference?No Click here to view all previous PRB Actions for this project							
GENERAL INFORM	ATION						
3. Form Date:4. Project Manager / Presenter Information:02/25/2015Rashid Haque(602) 712-73525. Form Created By:9235 Proj Mgmt Grp-Const Chrgs205 S 17th Ave, 295, 614ERashid HaqueRashid Haque205 S 17th Ave, 295, 614E							
PROJECT INFORMATION 6. Project Location / Name: KINGMAN WASH TI CATTLEGUARDS 7. Type of Work: ENHANCE WILDLIFE EXCLUSION							
8. CPS Id: 9. Distric WX1L Kingman		<u>12. Beg MP:</u> 1.95	<u>13. TRACS #:</u> H850001C	<u>14. Len (mi.):</u> 0.2	<u>15. Fed ID #:</u> 093-A(204)T		
16. Original Program B 18. Current Approved	Program Budget (in \$000): After Request (in \$000): After Request (in \$000):						
19. Currently	Approved Budget Funding List:		19a. New / Budget C	Change Request Fu	nding List:		
<u>Amount (in \$000):</u> <u>Comments:</u>	<u>Fund Item #:</u> <u>Details:</u>	Amount Comme	<u>(in \$000):</u> 250 <u>nts:</u>	<mark>Fund Item #:</mark> <u>Details:</u> FY:2015-ENVIF STEWARDSHII al			
Amount (in \$000): 30 Fund Item #: 79715 Comments: Details: FY:2015-ROADSIDE IMPROVEMENTS-Cattle Guard, Minor Drainage, Fencing							
l certify t <u>20. JPA #s:</u>	I certify that I have verified AND received approval for ALL of the new Funding Sources listed above.						
CURRE 21. Current Fiscal Yea 22. Current Bid Pkg R 23. Current Bid Adv D	eady Date:	<mark>22a. Re</mark>	CHANGE REQUEST quest Fiscal Year to: quest Bid Pkg Ready quest Bid Adv Date to	15 Date to: 04/			

ADDITIONAL DETAILS

24a. Scope Changed?No	24c. Work Type Changed?No
24b. Project Name/Location Changed?No	24d. What is the current Stage? Stage III
Have ENVIRONMENTAL Clearance?NO	Have MATERIALS Memo?NO
Have U&RR Clearance?NO	Have C&S Approval?NO
Have R/W Clearance?YES	Have CUSTOMIZED Schedule?YES
Scoping Document Completed?NA	

25. DESCRIPTION OF REQUEST: Establish new construction project

26. JUSTIFICATION:

Existing single-wide cattleguards at the Kingman Wash TI are failing to prevent bighorn sheep from entering US93 and causing collisions. This project will install an additional line of cattleguards(parallel) on all of the four ramps to mitigate bighorn sheep access at the Kingman Wash TI.

Budget request includes ICAP. 27. CONCERNS OF THE PROJECT TEAM REGARDING THE REQUEST:

28. OTHER ALTERNATIVES:

REQUESTED ACTIONS:

APPROVED/RECOMMENDED ACTIONS:

Establish a New Project. Request to be in PPAC Agenda for 3/4/2015 . Item(s) Approved. Subject to PPAC Approval.



PRB	Item	#:	03



ARIZONA DEPARTMENT OF TRANSPORTATION INTERMODAL TRANSPORTATION DIVISION WEB PRB REQUEST FORM (version 3.0)

1. PRB MEETING DATE:02/24/20152. Phone Teleconference?NoAt Phone #:

Video Teleconference?No

Click here to view all previous PRB Actions for this project

GENERAL INFORM							
3. Form Date: 03/04/2015 5. Form Created By: Jeffrey Miles	<u>4. Project Mana</u> Jeffrey Miles	ger / Presenter Grp-Const Chrg			(602 5 S 17th Ave,	2) 712-8336 295, 614E	
PROJECT INFORMATION6. Project Location / Name:EAST OF QUEEN CREEK TUNNELCREEK TUNNELROCKFALL MITIGATION							
8. CPS Id:9. DistriZA1LGlobe	<u>ct:</u> <u>10. Route:</u> 60	<u>11. County:</u> Pinal	<u>12. Beg I</u> 228.8	<u>MP:</u> <u>13. TF</u> H8558	RACS #: 301C	<u>14. Len (mi.):</u> 0.6	<u>15. Fed ID #:</u> FA 060-D(215)T
PROJECT REQUES	T SUMMARY						
16. Original Program E	udget (in \$000):		<u> 17. Origi</u>	nal Program Ite	em # (Curren	t 5 Yr Program):	16515
18. Current Approved Program Budget (in \$0 0	<u>00):</u>		•) Program t (in \$000): 1,300	<u>Budget</u>		<u>18b. Total Progra After Request (ir</u> 1,3	<u>1 \$000):</u>
19. Currently Approved Budget Funding List: 19a. New / Budget Change Request Funding List:							
<u>Amount (in \$000):</u> <u>Comments:</u>	<u>Fund Ite</u> Details:	<u>m #:</u>		<u>mount (in \$000</u> omments:)): 1,300	<mark>Fund Item #:</mark> <u>Details:</u> FY:2015-CON gram Cost Adj	72315 TINGENCY-Pro ustments
<u>20. JPA #s:</u>							
CURRE 21. Current Fiscal Ye 22. Current Bid Pkg F 23. Current Bid Adv I	Ready Date:	SCHEDULE	2	CHAN 1a. Request Fi 2a. Request B 3a. Request B	scal Year to: id Pkg Ready	v Date to: 03	SCHEDULE 015 //01/2015 //01/2015
ADDITIONAL DETAIL	S						
	24a. Scope Cha					Changed?No	
	lame/Location Cha					ent Stage?Stage I	/
Have ENVI	RONMENTAL Clear Have U&RR Clear			Ha		LS Memo?YES	
	Have D&RR Clear			Have C		Approval?YES Schedule?YES	
Scopir	g Document Comp			11440 0		<u>Contract</u> - EC	
25. DESCRIPTION OF							
Establish project	NEQUEUL.						

Establish project.

26. JUSTIFICATION:

This project was originally funded as line item #16515 in the 5 year program but was shelved due to funding constraints in order to fund the Intermountain West Corridor Study project. This request is to establish this project for advertisement this fiscal year with funds from 72315.

27. CONCERNS OF THE PROJECT TEAM REGARDING THE REQUEST:

28. OTHER ALTERNATIVES:

REQUESTED ACTIONS:	APPROVED/RECOMMENDED ACTIONS:	
Establish a New Project.	Item(s) Approved. Subject to PPAC Approval.	PRB APPROVEI
Request to be in PPAC Agenda for 3/4/2015 .		

PRB Item #:	06
ADOT	

___.

ARIZONA DEPARTMENT OF TRANSPORTATION INTERMODAL TRANSPORTATION DIVISION WEB PRB REQUEST FORM (version 3.0)

1. PRB MEETING DATE:02/24/2015 2. Phone Teleconference?No At Phone #:

Video Teleconference?No

Click here to view all previous PRB Actions for this project

INFORMATION

GENERAL INFORM	ATION								
3. Form Date: 02/25/20154. Project Manager / Presenter Information Farzana Yasmin5. Form Created By: Farzana Yasmin9064 Its Constr Coord			on: (602) 712-8328 2302 W Durango St, , PM02						
PROJECT INFORM 6. Project Location / National VARIOUS LOCATIONS	ame:	/IDE		<u>7. Type of Work:</u> MAG REGION PA	D REPLACE	MENT			
8. CPS Id:9. DistricHM1NPhoenix	<u>:t:</u> <u>10. Route:</u> 888	<u>11. County:</u> Statewide	<u>12. Beg</u> 0.0	MP: 13. TRAC H880901		<u>14. Len (mi.):</u> 0	<u>15. Fed ID #:</u> 888-A(225)T		
PROJECT REQUES	T SUMMARY								
16. Original Program B	<u>udget (in \$000):</u>		<u>17. Orig</u>	ginal Program Item	# (Current 5	<u>Yr Program):</u>			
18. Current Approved Program Budget (in \$0 0	18. Current Approved18a. (+/-) ProgramProgram Budget (in \$000):Request (in \$000)): After Request (in \$000):					
19. Currently Approved Budget Funding List: 19a. New / Budget Change Request Funding List:						ding List:			
<u>Amount (in \$000):</u> <u>Comments:</u>	<u>Fund Ite</u> Details:	<u>m #:</u>		<u>Amount (in \$000):</u> <u>Comments:</u>	395	Details: FY:2015-FMS REHABILITATIC	•		
I certify t 20. JPA #s:	hat I have verifie	d AND received	d approv	al for ALL of the i	new Fundin	Construct FMS F Ig Sources listed			
CURRE	NTLY APPROVED	SCHEDULE		CHANGE	REQUEST /	NEW PROJECT S	CHEDULE		
21. Current Fiscal Ye				<u>21a. Request Fisca</u>		15			
22. Current Bid Pkg F					22a. Request Bid Pkg Ready Date to:				
23. Current Bid Adv I	late:			23a. Request Bid A	dv Date to:				
ADDITIONAL DETAIL	-								
24a. Scope Changed?No					ork Type Ch				
24b. Project Name/Location Changed?No				s the current MATERIALS	t Stage? Pre Stage	11			
Have ENVIRONMENTAL Clearance?NO Have U&RR Clearance?NO				MATERIALS lave C&S Ap					
Have U&RR Clearance (NO Have R/W Clearance?NO				COMIZED Sc					
Scopin	g Document Comp								
25. DESCRIPTION OF Establish a new project	REQUEST:			1					

26. JUSTIFICATION:

The intent of this project is to replace 86 Passive Acoustic Detectors throughout the MAG region with in-pavement induction loops.

The Passive Acoustic Detectors (PAD) do not provide reliable data. ITS maintenance tried for several years to calibrate the PADs to make them work. But the PADs never provided consistent reliable data.

Consultant \$300K Staff \$57K ICAP \$38K

Total \$395K

27. CONCERNS OF THE PROJECT TEAM REGARDING THE REQUEST:

None 28. OTHER ALTERNATIVES:

Other wireless systems were considered but seems like all of them have reliability issues.

REQUESTED ACTIONS:	APPROVED/RECOMMENDED ACTIONS:	
Establish a New Project. Request to be in PPAC Agenda for 3/4/2015.	Item(s) Approved. Subject to PPAC Approval.	PRB APPROVED

ARIZONA DEPARTMENT OF TRANSPORTATION MPD - Aeronautics Group

Project Committee Recommendations

AIRPORT:PHOENIX DEER VALLEYImage: New ProjectSPONSOR:CITY OF PHOENIXImage: CITY OF PHOENIXCATEGORY:RelieverImage: Changed ProjectPROJECT NUMBER:5F3KImage: Changed ProjectAIP NUMBER:3-04-0028-034-2014Image: Changed ProjectDATE:February 6, 2015Image: Changed Project

Current Program Description	Fiscal Year	State Share	Sponsor Share	FAA Share	Total Amount	Priority Number	
Construct Taxiway [Taxiway A6 and A8 Connectors].	2015	\$68,125.00	\$68,125.00	\$1,387,800.00	\$1,524,050.00	131	
Revised Program Description	Fiscal Year	State Share	Sponsor Share	FAA Share	Total Amount	Priority Number	
Justification For Recommendation: Sponsor request state match to AIP 3-04-0028-034-2014.							

Source of Funds:	2015 - Federal Programs (State Match)						
Original Set-Aside	Amount committed to date	Present Balance	Balance if Approved				
\$4,941,950	\$1,010,574	\$3,931,376	\$3,863,251				

Aeronautics Project Development Committee Recommends to PPAC:							
Aeronautics Representative:	Approval] Disapproval	Date:	February 6, 2015			
Priority Planning Committee Rec	ommends to Trar	sportation Board:					
[]	Approval [] Disapproval	Date:	March 4, 2015			
State Transportation Board Action:							
N []	Approval [] Disapproval	Date:	March 20, 2015			

STATE ENGINEER'S REPORT February 2015

The Status of Projects Under Construction report for February 2015 shows 123 projects under construction valued at \$779,033,244.08. The transportation board awarded 11 projects during February valued at approximately \$19,085,488.55 million.

During February the Department finalized 10 projects valued at \$17,796,122.99. Projects where the final cost exceeded the contractors bid amount by more than 5% are detailed in your board package.

Year to date we have finalized 75 projects. The total cost of these 75 projects has exceeded the contractors bid amount by 4.6%. Deducting incentive/bonus payments, revisions, omissions and additional work paid for by others, fiscal year to date reduces this percentage 4.5%.

MONTHLY CONSTRUCTION REPORT

Feb-15

PROJECTS UNDER CONSTRUCTION	123
MONETARY VALUE OF CONTRACTS	\$799,033,244.08
PAYMENTS MADE TO DATE	\$434,534,097.92
INTERSTATE	24
PRIMARY	57
LOCAL GOVERNMENT	38
NON-FEDERAL AID	4
OTHER	0
CONTRACTS EXECUTED IN FEBRUARY 2015	6
MONETARY AMOUNT OF CONTRACTS EXECUTED	\$17,434,043.04

FIELD REPORTS SECTION

EXT. 7301

Arizona Department of Transportation Field Reports Section Completed Contracts Fiscal Year 2015 February, 2015

Project Number	Location District	State Estimate	Contractor	Bid Amount	Final Cost	Monetary	Percent
087 - D-(203)A	MP 346 TO MP 364					····	
H765601C	Holbrook District						
Working Days: 120 Days Used: 103							
		6,703,113.25	FISHER SAND & GRAVEL CO. DBA SOUTHWEST ASPHALT PAVING	Low Bid = \$5,555,555.55	(\$1,147,557.70) or 17.12% under State Estimate \$5,405,436.66	(\$150,118.89)	-2.7 %
STP-264A(215)T H812001C	STEAMBOAT - BURNSIDE Holbrook District						
Working Days: 200 Days Used: 178							
			SUNLAND, INC. ASPHALT &	Low Bid =	(\$452,406.50) or 8.17% under State Estimate		
		5,534,224.00	SEAL COATING	\$5,081,817.50	\$5,389,858.18	\$308,040.68	6.1 %
CHN-0-(208)T SS71201C Working Days: 293 = 1 Days Used: 291	SR 101L AT GALVESTON Phoenix District 235 + 58						
			AMES CONSTRUCTION, INC.	Low Bid =	\$918,077.79 or 34.53% over State Estimate		
		2,658,971.00		\$3,577,048.79		\$240,261.09	6.7 %
060-E-(210)T HX23901C	US-60 & 9TH PLACE, SHOW LOW Globe District						
Working Days: 90 Days Used: 89							
			AJP ELECTRIC, INC.	Low Bid =	\$11,860.95 or 3.94% over State Estimate		
		300,891.80		\$312,752.75	\$322,934.32	\$10,181.57	3.3 %

Arizona Department of Transportation Field Reports Section Completed Contracts Fiscal Year 2015 February, 2015

Project Number	Location District	State Estimate	Contractor	Bid Amount	Final Cost	Monetary	Percent
WIL-0-(201)T SF00201C	WILLIAMS ELEMENTARY Flagstaff District						
Working Days: 75 Days Used: 71	Flagstan District						
			K.A.Z. CONSTRUCTION, INC.	Low Bid =	\$14,087.15 or 14.39% over State Estimate		
		97,912.85	-	\$112,000.00		\$6,089.26	5.4 %
068-A-(204)T	MP 14 TO VERDE RD.						
H864701C	Kingman District						
Working Days: 48 = 45 Days Used: 47							
			SUNLAND, INC. ASPHALT &	Low Bid =	(\$34,263.90) or 4.04% under State Estimate		
		847,863.90	SEAL COATING	\$813,600.00		\$24,231.51	3.0 %
SVS-0-(214)T	VARIOUS						
SH60501C	Safford District						
Working Days: 20 Days Used: 6							
			TLL ELECTRIC, INC.	Low Bid =	(\$41,581.80) or 55.57% under State Estimate		
		74,830.00		\$33,248.20	\$28,443.84	(\$4,804.36)	-14.4 %
MAR-0-(202)T SF03201C	BOWLIN HONEYCUTT, EL Tucson District						
Working Days: 20 Days Used: 15							
			C S CONSTRUCTION, INC.	Low Bid =	(\$12,494.00) or 16.84% under State Estimate		
		74,184.00		\$61,690.00	\$62,293.00	\$603.00	1.0 %
387-A-(201)1 H810901C	JCT SR 84/SR 287 - SANTA CRUZ						
Working Days: 120 Days Used: 115	Tueson District						

Arizona Department of Transportation Field Reports Section Completed Contracts Fiscal Year 2015 February, 2015

Project Number	Location District	State Estimate	Contractor	Bid Amount	Final Cost	Monetary	Percent
387-A-(202)T H855501C	SR 387 AT SAN CARLOS TRAIL Tucson District						N999999
Working Days: 12 Days Used:	0 115						
		1,755,755.00	J. BANICKI CONSTRUCTION, INC.	Low Bid = \$1,844,392.05	\$88,637.05 or 5.05% over State Estimate \$1,813,926.34	(\$30,465.71)	-1.7 %

Completed Contracts (FiscalYear 2015)

February, 2015

Totals	<u>No. of Contracts</u>	<u>State Estimate</u>	<u>Bid Amount</u>	<u>Final Cost</u>
# of Projects: 10	9	\$18,047,745.80	\$17,392,104.84	\$17,796,122.99
		<u>Monetary</u> (\$655,640.96)		<u>Monetary</u> \$404,018.15

Accumulation to Date (FiscalYear 2015 ONLY)

	Accumulative				
No. of Contracts	State Estimate	Bid Amount	Final Cost	Monetary	Percent
65	\$540,066,193.07	\$518,781,273.01	\$542,600,221.79	\$23,818,948.78	4.6%

Prepared By:

Checked By:

win

Lenvie Hickson, Manager Field Reports Unit, X7301

Yvonne Navarro Field Reports Unit, X6849

	FINAL COST VS BID ADJUSTED													
			<u> </u>		FI	SC	AL YEAR 201	5						
:														
					JUSTMENTS F					~				
	<u>CUMULATIVE</u>		REVISIONS/		NCENTIVE/	<u>A</u>	DD'L WORK PD	<u>C</u>	UMULATIVE	<u>cu</u>	MULATIVE BID	-	ADJUSTED	
MONTH	FINAL COST		ISSIONS #4 & #5	BC	<u>DNUS #7</u>		OTHERS #3		<u>ADJ</u>		AMOUNT	<u> </u>	INAL COST	ADJ CUM
			00.400		00.001	n		\$	188,499	¢	40,648,158	\$	39,973,081	-1.7%
Jul-14			92,438	\$	96,061	·	(97,306)		8,024,772	\$ \$	63,040,780	ې \$	54,673,757	-13.3%
Aug-14			7,105,120 255,118	\$ \$	1,016,958 88,171	\$ \$	(97,300)	ֆ \$	343,289	ֆ \$	279,113,819	\$	292,894,291	4.9%
Sep-14 Oct-14			2,748,864	ֆ \$	927,789	ب \$	56,686	ւթ \$	3,733,339	\$ \$	451,673,571	₽ \$	470,926,071	4.3%
Nov-14			105,923	\$	(1,827)			\$	104,096	\$	455,860,722	\$	478,563,927	5.0%
Dec-14	<u> </u>		463,715	Ψ \$	876,159	\$	280,832	\$	1,620,706	\$	493,756,102	\$	515,446,272	4.4%
Jan-15			212,631	\$	(11,080)	· · .		\$	201,551	\$	501,389,168	\$	524,602,548	4.6%
Feb-15			166,678	\$	383,079	\$	6,871	\$	556,628	\$	518,781,273	\$	542,043,594	4.5%
Mar-15	Ψ 0+2,000,222	_	100,070	*		–						,		
Apr-15														
May-15														
Jun-15														
		_												
		\$	11,150,487	\$	3,375,310	\$	247,083	\$	14,772,880					
						-								
						-								·
G:\F_rpts	NBoard Report F	15												
	loop Lister												·	
	Jason Hafner Barb Domke at y					-								
e-mail to	baib Dollike at y	ear er	iu	<u> </u>				<u> </u>		L	••••		-2	

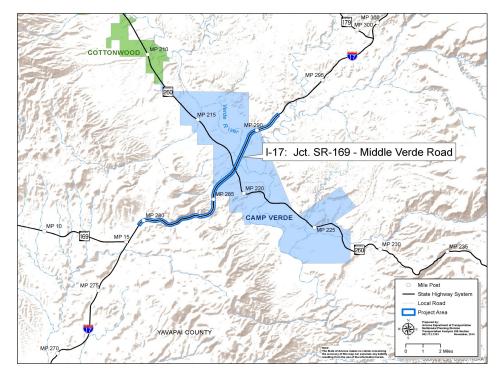
CONTRACTS

CONTRACTS: (Action As Noted)

Federal-Aid ("A" "B" "T" "D") projects do not need FHWA concurrence, but must comply with DBE regulations; other projects are subject to FHWA and/or local government concurrence and compliance with DBE regulations.

*ITEM 11a: BOARD DISTRICT NO.: 6 BIDS OPENED: February 27, 2015 HIGHWAY: CORDES JCT-FLAGSTAFF HIGHWAY (I-17) SECTION: SR 169-MIDDLE VERDE TI COUNTY: YAVAPAI ROUTE NO.: I - 10 PROJECT : TRACS: IM-017-B(225)T : 017 YV 279 H860601C FUNDING: 94% FEDS 6% LOCAL (Coconino County) LOW BIDDER: FANN CONTRACTING, INC. LOW BID AMOUNT: \$7,541,749.83 STATE ESTIMATE: \$ 9,309,632.52 \$ UNDER ESTIMATE: (\$ 1,767,882.69) % UNDER ESTIMATE: (19.0%) PROJECT DBE GOAL: 6.25% BIDDER DBE PLEDGE: 6.30% NO. BIDDERS: 4

RECOMMENDATION: AWARD



Page 192

*ITEM 11b: BOARD DISTRICT NO.: 5

BIDS OPENED: February 27, 2015

HIGHWAY: FLAGSTAFF-CAMERON HIGHWAY (US 89)

SECTION: COPELAND LANE TO BRANDIS WAY

COUNTY: COCONINO

ROUTE NO.: US - 89

PROJECT : TRACS: ER-CCN-0(215)T : 089 CN 425 SE54901C

FUNDING: 90% FEDS 10% LOCAL

LOW BIDDER: RUMMEL CONSTRUCTION, INC.

LOW BID AMOUNT: \$3,150,000.00

STATE ESTIMATE: \$5,765,613.40

\$ UNDER ESTIMATE: (\$ 2,615,613.40)

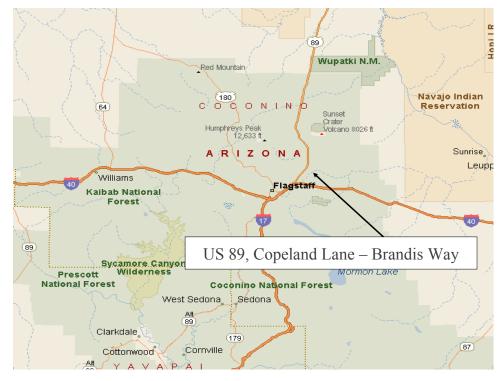
% UNDER ESTIMATE: (45.4%)

PROJECT DBE GOAL: 11.50%

BIDDER DBE PLEDGE: 11.61%

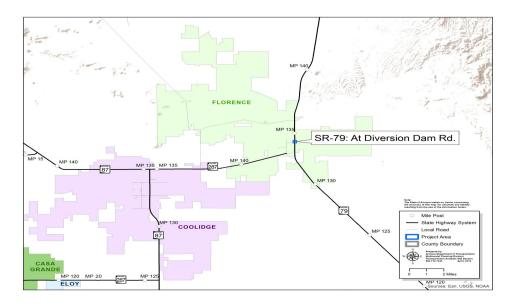
NO. BIDDERS: 10

RECOMMENDATION: AWARD



BOARD DISTRICT NO.: 4 *ITEM 11c: BIDS OPENED: January 30, 2015 HIGHWAY: ORACLE JCT - FLORENCE HWY SR 79 SECTION: AT DIVERSION DAM RD COUNTY: PINAL ROUTE NO.: SR 79 PROJECT : TRACS: STP-079-A(208)T : 079 PN 134 HX24301C FUNDING: 94% FEDS 6% STATE LOW BIDDER: AJP ELECTRIC, INC. LOW BID AMOUNT: \$214,974.50 STATE ESTIMATE: \$ 211,227.60 \$ OVER ESTIMATE: \$ 3,746.90 % OVER ESTIMATE: 1.8% PROJECT DBE GOAL: 4.40% BIDDER DBE PLEDGE: 4.41% NO. BIDDERS: 5 RECOMMENDATION: REJECT ALL BIDS

COMMENTS: For the past year or so, the Department has been working with Town of Florence staff to develop a project for installation of a traffic signal at the intersection of SR79 and Diversion Dam road. As the ADOT project was being developed, the Town of Florence was developing a parallel project to make necessary roadway improvements to Diversion Dam road. The towns' project was to include utility relocations that are required to be completed prior to the signal installation. Utilities have not been relocated. The Tucson District will continue to coordinate with the Town and the project will be re-advertised when the utilities have been relocated.



ARIZONA DEPARTMENT OF TRANSPORTATION INTERMODAL TRANSPORTATION DIVISION CONTRACTS AND SPECIFICATIONS SECTION

BID RESULTS

Completion Date:

40 Working Days

The proposed work is located in La Paz County on I-10, just east of California Border. The project begins at milepost 0.01 and extends easterly to milepost 0.124. The work consists of constructing asphaltic concrete shared-use pathway, placing rock mulch and granite mulch, installing chain link fence and cable barrier, and other miscellaneous work.

Bid Opening Date : 2/6/2015, Prequalification Required, Engineer Specialist : Shah Manish

	Project No.	Highway Termini	Location	Item
010 LA	000 H798701C 010-A-(206)T	EHRENBERG - PHOENIX HIGHWAY (I-10)	I-10 (NORTH SIDE), MP 0.01-0.1 Yuma District	35514
Rank	Bid Amount	Contractor Name	Address of Contractor	
	\$243,755.00	DEPARTMENT		
1	\$258,666.00	FNF CONSTRUCTION, INC.	115 S. 48TH ST TEMPE, AZ 85281	
2	\$312,000.00	K.A.Z. CONSTRUCTION, INC.	1138 S. SANTA RITA AVENUE TUCSON, AZ 85719	

Apparent Low Bidder is 6.1% Over Department Estimate (Difference = \$14,911.00)

ARIZONA DEPARTMENT OF TRANSPORTATION

ADVERTISEMENT FOR BIDS

BID OPENING: FRIDAY, FEBRUARY 06, 2015, AT 11:00 A.M. (M.S.T.)

TRACS NO	010 LA 000 H798701C			
PROJ NO	TEA 010-A(206)T			
TERMINI	EHRENBERG-PHOENIX	K HIGHWAY (I-10)		
LOCATION	I-10 (NORTH SIDE), MP 0.01-0.124			
ROUTE NO.	MILEPOST	DISTRICT	ITEM NO.	
I -10	0.010 to 0.124	YUMA	35514	

The amount programmed for this contract is \$350,000. The location and description of the proposed work and the representative items and approximate quantities are as follows:

The proposed work is located in La Paz County on I-10, just east of California Border. The project begins at milepost 0.01 and extends easterly to milepost 0.124. The work consists of constructing asphaltic concrete shared-use pathway, placing rock mulch and granite mulch, installing chain link fence and cable barrier, and other miscellaneous work.

REPRESENTATIVE ITEMS	UNIT	QUANTITY
Roadway Excavation	Cu.Yd.	150
Separation Geotextile Fabric	Sq.Yd.	4,440
Aggregate Base, Class 2	Cu.Yd.	100
Asphaltic Concrete (Miscellaneous Structural)	Ton	190
Granite Mulch (1-1/4" Minus)	Sq.Yd.	2,640
Rock Mulch (Various Sizes)	Cu.Yd.	900
Chain Link Fence, Type 1 (72")	L.Ft.	705
Construction Surveying And Layout	L.Sum	1

The time allowed for the completion of the work included in this project will be 40 working days.

The Arizona Department of Transportation hereby notifies all bidders that pursuant to this advertisement for bids, Disadvantaged Business Enterprises will be afforded full opportunity to submit bids in response to this solicitation and will not be discriminated against on the grounds of race, color, sex, or national origin in consideration for an award.

The minimum contract-specified goal for participation by Disadvantaged Business Enterprises in the work, as a percentage of the total amount bid, shall be 5.92%.

Project plans, special provisions, and proposal pamphlets may be purchased from Contracts and Specifications Section, 1651 W. Jackson, Room 121F, Phoenix, AZ 85007-3217, (602) 712-7221. Plans and bidding documents should be available for sale to bidders within one week following the advertisement for bids. The cost is \$11.00, payable at time of order by cash, check or money order. Please indicate whether a bid proposal package or a subcontractor/supplier set is desired. An additional fee of \$5.00

will be charged for each set of Special Provisions requested which is not accompanied by the purchase of a related set of project plans. Checks should be made payable to the Arizona Department of Transportation. No refund will be made for plans and specifications returned. We cannot guarantee mail delivery.

This project is eligible for electronic bidding.

No contracting firm will be issued a proposal pamphlet until it has become prequalified. The Application for Contractor Prequalification shall be filed at least 15 calendar days prior to the bid opening date. The Application may be obtained from Contracts and Specifications Section.

No award will be made to any contractor who is not a duly licensed contractor in accordance with Arizona Revised Statutes 32-1101 through 32-1170.03.

All labor employed on this project shall be paid in accordance with the minimum wage rates shown in the General Wage Decision. These rates have been determined in accordance with the requirements of the law and issued by the Secretary of Labor for this project. The wage scale is on file in Contracts and Specifications Section and copies may be obtained at all reasonable times.

A proposal guaranty in the form of either a certified or a cashier's check made payable to the State Treasurer of Arizona for not less than ten percent of the amount of the bid or in the form of a surety (bid) bond for ten percent of the amount of the bid shall accompany the proposal.

Surety (bid) bonds will be accepted only on the form provided by the Department and only from corporate sureties authorized to do business in Arizona.

Proposal pamphlets shall be submitted only in the envelope provided by the Department to:

Arizona Department of Transportation Intermodal Transportation Division Contracts and Specifications Section 1651 West Jackson Street, Room 121F Phoenix, Arizona 85007-3217

Sealed bids will be received until the hour indicated and then publicly opened and read. No bids will be received after the time specified.

C&S Technical Leader	Manish Shah	(602) 712-7216
Construction Supervisor:	Jaime Hernandez	(928) 317-2158

STEVE HULL, Engineer-Manager Contracts & Specifications Section

Project Advertised on December 30, 2014

ARIZONA DEPARTMENT OF TRANSPORTATION INTERMODAL TRANSPORTATION DIVISION CONTRACTS AND SPECIFICATIONS SECTION

BID RESULTS

Completion Date:

170 Working Days

The proposed work is located in Cochise County, on State Route 80, beginning at MP 332.10 and extending south approximately seven miles ending at MP 339.33. The work consists of milling existing pavement and replacing it with an Asphalt Concrete (3/4" MIX) (END PRODUCT) overlay and Asphalt Rubber-Asphaltic Concrete Friction Course, shoulder build up, removing and installing guardrail, and other related work.

Bid Opening Date : 2/13/2015,	Prequalification Required,	Engineer Specialist : Jafari Reza
-------------------------------	----------------------------	-----------------------------------

	Project No.	Highway Termini	Location	Item
080 CH	332 H815501C NH-080A(209)T	BENSON - DOUGLAS HWY (SR 80)	JCT SR 90 TO MULE PASS TUNNEL Safford District	13214
Rank	Bid Amount	Contractor Name	Address of Contractor	
	\$4,113,826.00	DEPARTMENT		
1	\$4,144,144.00	FISHER SAND & GRAVEL CO. DBA SOUTHWEST ASPHALT PAVING	1302 W. DRIVERS WAY TEMPE, AZ 85284	
2	\$4,295,338.70	GREY MOUNTAIN CONSTRUCTION, LLC	3190 SOUTH GILBERT ROAD SUITE #5 CHANDLER, AZ 85286	
3	\$4,343,499.35	FNF CONSTRUCTION, INC.	115 S. 48TH ST TEMPE, AZ 85281	
4	\$4,409,681.40	FANN CONTRACTING, INC	1403 INDUSTRIAL WAY PRESCOTT, AZ 86301	
5	\$4,842,248.00	GRANITE CONSTRUCTION COMPANY	4115 E ILLINOIS ST TUCSON, AZ 85714	

Apparent Low Bidder is 0.7% Over Department Estimate (Difference = \$30,318.00)

ARIZONA DEPARTMENT OF TRANSPORTATION

ADVERTISEMENT FOR BIDS

BID OPENING: FRIDAY, FEBRUARY 13, 2015, AT 11:00 A.M. (M.S.T.)

TRACS NO	080 CH 332 H8155 01C
PROJ NO	NH- 080-A(209)T
TERMINI	BENSON – DOUGLAS HWY (SR 80)
LOCATION	JCT. SR 90 TO MULE PASS TUNNEL

ROUTE NO.	MILEPOST	DISTRICT	ITEM NO.
SR80	332.10 - 339.33	SAFFORD	13214

The amount programmed for this contract is \$5,850,000. The location and description of the proposed work and the representative items and approximate quantities are as follows:

The proposed work is located in Cochise County, on State Route 80, beginning at MP 332.10 and extending south approximately seven miles ending at MP 339.33. The work consists of milling existing pavement and replacing it with an Asphalt Concrete (3/4" MIX) (END PRODUCT) overlay and Asphalt Rubber–Asphaltic Concrete Friction Course, shoulder build up, removing and installing guardrail, and other related work.

REPRESENTATIVE ITEMS	UNIT	QUANTITY
Removal of Concrete Barrier	L.FT.	549
Removal of Bituminous Pavement	SQ.YD.	153,212
Remove (Guard Rail End Treatment)	EACH	74
Remove And Salvage Guard Rail	L.FT.	19,450
Shoulder Build-Up (Milled AC)	L.FT.	11,403
Grading Roadway for Pavement (Unpaved Turnouts &	SQ.YD.	10,221
Pullouts)		
Aggregate Base (4")(AB-2)	CU.YD.	682
Bituminous Tack Coat	TON	175
Asphalt Binder (PG 64-22)	TON	1,353
Asphaltic Conc. Friction Course (Asphalt-Rubber)	TON	4,585
Asphalt Rubber material (For AR-ACFC)	TON	436
Asphaltic Concrete (3/4" Mix)(End Product)	TON	27,055
Mineral Admixture	TON	244
Sewer Cleanout (Slotted Drain & Pipe)	EACH	1
Temporary Concrete Barrier(Installation & Removal)	L.FT.	100
Temporary Concrete Barrier (In Use)	L.FT./DAY	1,000
Truck Mounted Attenuator	EACH-DAY	12
Changeable Message Board(Contractor Furnished)	EACH-DAY	300
Pilot Vehicle with Driver	HOUR	260
Flagging Services (Civilian)	HOUR	1,260
Flagging Services(Local Enforcement Officer)	HOUR	1,530
Pvment Marking(Wte&Yel Extru)(Thermo PI)(.090")	L.FT.	223,500
Permanent Pvment Marking(painted White&Yellow)	L.FT.	149,000
Loop Detector Traffic Counter System	EACH	1
Seeding (Class II)	ACRE	2
Erosion Control (Wattles)(9")	L.FT.	6,433
Mobilization	L.SUM	1
Guard Rail	L.FT.	18,513
Contractor Quality Control	L.SUM	1
Construction Surveying And Layouts	L.SUM	1

The time allowed for the completion of the work included in this project will be **170** working days.

The Arizona Department of Transportation hereby notifies all bidders that pursuant to this advertisement for bids, Disadvantaged Business Enterprises will be afforded full opportunity to submit bids in response to this solicitation and will not be discriminated against on the grounds of race, color, sex, or national origin in consideration for an award.

The minimum contract-specified goal for participation by Disadvantaged Business Enterprises in the work, as a percentage of the total amount bid, shall be 10.20.

Project plans, special provisions, and proposal pamphlets may be purchased from Contracts and Specifications Section, 1651 W. Jackson, Room 121F, Phoenix, AZ 85007-3217, (602) 712-7221. Plans and bidding documents should be available for sale to bidders within one week following the advertisement for bids. The cost is **\$26**, payable at time of order by cash, check or money order. Please indicate whether a bid proposal package or a subcontractor/supplier set is desired. An additional fee of **\$5** will be charged for each set of Special Provisions requested which is not accompanied by the purchase of a related set of project plans. Checks should be made payable to the Arizona Department of Transportation. No refund will be made for plans and specifications returned. We cannot guarantee mail delivery.

This project is eligible for electronic bidding.

No contracting firm will be issued a proposal pamphlet until it has become prequalified. The Application for Contractor Prequalification shall be filed at least 15 calendar days prior to the bid opening date. The Application may be obtained from Contracts and Specifications Section.

No award will be made to any contractor who is not a duly licensed contractor in accordance with Arizona Revised Statutes 32-1101 through 32-1170.03.

All labor employed on this project shall be paid in accordance with the minimum wage rates shown in the General Wage Decision. These rates have been determined in accordance with the requirements of the law and issued by the Secretary of Labor for this project. The wage scale is on file in Contracts and Specifications Section and copies may be obtained at all reasonable times.

A proposal guaranty in the form of either a certified or a cashier's check made payable to the State Treasurer of Arizona for not less than ten percent of the amount of the bid or in the form of a surety (bid) bond for ten percent of the amount of the bid shall accompany the proposal.

Surety (bid) bonds will be accepted only on the form provided by the Department and only from corporate sureties authorized to do business in Arizona.

Proposal pamphlets shall be submitted only in the envelope provided by the Department to:

Arizona Department of Transportation Intermodal Transportation Division Contracts and Specifications Section 1651 West Jackson Street, Room 121F Phoenix, Arizona 85007-3217

Sealed bids will be received until the hour indicated and then publicly opened and read. No bids will be received after the time specified.

Engineering Specialist:	REZA JAFARI	(602) 712- 7953
Construction Supervisor:	RENE TERAN	(520) 586- 2949

STEVE HULL, Engineer-Manager Contracts & Specifications Section NH-080-A(209)T 1/22/15

ARIZONA DEPARTMENT OF TRANSPORTATION INTERMODAL TRANSPORTATION DIVISION CONTRACTS AND SPECIFICATIONS SECTION

BID RESULTS

Completion Date:

70 Working Days

The proposed scour retrofit project is located on US 89 in Coconino County north of the Cameron at Milepost 467.48. The scour work will be performed on the Wash Bridge. The work consists of constructing concrete floors underneath the existing bridges (Str. # 696), and other related work.

Bid Opening Date : 2/27/2015, Prequalification Required, Engineer Specialist : Ghorbani Mahmood

	Project No.	Highway Termini	Location	ltem
089 CN	467 H862801C 089-D-(204)T	CAMERON-BITTER SPRING HWY (US 89)	WASH BRIDGE (STR #696) Flagstaff District	13717
Rank	Bid Amount	Contractor Name	Address of Contractor	
	\$137,691.10	DEPARTMENT		
	• · · · · · · · · · ·			
1	\$148,200.75	VASTCO, INC.	425 INDUSTRIAL DRIVE CHINO VALLEY, AZ 86323	
2	\$155,646.40	MCCAULEY CONSTRUCTION INC.	206 W. 1ST. ST. WINSLOW, AZ 86047	
3	\$194,166.03	MEADOW VALLEY CONTRACTORS, INC.	3333 E. CAMELBACK RD, SUITE #240 PHOENIX, AZ 85018	
4	\$285,105.10	FNF CONSTRUCTION, INC.	115 S. 48TH ST TEMPE, AZ 85281	
4	φ203,103.10			

Apparent Low Bidder is 7.6% Over Department Estimate (Difference = \$10,509.65)

ARIZONA DEPARTMENT OF TRANSPORTATION

ADVERTISEMENT FOR BIDS

BID OPENING: FRIDAY, FEBRUARY 27, 2015 AT 11:00 A.M. (M.S.T.)

TRACS NO	089 CN 467 H862801C		
PROJ NO	NH-089-D(204)T		
TERMINI	CAMERON - BITTER SPRINGS HIGHWAY (US 89)		
LOCATION	WASH BRIDGE (STR # 69	6)	
		-	
ROUTE NO.	MILEPOST	DISTRICT	ITEM NO.
US 89	467.48 to 467.68	FLAGSTAFF	13717

The amount programmed for this contract is \$200,000. The location and description of the proposed work and the representative items and approximate quantities are as follows:

The proposed scour retrofit project is located on US 89 in Coconino County north of the Cameron at Milepost 467.48. The scour work will be performed on the Wash Bridge. The work consists of constructing concrete floors underneath the existing bridges (Str. # 696), and other related work.

REPRESENTATIVE ITEMS	UNIT	QUANTITY
Structural Excavation	CU.YD	439
Structural Concrete (Class S) (f'c=3,000)	CU.YD	176
Reinforcing Steel	LB.	12,980
Seeding (Class II)	ACRE	1

This project is located on a Native American Reservation, in the Navajo Nation area, which may subject the contractor to the laws and regulations of the Navajo Nation and its TERO office. Contractors are advised to make themselves aware of any taxes, fees or any conditions that may be imposed by the Navajo Nation on work performed on the Reservation.

The time allowed for the completion of the work included in this project will be 70 working days.

The Arizona Department of Transportation hereby notifies all bidders that pursuant to this advertisement for bids, Disadvantaged Business Enterprises will be afforded full opportunity to submit bids in response to this solicitation and will not be discriminated against on the grounds of race, color, sex, or national origin in consideration for an award.

The minimum contract-specified goal for participation by Disadvantaged Business Enterprises in the work, as a percentage of the total amount bid, shall be 10.18.

Project plans, special provisions, and proposal pamphlets may be purchased from Contracts and Specifications Section, 1651 W. Jackson, Room 121F, Phoenix, AZ 85007-3217, (602) 712-7221. Plans and bidding documents should be available for sale to bidders within one week following the advertisement for bids. The cost is \$8.00 payable at time of order by cash, check or money order. Please indicate whether a bid proposal package or a subcontractor/supplier set is desired. An additional fee of \$5.00 will be charged for each set of Special Provisions requested which is not accompanied by the purchase of a related set of project plans. Checks should be made payable to the Arizona Department of Transportation. No refund will be made for plans and specifications returned. We cannot guarantee mail delivery.

This project is eligible for electronic bidding.

No contracting firm will be issued a proposal pamphlet until it has become prequalified. The Application for Contractor Prequalification shall be filed at least 15 calendar days prior to the bid opening date. The Application may be obtained from Contracts and Specifications Section.

No award will be made to any contractor who is not a duly licensed contractor in accordance with Arizona Revised Statutes 32-1101 through 32-1170.03.

All labor employed on this project shall be paid in accordance with the minimum wage rates shown in the General Wage Decision. These rates have been determined in accordance with the requirements of the law and issued by the Secretary of Labor for this project. The wage scale is on file in Contracts and Specifications Section and copies may be obtained at all reasonable times.

A proposal guaranty in the form of either a certified or a cashier's check made payable to the State Treasurer of Arizona for not less than ten percent of the amount of the bid or in the form of a surety (bid) bond for ten percent of the amount of the bid shall accompany the proposal.

Surety (bid) bonds will be accepted only on the form provided by the Department and only from corporate sureties authorized to do business in Arizona.

Proposal pamphlets shall be submitted only in the envelope provided by the Department to: Arizona Department of Transportation

> Intermodal Transportation Division Contracts and Specifications Section 1651 West Jackson Street, Room 121F Phoenix, Arizona 85007-3217

Sealed bids will be received until the hour indicated and then publicly opened and read. No bids will be received after the time specified.

Engineering Specialist:	Mahmood B. Ghorbani	(602) 712-6093
Construction Supervisor:	Steve Monroe	(928) 714-2290

STEVE HULL, Engineer-Manager Contracts & Specifications Section

089 CN 467 H8628 01C NH-089-D(204)T 01/22/2015

BID RESULTS

Completion Date:

370 Working Days

The proposed work is located in Yavapai County, on SR 89, approximately 18 miles south of Ash Fork. The work begins at Milepost 345.17 and extends northerly to Milepost 346.48. The work includes removing the existing three-span steel deck truss and three steel approach spans bridge and replacing it with a four-span steel plate girder bridge. In addition, the project includes new roadway construction, new guardrails, pavement markings placement, removal existing roadway, revegetation and restoration of Hell Canyon, and other miscellaneous work.

Bid Opening Date : 2/27/2015, Prequalification Required, Engineer Specialist : Hossain Iqbal

	Project No.	Highway Termini	Location	ltem
089 YV 3	345 H851401C 089-B-(211)T	PRESCOTT - ASH FORK HWY (SR 89)	HELL CANYON BRIDGE #483 Kingman District	22115
Rank	Bid Amount	Contractor Name	Address of Contractor	
	\$13,416,981.30	DEPARTMENT		
1	\$14,357,136.80	AMES CONSTRUCTION, INC.	8333 E. HARTFORD DRIVE SCOTTSDALE, AZ 85255	
2	\$15,752,385.85	FNF CONSTRUCTION, INC.	115 S. 48TH ST TEMPE, AZ 85281	
3	\$16,506,000.00	J. BANICKI CONSTRUCTION, INC.	6423 S. ASH AVENUE TEMPE, AZ 85283	
4	\$16,595,000.00	FISHER SAND & GRAVEL CO. DBA SOUTHWEST ASPHALT PAVING	1302 W. DRIVERS WAY TEMPE, AZ 85284	
5	\$17,575,380.95	VASTCO, INC.	425 INDUSTRIAL DRIVE CHINO VALLEY, AZ 86323	
6	\$17,649,176.30	SKANSKA USA CIVIL WEST ROCKY MOUNTAIN DISTRICT INC.	4742 N. 24TH STREET SUITE #165 PHOENIX, AZ 85016	

Printed:	3/9/2015
----------	----------

Rank	Bid Amount	Contractor Name	Address of Contractor
7	\$18,941,001.15	PULICE CONSTRUCTION, INC.	2033 W. MOUNTAIN VIEW RD. PHOENIX, AZ 85021

Apparent Low Bidder is 7.0% Over Department Estimate (Difference = \$940,155.50)

ADVERTISEMENT FOR BIDS

BID OPENING: FRIDAY, FEBRUARY 06, 2015, AT 11:00 A.M. (M.S.T.)

TRACS NO	089 YV 345 H851401C		
PROJ NO	AC-EB-BR-STP-089-B(211)Т	
TERMINI	PRESCOTT – ASH FORK I	HWY (SR 89)	
LOCATION	HELL CANYON BRIDGE		
ROUTE NO.	MILEPOST	DISTRICT	ITEM NO.
			-
SR 89	345.17 to 346.48	KINGMAN	22115

The amount programmed for this contract is \$19,300,000. The location and description of the proposed work and the representative items and approximate quantities are as follows:

The proposed work is located in Yavapai County, on SR 89, approximately 18 miles south of Ash Fork. The work begins at Milepost 345.17 and extends northerly to Milepost 346.48. The work includes removing the existing three-span steel deck truss and three steel approach spans bridge and replacing it with a four-span steel plate girder bridge. In addition, the project includes new roadway construction, new guardrails, pavement markings placement, removal existing roadway, revegetation and restoration of Hell Canyon, and other miscellaneous work.

REPRESENTATIVE ITEMS	UNIT	QUANTITY
Clearing and Grubbing	Acre	22
Remove Bridge	L. Sum	1
Roadway Excavation	Cu. Yd.	50,000
Aggregate Base (Various Classes)	Cu. Yd.	12,000
Asphaltic Concrete Friction Course	Ton	700
Asphaltic Concrete (Misc. Structural)	Ton	1,250
Asphaltic Concrete (3/4")(End Product)	Ton	8,600
Pipe (Various types and sizes)	L. Ft.	230
Structural Concrete	Cu. Yd.	2,300
F-Shape Concrete Barrier and Transition (44")	L. Ft.	1,430
Deck Joint Assemble (Strip Seal Joint)	L. Ft.	88
Approach Slab	Sq. Ft.	1,400
Structural Steel	Lb	2,100,000
Reinforcing Steel	Lb	540,000
Drilled Shafts Foundation (Various Diameters)	L. Ft.	60
Drilled Shafts (Rock)(Various Diameter)	L. Ft.	180
Pavement Marking (Painted)	L. Ft.	72,000
Riprap (Various Gradations)	Cu. Yd.	500
Guard Rail, W-Beam, Single Face	L. Ft.	975
Provide-On-The Job Training	Hour	1,500
Contractor Quality Control	L. Sum	1
Construction Surveying and Layout	L. Sum	1
Ground-In Rumble Strip (Various Widths)	L. Ft.	10,000

The time allowed for the completion of the work included in this project will be 320 working days.

The Arizona Department of Transportation hereby notifies all bidders that pursuant to this advertisement for bids, Disadvantaged Business Enterprises will be afforded full opportunity to submit bids in response to this solicitation and will not be discriminated against on the grounds of race, color, sex, or national origin in consideration for an award.

The minimum contract-specified goal for participation by Disadvantaged Business Enterprises in the work, as a percentage of the total amount bid, shall be 9.35.

Project plans, special provisions, and proposal pamphlets may be purchased from Contracts and Specifications Section, 1651 W. Jackson, Room 121F, Phoenix, AZ 85007-3217, (602) 712-7221. Plans and bidding documents should be available for sale to bidders within one week following the advertisement for bids. The cost is \$74, payable at time of order by cash, check or money order. Please indicate whether a bid proposal package or a subcontractor/supplier set is desired. An additional fee of \$5 will be charged for each set of Special Provisions requested which is not accompanied by the purchase of a related set of project plans. Checks should be made payable to the Arizona Department of Transportation. No refund will be made for plans and specifications returned. We cannot guarantee mail delivery.

This project is eligible for electronic bidding.

Cross sections and/or earthwork quantity sheets, if available, may be ordered from the Control Desk of Roadway Design Section at (602) 712-8667. Orders must be placed at least five days prior to bid opening to insure availability. Documents may be picked up and paid for at Contracts & Specifications Section.

No contracting firm will be issued a proposal pamphlet until it has become prequalified. The Application for Contractor Prequalification shall be filed at least 15 calendar days prior to the bid opening date. The Application may be obtained from Contracts and Specifications Section.

No award will be made to any contractor who is not a duly licensed contractor in accordance with Arizona Revised Statutes 32-1101 through 32-1170.03.

All labor employed on this project shall be paid in accordance with the minimum wage rates shown in the General Wage Decision. These rates have been determined in accordance with the requirements of the law and issued by the Secretary of Labor for this project. The wage scale is on file in Contracts and Specifications Section and copies may be obtained at all reasonable times.

A proposal guaranty in the form of either a certified or a cashier's check made payable to the State Treasurer of Arizona for not less than ten percent of the amount of the bid or in the form of a surety (bid) bond for ten percent of the amount of the bid shall accompany the proposal.

Surety (bid) bonds will be accepted only on the form provided by the Department and only from corporate sureties authorized to do business in Arizona.

Proposal pamphlets shall be submitted only in the envelope provided by the Department to:

Arizona Department of Transportation Intermodal Transportation Division Contracts and Specifications Section 1651 West Jackson Street, Room 121F Phoenix, Arizona 85007-3217

Sealed bids will be received until the hour indicated and then publicly opened and read. No bids will be received after the time specified.

C&S Technical Leader:	Iqbal Hossain	(602) 712-7471
Construction Supervisor:	Allison Baker	(928) 681-6023

STEVE HULL, Engineer-Manager Contracts & Specifications Section

BID RESULTS

Completion Date:

120 Working Days

The proposed work is located on US 180 in Apache County, beginning at Milepost 338.4 and extending east to Milepost 347.00 for a distance of approximately 8.6 miles. The project is located approximately 22 miles west of St. John's. The project consists of milling 2.5 inches of existing asphaltic concrete and replacing it with 2.5 inches of asphaltic concrete and a surface course of a single application seal coat, which consists of PG 64-28 Tr + 1 chip seal coat. The project also includes shoulder build up with excess millings, some guard rail work and other related work.

Bid Opening Date : 2/6/2015, Prequalification Required, Engineer Specialist : James Wimmenauer

	Project No.	Highway Termini	Location	em
180 AP 338 H752001C 180-B-(204)T		HOLBROOK - SPRINGERVILLE HWY	US 180, BEAVER DAM TO RANCH Globe District 175	514
Rank	Bid Amount	Contractor Name	Address of Contractor	
1	\$3,668,000.00	SUNLAND, INC. ASPHALT & SEAL COATING	3002 S. PRIEST DRIVE TEMPE, AZ 85282	
	\$3,804,277.00	DEPARTMENT		
2	\$3,922,000.00	FANN CONTRACTING, INC	1403 INDUSTRIAL WAY PRESCOTT, AZ 86301	
3	\$4,102,901.30	FNF CONSTRUCTION, INC.	115 S. 48TH ST TEMPE, AZ 85281	
4	\$4,294,720.40	GREY MOUNTAIN CONSTRUCTION, LLC	3190 SOUTH GILBERT ROAD SUITE #5 CHANDLER, AZ 85286	
5	\$4,323,963.53	HATCH CONSTRUCTION & PAVING, INC.	127 S. MAIN STREET TAYLOR, AZ 85939	

Apparent Low Bidder is 3.6% Under Department Estimate (Difference = (\$136,277.00))

ADVERTISEMENT FOR BIDS

BID OPENING: FRIDAY, FEBRUARY 6, 2015, AT 11:00 A.M. (M.S.T.)

TRACS NO	180 AP 338 H7520 01C		
PROJ NO	STP-180-B(204)T		
TERMINI	HOLBROOK – ŚPRINGERVILLE HWY(US 180)		
LOCATION	BEAVER DAM – RANCH (EB & WB)		
ROUTE NO.	MILEPOST	DISTRICT	ITEM NO.
US 180	338.4	GLOBE	17514

The amount programmed for this contract is \$5,800,000. The location and description of the proposed work and the representative items and approximate quantities are as follows:

The proposed work is located on US 180 in Apache County, beginning at Milepost 338.4 and extending east to Milepost 347.00 for a distance of approximately 8.6 miles. The project is located approximately 22 miles west of St. John's. The project consists of milling 2.5 inches of existing asphaltic concrete and replacing it with 2.5 inches of asphaltic concrete and a surface course of a single application seal coat, which consists of PG 64-28 Tr + 1 chip seal coat. The project also includes shoulder build up with excess millings, some guard rail work and other related work.

REPRESENTATIVE ITEMS	UNIT	
Remove Bituminous Pavement (Milling)(2.5")	SQ.YD.	QUANTITY
Roadway Borrow	CU.YD.	216,375
Asphalt Cement(PG 64-28TR+ for Chip Seal Coat)	TON	600
Asphalt Binder (PG 64-22)	TON	400
Asphaltic Concrete (SHRP)(End Product)(1/2" Mix)	TON	1433
Approach Slab (SD 2.01)	SQ.FT.	28,100
Temporary Concrete Barrier (Installation and Removal)	LFT.	1320
Permanent Pavement Marking(Painted)(White or	LFT.	2600
Yellow)	LFT.	173,763
Dual Component Pavement Marking (White & Yellow	LFT.	173,763
Epoxy)	L.SUM	1950
Guard Rail, W-Beam, Single Face	L.SUM	1
Contractor Quality Control		1
Construction Surveying & Layout		

The time allowed for the completion of the work included in this project will be 120 working days.

The Arizona Department of Transportation hereby notifies all bidders that pursuant to this advertisement for bids, Disadvantaged Business Enterprises will be afforded full opportunity to submit bids in response to this solicitation and will not be discriminated against on the grounds of race, color, sex, or national origin in consideration for an award.

The minimum contract-specified goal for participation by Disadvantaged Business Enterprises in the work, as a percentage of the total amount bid, shall be 3.36%.

Project plans, special provisions, and proposal pamphlets may be purchased from Contracts and Specifications Section, 1651 W. Jackson, Room 121F, Phoenix, AZ 85007-3217, (602) 712-7221. Plans and bidding documents should be available for sale to bidders within one week following the advertisement for bids. The cost is \$35.00, payable at time of order by cash, check or money order. Please indicate whether a bid proposal package or a subcontractor/supplier set

is desired. An additional fee of \$5.00 will be charged for each set of Special Provisions requested which is not accompanied by the purchase of a related set of project plans. Checks should be made payable to the Arizona Department of Transportation. No refund will be made for plans and specifications returned. We cannot guarantee mail delivery.

This project is eligible for electronic bidding.

No contracting firm will be issued a proposal pamphlet until it has become prequalified. The Application for Contractor Prequalification shall be filed at least 15 calendar days prior to the bid opening date. The Application may be obtained from Contracts and Specifications Section.

No award will be made to any contractor who is not a duly licensed contractor in accordance with Arizona Revised Statutes 32-1101 through 32-1170.03.

All labor employed on this project shall be paid in accordance with the minimum wage rates shown in the General Wage Decision. These rates have been determined in accordance with the requirements of the law and issued by the Secretary of Labor for this project. The wage scale is on file in Contracts and Specifications Section and copies may be obtained at all reasonable times.

A proposal guaranty in the form of either a certified or a cashier's check made payable to the State Treasurer of Arizona for not less than ten percent of the amount of the bid or in the form of a surety (bid) bond for ten percent of the amount of the bid shall accompany the proposal.

Surety (bid) bonds will be accepted only on the form provided by the Department and only from corporate sureties authorized to do business in Arizona.

Proposal pamphlets shall be submitted only in the envelope provided by the Department to:

Arizona Department of Transportation Intermodal Transportation Division Contracts and Specifications Section 1651 West Jackson Street, Room 121F Phoenix, Arizona 85007-3217

Sealed bids will be received until the hour indicated and then publicly opened and read. No bids will be received after the time specified.

Engineering Specialist:	Jim Wimmenauer	(602) 712-7765
Construction Supervisor:	Wayne Granger	(928) 402-5615

STEVE HULL, Engineer-Manager Contracts & Specifications Section

180 AP 338 H7520 01C STP 180-B(204)T (12/18/2014) JW: jw: H752001C

BID RESULTS

Completion Date:

200 Working Days

The proposed pavement rehabilitation, widening and bridge replacement work is located in Apache County on SR 264 within Navajo Nation, east of Ganado. The project begins at MP 450 and ends at MP 459.02. The work includes overlaying the existing pavement with asphaltic concrete, shoulder widening with asphaltic concrete over aggregate base, placing AR-ACFC and construction of new Fish Wash Bridge to replace the existing bridge. The work also includes construction of guardrail, installation of new pipes, extension of the existing pipes, installation of barbed wire fence and cattle guards, pavement markings, and other related work.

Bid Opening Date : 2/27/2015, Prequalification Required, Engineer Specialist : Sarker Sajedur Rahman

	Project No.	Highway Termini		Location	Item
264 AP	450 H813301C 264-A-(217)T	TUBA CITY - WINDOW ROCK HIGHWAY (SR 264)	F	ISH WASH-CROSS CANYON Holbrook District	16815
Rank	Bid Amount	Contractor Name		Address of Contractor	
1	\$12,308,985.14	FNF CONSTRUCTION, INC.	115 S.	48TH ST TEMPE, AZ 85281	
	\$12,408,011.24	DEPARTMENT			
2	\$12,499,000.00	FANN CONTRACTING, INC	1403 IN	NDUSTRIAL WAY PRESCOTT, AZ 86301	
3	\$12,725,000.00	FISHER SAND & GRAVEL CO. DBA SOUTHWEST ASPHALT PAVING	1302 W	V. DRIVERS WAY TEMPE, AZ 85284	
4	\$13,374,534.44	SUNLAND-VASTCO JV	3002 S	8. PRIEST DRIVE TEMPE, AZ 85282	

Apparent Low Bidder is 0.8% Under Department Estimate (Difference = (\$99,026.10))

ADVERTISEMENT FOR BIDS

BID OPENING: FRIDAY, FEBRUARY 27, 2015, AT 11:00 A.M. (M.S.T.)

TRACS NO PROJ NO TERMINI LOCATION	264 AP 450 H813301C HSIP-STP-264-A(217)T TUBA CITY – WINDOW ROO FISH WASH – CROSS CAN	STP-264-A(217)T CITY – WINDOW ROCK HIGHWAY (SR 264)	
ROUTE NO.	MILEPOST	DISTRICT	ITEM NO.
SR 264	450 to 459.02	HOLBROOK	16815

The amount programmed for this contract is \$17,300,000. The location and description of the proposed work and the representative items and approximate quantities are as follows:

The proposed pavement rehabilitation, widening and bridge replacement work is located in Apache County on SR 264 within Navajo Nation, east of Ganado. The project begins at MP 450 and ends at MP 459.02. The work includes overlaying the existing pavement with asphaltic concrete, shoulder widening with asphaltic concrete over aggregate base, placing AR-ACFC and construction of new Fish Wash Bridge to replace the existing bridge. The work also includes construction of guardrail, installation of new pipes, extension of the existing pipes, installation of barbed wire fence and cattle guards, pavement markings, and other related work.

REPRESENTATIVE ITEMS	UNIT	QUANTITY
Removal of Asphaltic Concrete Pavement	SQ.YD.	2,963
Roadway Excavation	CU.YD.	33,816
Borrow (In-Place)	CU.YD.	38,976
Separation Geotextile Fabric	SQ.YD.	2,069
Aggregate Base, Class 2	CU.YD.	18,570
Geogrid Base Reinforcement	SQ.YD.	2,069
Asphalt Binder (PG 64-28)	TON	1,728
Asphaltic Concrete (Miscellaneous Structural)	TON	3,112
Asphalt Rubber Material (for Asphalt Rubber Membrane)	TON	363
Cover Material (for Asphalt Rubber Material)	CU.YD.	1,744
Asphaltic Concrete Friction Course (Asphalt-Rubber)	TON	5,610
Asphalt Rubber Material (for AR-ACFC)	TON	533
Asphaltic Concrete (3/4" Mix) (End Product)	TON	34,566
Pipe, Corrugated metal, 24"	L.FT.	1332
Pipe, Corrugated Metal, 36"	L.FT.	388
Temporary Concrete Barrier (Installation and Removal)	L.FT.	1040
Temporary painted Marking (Stripe)	L.FT.	150,000
Permanent Pavement Marking (Painted)(White & Yell.)	L.FT.	145,000
Dual Component pavement marking (White& Yell. Epox)	L.FT.	220,000
Seeding (Class II)	ACRE	47
Erosion Control (Check Dam) (Rock Check Dams)	CU. YD.	307
Erosion Control (Wattles)(9")	L.FT.	79,273
Reconstruct Barbed Wire Fence, Type 2	L.FT.	94,368
Cattle Guard (Various Unit)	EACH	15
Cattle Guard (4 Unit & 5 Unit)(Drainage)	EACH	3
Riprap (Dumped)	CU.YD.	186
Contractor Quality Control	L.SUM	1
Ground-In Rumble Strip (6 Inch & 8 Inch)	L.FT.	106,200

This project is located on a Native American Reservation, in the Navajo Nation area, which may subject the contractor to the laws and regulations of the Navajo Nation and its TERO office. Contractors are advised to make themselves aware of any taxes, fees or any conditions that may be imposed by the Navajo Nation on work performed on the Reservation.

The time allowed for the completion of the work included in this project will be 200 working days.

The Arizona Department of Transportation hereby notifies all bidders that pursuant to this advertisement for bids, Disadvantaged Business Enterprises will be afforded full opportunity to submit bids in response to this solicitation and will not be discriminated against on the grounds of race, color, sex, or national origin in consideration for an award.

The minimum contract-specified goal for participation by Disadvantaged Business Enterprises in the work, as a percentage of the total amount bid, shall be 8.45.

Project plans, special provisions, and proposal pamphlets may be purchased from Contracts and Specifications Section, 1651 W. Jackson, Room 121F, Phoenix, AZ 85007-3217, (602) 712-7221. Plans and bidding documents should be available for sale to bidders within one week following the advertisement for bids. The cost is \$138, payable at time of order by cash, check or money order. Please indicate whether a bid proposal package or a subcontractor/supplier set is desired. An additional fee of \$5 will be charged for each set of Special Provisions requested which is not accompanied by the purchase of a related set of project plans. Checks should be made payable to the Arizona Department of Transportation. No refund will be made for plans and specifications returned. We cannot guarantee mail delivery.

This project is eligible for electronic bidding.

Cross sections and/or earthwork quantity sheets, if available, may be ordered from the Control Desk of Roadway Design Section at (602) 712-8667. Orders must be placed at least five days prior to bid opening to insure availability. Documents may be picked up and paid for at Contracts & Specifications Section.

One CD containing the geotechnical investigation report and foundation report is available for sale at Contract and Specifications Section. The cost of each CD is \$5.00, payable at time of order by cash, check or money order.

No contracting firm will be issued a proposal pamphlet until it has become prequalified. The Application for Contractor Prequalification shall be filed at least 15 calendar days prior to the bid opening date. The Application may be obtained from Contracts and Specifications Section.

No award will be made to any contractor who is not a duly licensed contractor in accordance with Arizona Revised Statutes 32-1101 through 32-1170.03.

All labor employed on this project shall be paid in accordance with the minimum wage rates shown in the General Wage Decision. These rates have been determined in accordance with the requirements of the law and issued by the Secretary of Labor for this project. The wage scale is on file in Contracts and Specifications Section and copies may be obtained at all reasonable times.

A proposal guaranty in the form of either a certified or a cashier's check made payable to the State Treasurer of Arizona for not less than ten percent of the amount of the bid or in the form of a surety (bid) bond for ten percent of the amount of the bid shall accompany the proposal.

Surety (bid) bonds will be accepted only on the form provided by the Department and only from corporate sureties authorized to do business in Arizona.

Proposal pamphlets shall be submitted only in the envelope provided by the Department to:

Arizona Department of Transportation Intermodal Transportation Division Contracts and Specifications Section 1651 West Jackson Street, Room 121F Phoenix, Arizona 85007-3217

Sealed bids will be received until the hour indicated and then publicly opened and read. No bids will be received after the time specified.

Engineering Specialist: Construction Engineer: Sarker Rahman Richard G. Young (602) 712-8262 (928) 524-5407

STEVE HULL, Engineer-Manager Contracts & Specifications Section

264 AP 450 H813301C STP-264-A(217)T: 2/3/2015

BID RESULTS

Completion Date:

150 Working Days

The proposed rehabilitation project is located in Yavapai County on (I-17) from MP 279.60 to MP 291.50. The work consists of milling, placing AC, AR-ACFC, tack coat, fog coat, shoulder build-up, guardrail, install delineators, pavement marking and other related work.

Bid Opening Date : 2/27/2015, Prequalification Required, Engineer Specialist : Ghorbani Mahmood

	Project No.	Highway Termini		Location	ltem
017 YV	279 H860601C 017-B-(225)T	CORDES JCT-FLAGSTAFF HWY(I-17)		SR 169 - MIDDLE VERDE TI Prescott District	12615
Rank	Bid Amount	Contractor Name		Address of Contractor	
1	\$7,541,749.83	FANN CONTRACTING, INC	1403	INDUSTRIAL WAY PRESCOTT, AZ 86301	
2	\$7,850,677.53	FNF CONSTRUCTION, INC.	115 S	S. 48TH ST TEMPE, AZ 85281	
3	\$9,150,000.00	FISHER SAND & GRAVEL CO. DBA SOUTHWEST ASPHALT PAVING	1302	W. DRIVERS WAY TEMPE, AZ 85284	
	\$9,309,632.52	DEPARTMENT			
4	\$10,047,790.48	ASPHALT PAVING & SUPPLY, INC.	2425	NORTH GLASSFORD HILL RD PRESCOTT VALLEY, AZ 80	6314

Apparent Low Bidder is 19.0% Under Department Estimate (Difference = (\$1,767,882.69))

ADVERTISEMENT FOR BIDS

BID OPENING: FRIDAY, FEBRUARY 27, 2015 AT 11:00 A.M. (M.S.T.)

TRACS NO	017 YV 279 H8606 01C		
PROJ NO	IM-017-B(225)T		
TERMINI	CORDES JCT – FLAGST	AFF HWY (I- 17)	
LOCATION	SR 169 - MIDDLE VERDI	ETI	
ROUTE NO. I -17	MILEPOST 291.5 to 279.6	DISTRICT PRESCOTT	ITEM NO. 12615

The amount programmed for this contract is \$13,317,000. The location and description of the proposed work and the representative items and approximate quantities are as follows:

The proposed rehabilitation project is located in Yavapai County on (I-17) from MP 279.60 to MP 291.50. The work consists of milling, placing AC, AR-ACFC, tack coat, fog coat, shoulder buildup, guardrail, install delineators, pavement marking and other related work.

REPRESENTATIVE ITEMS	UNIT	QUANTITY
Remove Bituminous Pavement (Milling)	Sq. Yd.	327,465
Remove of Embankment Curb	L.Ft.	676
Removal of Concrete Sidewalk, Driveway and Slab	Sq.Ft.	210
Remove and Salvage Guardrail	L.Ft.	988
Remove (Spillway)	Each	4
Structure Concrete (Class S, F'C = 4000)	Cu. Yd.	20
Reinforcing Steel	Lb.	8,950
Place Dowels	Each	2,446
Shoulder Build-up (Milled AC)	L. Ft.	119,968
Blotter Material Bituminous Tack Coat Fog Coat Asphalt Binder (PG 70-10) Asphalt Concrete Friction Course (Asphalt Rubber) Asphaltic Concrete (3/4" Mix)(End Product)(Special Mix) Temporary Painted Marking (Stripe) Obliterate Pavement Marking (Stripe) Obliterate Pavement Marking (Stripe) Obliterate Pavement Markers Pavement Marker, Recessed C& D& E Permanent Pavement Marking (White and Yellow) Dual Component Pavement Marking (Epoxy, White and Yellow) Loop Detector (C and S) (Full Replacement) Spillway Reconstruct Concrete Sidewalk Ramp Guardrail Thrie Beam Guardrail Transition System Miscellaneous Work (Crack Sealing Asphaltic Concrete Pavement) Seeding (Class II) Miscellaneous Work (Placement of 3' AC Milling on Crossover) Contractor Quality Control Construction Surveying and Layout Ground – In Rumble Strip (12")	Ton Ton Ton Ton Ton L. Ft. Each Each L. Ft. Each Each Each L. Ft. Each L. Ft. Sq. Yd. Sq. Yd. Sq. Yd. L.Sum L.Sum L. Sum	$\begin{array}{c} 143\\ 212\\ 48\\ 3,676\\ 10,376\\ 73,524\\ 225,852\\ 9,088\\ 800\\ 10,405\\ 283,145\\ 377,778\\ 5\\ 2\\ 4\\ 3,475\\ 12\\ 23,859\\ 17\\ 79,979\\ 4,991\\ 1\\ 1\\ 186,798 \end{array}$

The time allowed for the completion of the work included in this project will be 150 working days.

The Arizona Department of Transportation hereby notifies all bidders that pursuant to this advertisement for bids, Disadvantaged Business Enterprises will be afforded full opportunity to submit bids in response

to this solicitation and will not be discriminated against on the grounds of race, color, sex, or national origin in consideration for an award.

The minimum contract-specified goal for participation by Disadvantaged Business Enterprises in the work, as a percentage of the total amount bid, shall be 9.57.

Project plans, special provisions, and proposal pamphlets may be purchased from Contracts and Specifications Section, 1651 W. Jackson, Room 121F, Phoenix, AZ 85007-3217, (602) 712-7221. Plans and bidding documents should be available for sale to bidders within one week following the advertisement for bids. The cost is \$57.00 payable at time of order by cash, check or money order. Please indicate whether a bid proposal package or a subcontractor/supplier set is desired. An additional fee of \$5.00 will be charged for each set of Special Provisions requested which is not accompanied by the purchase of a related set of project plans. Checks should be made payable to the Arizona Department of Transportation. No refund will be made for plans and specifications returned. We cannot guarantee mail delivery.

This project is eligible for electronic bidding.

No contracting firm will be issued a proposal pamphlet until it has become prequalified. The Application for Contractor Prequalification shall be filed at least 15 calendar days prior to the bid opening date. The Application may be obtained from Contracts and Specifications Section.

No award will be made to any contractor who is not a duly licensed contractor in accordance with Arizona Revised Statutes 32-1101 through 32-1170.03.

All labor employed on this project shall be paid in accordance with the minimum wage rates shown in the General Wage Decision. These rates have been determined in accordance with the requirements of the law and issued by the Secretary of Labor for this project. The wage scale is on file in Contracts and Specifications Section and copies may be obtained at all reasonable times.

A proposal guaranty in the form of either a certified or a cashier's check made payable to the State Treasurer of Arizona for not less than ten percent of the amount of the bid or in the form of a surety (bid) bond for ten percent of the amount of the bid shall accompany the proposal.

Surety (bid) bonds will be accepted only on the form provided by the Department and only from corporate sureties authorized to do business in Arizona.

Proposal pamphlets shall be submitted only in the envelope provided by the Department to:

Arizona Department of Transportation Intermodal Transportation Division Contracts and Specifications Section 1651 West Jackson Street, Room 121F Phoenix, Arizona 85007-3217

Sealed bids will be received until the hour indicated and then publicly opened and read. No bids will be received after the time specified.

Engineering Specialist:	Mahmood B. Ghorbani	(602) 712-6093
Construction Supervisor:	Thomas Goodman	(928) 468-5063

STEVE HULL, Engineer-Manager Contracts & Specifications Section 017 YV 279 H8606 01C

02/03/2015

BID RESULTS

Completion Date:

180 Calendar Days

The proposed work is located in Coconino County on US 89, from MP 425.80 to MP 426.70, approximately five miles north of Flagstaff. The proposed improvements consist of constructing flood mitigation measures between Copeland Avenue and Kevin's Way and constructing a new channel between Kevin's Way and Brandis Way to reduce the potential flooding and closure of US 89. Three sediment trap basins and two detention basins will be constructed along with the necessary culverts and channels to provide the flood mitigation measures. Additional work includes construction of a new 4 barrel 10' x 4' reinforced concrete box culvert, installing guardrail, wood and wire fence, and other miscellaneous work.

Bid Opening Date : 2/27/2015, Prequalification Required, Engineer Specialist : William Nanni

	Project No.	Highway Termini		Location	ltem
089 CN	425 SE54901C CCN-0-(215)T	FLAGSTAFF - CAMERON HIGHWAY (US 89)	•	COPELAND LANE TO BRANDIS WAY Flagstaff District	72315
Rank	Bid Amount	Contractor Name		Address of Contractor	
1	\$3,150,000.00	RUMMEL CONSTRUCTION, INC	7520	E. ADOBE DRIVE SCOTTSDALE, AZ 85255	
2	\$3,784,807.80	SKANSKA USA CIVIL WEST ROCKY MOUNTAIN DISTRICT INC.	4742	N. 24TH STREET SUITE #165 PHOENIX, AZ 85016	
3	\$3,825,746.40	MEADOW VALLEY CONTRACTORS, INC.	3333	E. CAMELBACK RD, SUITE #240 PHOENIX, AZ 85018	
4	\$3,875,523.65	AMES CONSTRUCTION, INC.	8333	E. HARTFORD DRIVE SCOTTSDALE, AZ 85255	
5	\$4,119,846.00	J. BANICKI CONSTRUCTION, INC.	6423	S. ASH AVENUE TEMPE, AZ 85283	
6	\$4,455,617.76	SHOW LOW CONSTRUCTION, INC.	1801	WEST DEUCE OF CLUBS, SUITE 300 SHOW LOW, AZ 85	901
7	\$4,577,338.00	FANN CONTRACTING, INC	1403	INDUSTRIAL WAY PRESCOTT, AZ 86301	

Printed: 3/9/2015

Rank	Bid Amount	Contractor Name	Address of Contractor
8	\$4,642,621.40	FNF CONSTRUCTION, INC.	115 S. 48TH ST TEMPE, AZ 85281
9	\$5,310,034.00	KINNEY CONSTRUCTION SERVICES, INC.	121 E BIRCH AVE, STE 500 FLAGSTAFF, AZ 86001
	\$5,765,613.40	DEPARTMENT	
10	\$5,815,611.02	KEAR CIVIL CORPORATION dba EAGLE MOUNTAIN CONSTRUCTION	3100 N. CADEN CT. FLAGSTAFF, AZ 86004

Apparent Low Bidder is 45.4% Under Department Estimate (Difference = (\$2,615,613.40))

ADVERTISEMENT FOR BIDS

BID OPENING: FRIDAY, FEBRUARY 27, 2015, AT 11:00 A.M. (M.S.T.)

TRACS NO PROJ NO TERMINI LOCATION	089 CN 425 SE54901C ER-CCN-0(215)T FLAGSTAFF-CAMERON HI COPELAND LANE TO BRAI		
ROUTE NO.	MILEPOST	DISTRICT	ITEM NO.
US 89	425.8 to 426.7	FLAGSTAFF	72315

The amount programmed for this contract is \$6,600,000. The location and description of the proposed work and the representative items and approximate quantities are as follows:

The proposed work is located in Coconino County on US 89, from MP 425.80 to MP 426.70, approximately five miles north of Flagstaff. The proposed improvements consist of constructing flood mitigation measures between Copeland Avenue and Kevin's Way and constructing a new channel between Kevin's Way and Brandis Way to reduce the potential flooding and closure of US 89. Three sediment trap basins and two detention basins will be constructed along with the necessary culverts and channels to provide the flood mitigation measures. Additional work includes construction of a new 4 barrel 10' x 4' reinforced concrete box culvert, installing guardrail, wood and wire fence, and other miscellaneous work.

REPRESENTATIVE ITEMS	UNIT	QUANTITY
Clearing and Grubbing	Acre	81
Drainage Excavation	Cu.Yd.	260,000
Aggregate Base (Various Classes)	Cu.Yd.	1,200
Asphaltic Concrete (Miscellaneous Structural)	Ton	230
Reinforced Concrete Pipe (Various Sizes and Types)	L.Ft.	550
Concrete Lined Channel	Sq.Yd.	4,300
Structural Concrete (Class S) (RCBC)	Cu.Yd.	270
Reinforcing Steel	Lb.	37,000
Metal Handrail	L.Ft.	2,300
Pavement Marking	L.Ft.	200
Fence (Various Types)	L.Ft.	3,500
Guard Rail, W-Beam, Single Face	L.Ft.	1,900
Guard Rail (Tangent Type)	Each	3
Rip Rap (Various Types)	Cu.Yd.	1,500
Turf Reinforcement Mat (Various Types)	Sq. Yd.	14,000
Contractor Quality Control	L.Sum	1
Provide On The Job Training	Hour	1,000
Construction Surveying and Layout	L.Sum	1

The time allowed for the completion of the work included in this project will be 180 calendar days.

The Arizona Department of Transportation hereby notifies all bidders that pursuant to this advertisement for bids, Disadvantaged Business Enterprises will be afforded full opportunity to submit bids in response to this solicitation and will not be discriminated against on the grounds of race, color, sex, or national origin in consideration for an award.

The minimum contract-specified goal for participation by Disadvantaged Business Enterprises in the work, as a percentage of the total amount bid, shall be 11.50%.

Project plans, special provisions, and proposal pamphlets may be purchased from Contracts and Specifications Section, 1651 W. Jackson, Room 121F, Phoenix, AZ 85007-3217, (602) 712-7221. Plans and bidding documents should be available for sale to bidders within one week following the advertisement for bids. The cost is \$31.00, payable at time of order by cash, check or money order.

Please indicate whether a bid proposal package or a subcontractor/supplier set is desired. An additional fee of \$5.00 will be charged for each set of Special Provisions requested which is not accompanied by the purchase of a related set of project plans. Checks should be made payable to the Arizona Department of Transportation. No refund will be made for plans and specifications returned. We cannot guarantee mail delivery.

This project is eligible for electronic bidding.

Earthwork quantity sheets, if available, may be ordered from the Control Desk of Roadway Design Section at (602) 712-8667. Orders must be placed at least five days prior to bid opening to insure availability. Documents may be picked up and paid for at Contracts & Specifications Section.

No contracting firm will be issued a proposal pamphlet until it has become prequalified. The Application for Contractor Prequalification shall be filed at least 15 calendar days prior to the bid opening date. The Application may be obtained from Contracts and Specifications Section.

No proposal will be accepted from any contractor who is not a duly licensed contractor in accordance with Arizona Revised Statutes 32-1101 through 32-1170.03.

No award will be made to any contractor who is not a duly licensed contractor in accordance with Arizona Revised Statutes 32-1101 through 32-1170.03.

All labor employed on this project shall be paid in accordance with the minimum wage rates shown in the General Wage Decision. These rates have been determined in accordance with the requirements of the law and issued by the Secretary of Labor for this project. The wage scale is on file in Contracts and Specifications Section and copies may be obtained at all reasonable times.

A proposal guaranty in the form of either a certified or a cashier's check made payable to the State Treasurer of Arizona for not less than ten percent of the amount of the bid or in the form of a surety (bid) bond for ten percent of the amount of the bid shall accompany the proposal.

Surety (bid) bonds will be accepted only on the form provided by the Department and only from corporate sureties authorized to do business in Arizona.

Proposal pamphlets shall be submitted only in the envelope provided by the Department to:

Arizona Department of Transportation Intermodal Transportation Division Contracts and Specifications Section 1651 West Jackson Street, Room 121F Phoenix, Arizona 85007-3217

Sealed bids will be received until the hour indicated and then publicly opened and read. No bids will be received after the time specified.

Engineering Specialist:
Construction Supervisor:

William Nanni Steve Monroe (602) 712-6899 (928) 853-5700

STEVE HULL, Engineer-Manager Contracts & Specifications Section

W.N. 089 CN 425 SE54901C January 28, 2015

BID RESULTS

Completion Date:

90 Working Days

The proposed work is located The proposed project is located in Pinal County, in the Town of Florence, at the intersection of SR 79 (Pinal Parkway) and Diversion Dam Road, at MP 134.49 on SR 79, The proposed work consists of installing, a traffic signal and lighting system, including traffic signal and lighting poles and mast arms, traffic signal indications, luminaries, loop detectors, controller equipment, concrete sidewalk, pavement markings and other related work.

Bid Opening Date : 1/30/2015, Prequalification Required, Engineer Specialist : Gutierrez Adrian

	Project No.	Highway Termini	Location	Item
079 PN	134 HX24301C STP-079A(208)T	ORACLE JCT - FLORENCE HIGHWAY, SR 79	SR 79 AT DIVERSION DAM ROAD Tucson District	71214
Rank	Bid Amount	Contractor Name	Address of Contractor	
	\$211,227.60	DEPARTMENT		
1	\$214,974.50	AJP ELECTRIC, INC.	11250 N. CAVE CREEK RD. PHOENIX, AZ 85020	
2	\$217,521.85	ROADWAY ELECTRIC, LLC	2035 W. MOUNTAIN VIEW ROAD PHOENIX, AZ 85021	
3	\$219,741.80	UTILITY CONSTRUCTION COMPANY, INC.	19442 E WARNER ROAD MESA, AZ 85212	
4	\$227,399.00	C S CONSTRUCTION, INC.	22023 N 20TH AVE SUITE A PHOENIX, AZ 85027	
5	\$234,002.83	CONTRACTORS WEST, INC.	1830 W. BROADWAY RD. MESA, AZ 85202	

Apparent Low Bidder is 1.8% Over Department Estimate (Difference = \$3,746.90)

ADVERTISEMENT FOR BIDS

BID OPENING: FRIDAY, OCTOBER 10, 2014, AT 11:00 A.M. (M.S.T.)

TRACS NO	079 PN 134 HX24301C		
PROJ NO	STP-079-A(208)T		
TERMINI	ORACLE JCT – FLOREN	CE HIGHWAY, SR 79	
LOCATION	SR 79 AT DIVERSION DA	AM ROAD	
ROUTE NO.	MILEPOST	DISTRICT	ITEM NO.
SR 79	134.49	TUCSON	71214

The amount programmed for this contract is \$270,000.00. The location and description of the proposed work and the representative items and approximate quantities are as follows:

The proposed work is located The proposed project is located in Pinal County, in the Town of Florence, at the intersection of SR 79 (Pinal Parkway) and Diversion Dam Road, at MP 134.49 on SR 79, The proposed work consists of installing, a traffic signal and lighting system, including traffic signal and lighting poles and mast arms, traffic signal indications, luminaries, loop detectors, controller equipment, concrete sidewalk, pavement markings and other related work.

REPRESENTATIVE ITEMS	UNIT	QUANTITY
Pavement Marking	LFT	6,797
Pole (Type A)	EA	4
Pole Type G, Type K, Type Q	EA	4
Pole Foundation Types G, Type K, Type Q	EA	4
Mast Arms, 20', 35', 40', 45'	EA	6
Electrical Conduit, (2", 21/2", 3", 4") PVC	LFT	525
Electrical Conduit, (2-3") PVC (Directional Drill)	LFT	110
Electrical Conduit, (2-2") PVC	LFT	470
Traffic Signal Face (Types D, F, R)	EA	16
Traffic Signal Mounts (II, III, IV, V, VI, VII, XI)	EA	18
Control Cabinet (ype IV)	EA	1
Meter Pedestal Cabinet	EA	1
Loop Detectors (6x6, 6x50, 6x70)	EA	5
Pre-empt Sensors)	EA	4
Power Supply (Battery Backup)	EA	1
Construction Surveying and Layout	LS	1

The time allowed for the completion of the work included in this project will be 90 working days.

The Arizona Department of Transportation hereby notifies all bidders that pursuant to this advertisement for bids, Disadvantaged Business Enterprises will be afforded full opportunity to submit bids in response to this solicitation and will not be discriminated against on the grounds of race, color, sex, or national origin in consideration for an award.

The minimum contract-specified goal for participation by Disadvantaged Business Enterprises in the work, as a percentage of the total amount bid, shall be **4.4**.

Project plans, special provisions, and proposal pamphlets may be purchased from Contracts and Specifications Section, 1651 W. Jackson, Room 121F, Phoenix, AZ 85007-3217, (602) 712-7221. Plans and bidding documents should be available for sale to bidders within one week following the advertisement for bids. The cost is \$14.00, payable at time of order by cash, check or money order. Please indicate whether a bid proposal package or a subcontractor/supplier set

is desired. An additional fee of \$5.00 will be charged for each set of Special Provisions requested which is not accompanied by the purchase of a related set of project plans. Checks should be made payable to the Arizona Department of Transportation. No refund will be made for plans and specifications returned. We cannot guarantee mail delivery.

This project is eligible for electronic bidding.

Cross sections and/or earthwork quantity sheets, if available, may be ordered from the Control Desk of Roadway Design Section at (602) 712-8667. Orders must be placed at least five days prior to bid opening to insure availability. Documents may be picked up and paid for at Contracts & Specifications Section.

No contracting firm will be issued a proposal pamphlet until it has become prequalified. The Application for Contractor Prequalification shall be filed at least 15 calendar days prior to the bid opening date. The Application may be obtained from Contracts and Specifications Section.

No award will be made to any contractor who is not a duly licensed contractor in accordance with Arizona Revised Statutes 32-1101 through 32-1170.03.

All labor employed on this project shall be paid in accordance with the minimum wage rates shown in the General Wage Decision. These rates have been determined in accordance with the requirements of the law and issued by the Secretary of Labor for this project. The wage scale is on file in Contracts and Specifications Section and copies may be obtained at all reasonable times.

A proposal guaranty in the form of either a certified or a cashier's check made payable to the State Treasurer of Arizona for not less than ten percent of the amount of the bid or in the form of a surety (bid) bond for ten percent of the amount of the bid shall accompany the proposal.

Surety (bid) bonds will be accepted only on the form provided by the Department and only from corporate sureties authorized to do business in Arizona.

Proposal pamphlets shall be submitted only in the envelope provided by the Department to:

Arizona Department of Transportation Intermodal Transportation Division Contracts and Specifications Section 1651 West Jackson Street, Room 121F Phoenix, Arizona 85007-3217

Sealed bids will be received until the hour indicated and then publicly opened and read. No bids will be received after the time specified.

Engineering Specialist: Construction Supervisor: Adrian C Gutierrez Jeremy Moore

(602) 712-8257 (520) 260-2384

STEVE HULL, Engineer-Manager Contracts & Specifications Section

079 PN 134 HX24301C: STP-079-A(208)T: Advertise June 30, 2014: SH:ACG:U/ADV4BID