Oregon Status Report: Marine Reserves Wave Energy



Bob Bailey

Oregon Coastal Management Program

Overview of:

- Marine Reserves Designations
- Ocean Energy Planning
- Marine Mapping

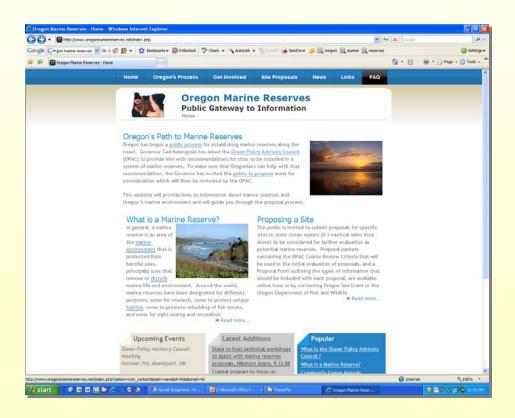
Marine Reserves Key Actions

Governor Executive Order March 2008

- ODFW lead, with OPAC Advice
- STAC Size and Spacing workshop spring 2008
- Ad Hoc Marine Mapping Working Group
- ODFW, Oregon Sea Grant Open Houses
- Public nominations July 1 Sept 30, 2008
- Agency / science review by October 31
- OPAC recommended 6 sites by December 1
- '09 Legislature: budget for implementation (?)

Marine Reserves website:

http://www.oregonmarinereserves.net/

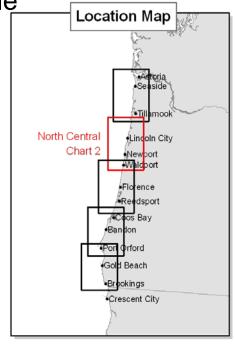


Thematic Chart Series

Biological Resources
Human Use and Management
Seafloor and Shoreline

1:100,000 scale

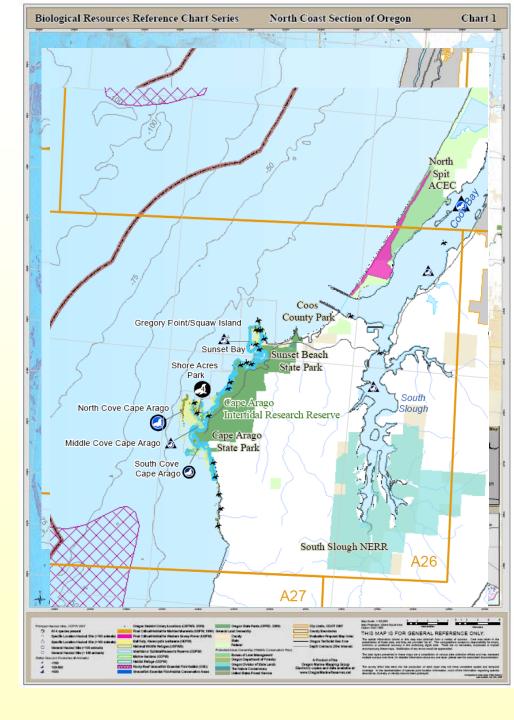
(36x54in).



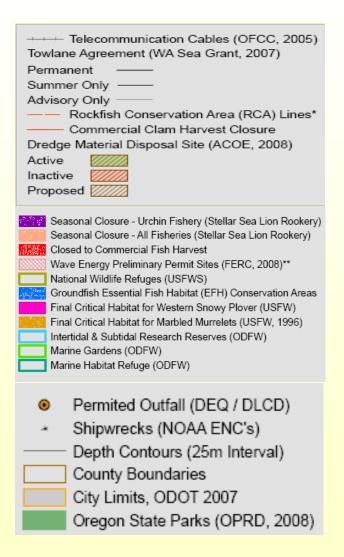


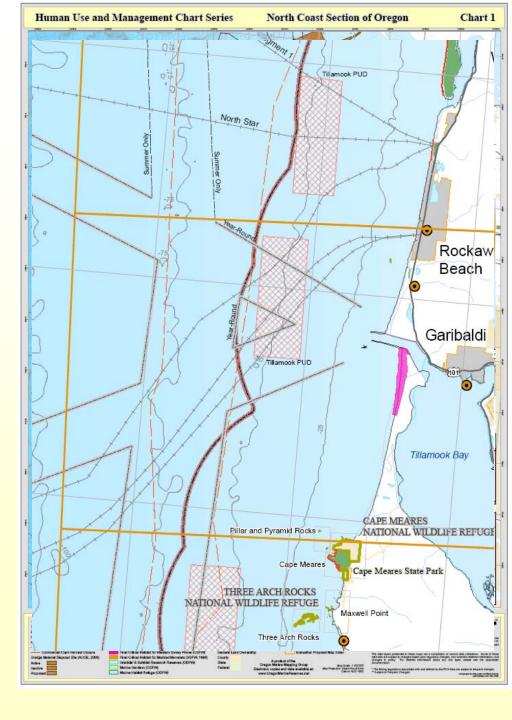
Biological Resources





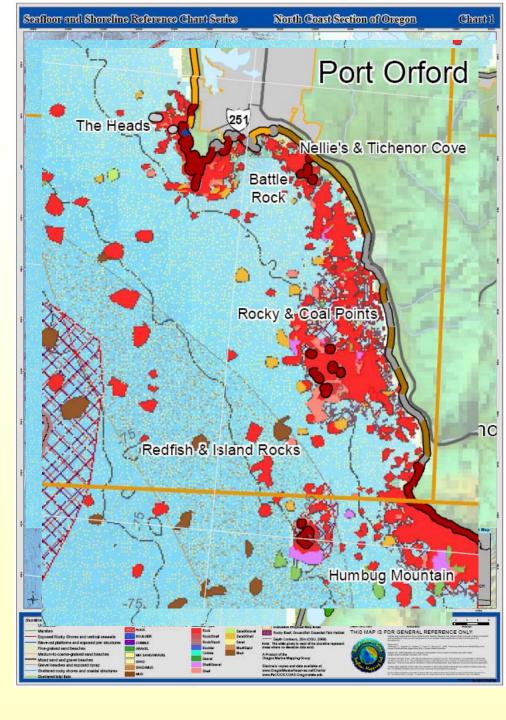
Human Dimension



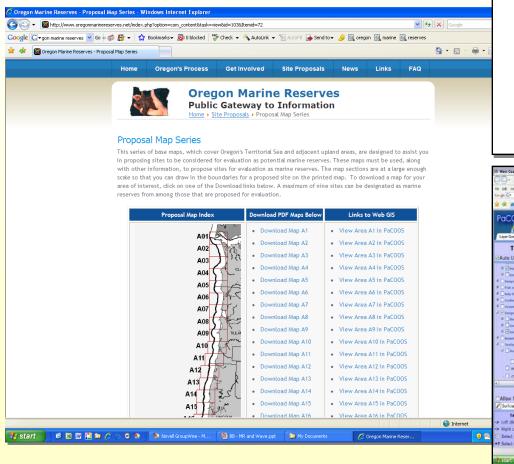


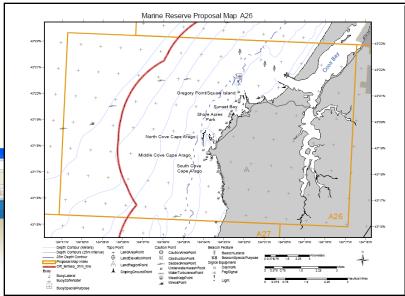
Seafloor & Shoreline





Nomination Map Resources





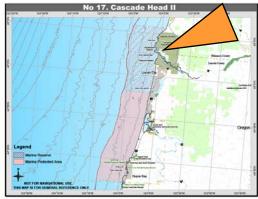




Recommended Marine Reserve Sites

Cannon Beach
Cape Falcon

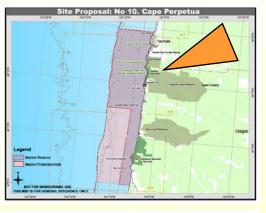




Lincoln City
Cascade Head

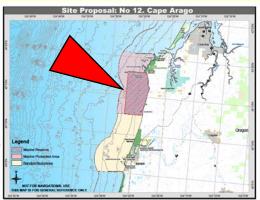
Depoe Bay Otter Crest

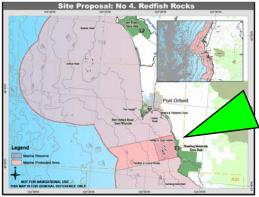




Yachats
Cape Perpetua


Coos Bay Cape Arago





Port Orford Redfish Rocks

Wave Energy
Ocean Renewable Energy



Ocean Energy Status

Great idea!

Lots of concerns!!

Very complicated

Please...

HELP US SAVE OUR FISHING COMMUNITY!



Oregon Fishermen need your help!



The Oregon Dungeness Crab Commission asks you to

BE INFORMED



Oregon Fisherman have contributed billions of dollars to Oregon's economy.

Oregon Dungeness Crab Commission
P.O. Box 1160
964 Central Ave.
Coos Bay, OR 97420
Phone: 541-267-5810

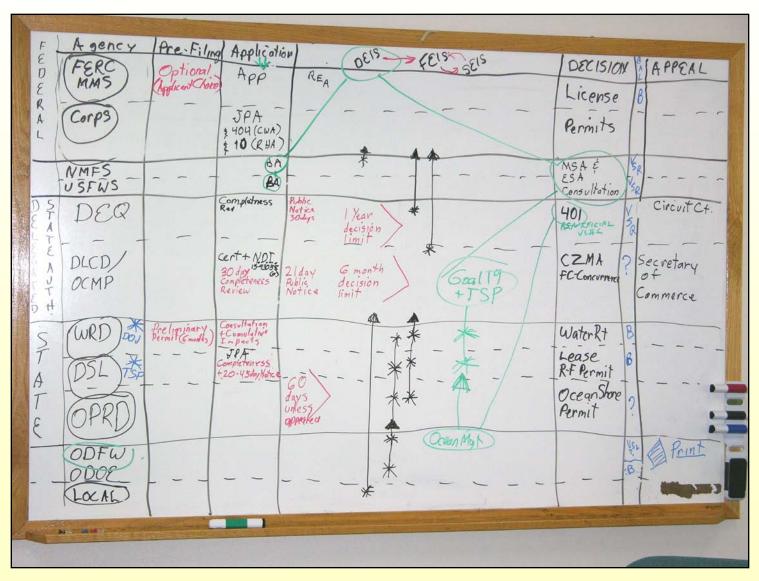
Phone: 541-267-5810 Fax: 541-267-5772 Email: hugh@oregondungeness.org



Ocean Energy Key Uncertainties

- Where? User conflicts
- Effects? Environmental/economic
- State v. Federal requirements
- FERC v. MMS jurisdiction/process
- Agency capacity and expertise
- State approval process

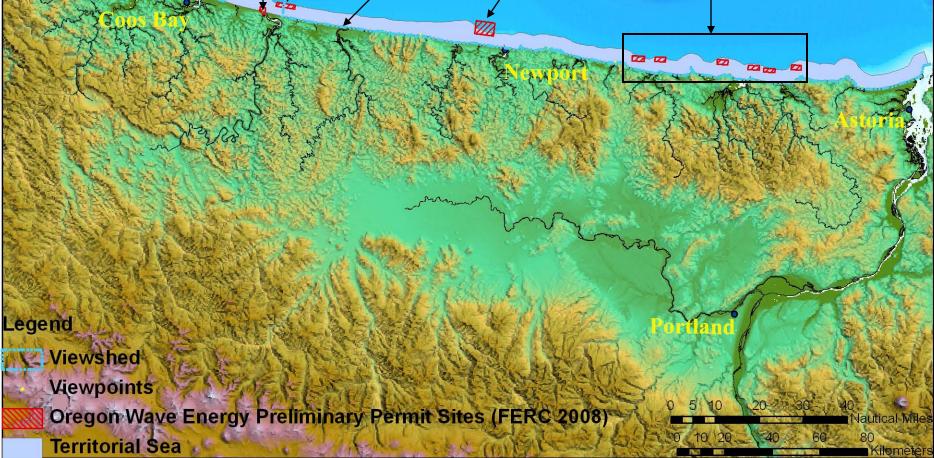
Ocean Energy Procedural Uncertainties



Ocean Energy Key Challenges

- Many moving parts
- Creating new governance framework
- Evolving technology & interest
- Financial constraints on everyone
- Obtaining appropriate information
- Agency capacity and expertise
- High expectations

Oregon Wave Energy Permit Sites Douglas County Lincoln County Bandon Tillamook County Reedsport **Florence** Coos Bay



Permit Status

Tillamook County (active): Preliminary Permit awarded;

Lincoln County: Preliminary Permit offshore Lincoln not awarded.

Florence: Energitech surrendered Preliminary Permit.

Reedsport (active): Ocean Power Technologies finalizing Settlement Agreement will submit Final License Application for a 2.1 MW, 10-buoy project to FERC October 2008 through Traditional Licensing Process (TLP). One buoy to be deployed in 2009; 9 more in 2010. Build-out to 50 MW - major license amendment.

Douglas County (active): Preliminary Permit awarded to <u>County</u> for a 1-3 MW oscillating water column technology attached to South Jetty of the Umpqua River.

Coos Bay (active): Preliminary Permit awarded to Ocean Power Technologies. OPT negotiating with fishers, likely to go through a Settlement process (like Reedsport Project). Will be fully commercial project with buoy deployment beginning 2012.

Bandon: Finavera surrendered Preliminary Permit

Ocean Energy Avenues for Progress

- FERC Settlement Process
- FERC State MOA
- Gov. E.O: State Wave Energy Plan

- Northwest National Marine Renewable Energy Center
- Oregon Ocean Wave Energy Trust

Ocean Energy Avenues for Progress

FERC Settlement Process

- Reedsport project (OPT)
- 24 month "learning experience"
- Stakeholder participation
- Detailed review of many issues
- Ready for signing to support licensing

Ocean Energy FERC Settlement Process

Activity (agent or stressor)	Receptors													╛┃											
EFFECTS OF DEVELOPMENT	Ocean Waves	Ocean Currents	Sediments	Plankton	Fouling Community	Migratory Fish	Forage Fish and Invertebrates	Demersal Fish	Epibenthic Macroinvertebrate	Benthic Infauna	Seabirds	Pinnipeds	Cetaceans												
PHASES of DEVELOPMENT	000	000	Sed	Pla	For	Mig	For	De	Epi	Ber	Sea	Pin	Cet	╛╏											
Emplacement																									
Mooring System																									_
Electrical Transmission Infrastructure							Recept					fisheries. itive effec		L=low	impact,	M=me	edium im	pact, H	=high in	npact, T	J= un kno	wn, ?=:	some u	ncerta	inty
							Activity (agent or stres or)								Receptors										
Operation										١.									8	5					
Mooring System										3			2	e e	_			na ^{b,d}	ng. hovi	Rockfish, Lingcod	les		s'e	<u>0</u>	ance
Buoy or Other Generation Device													igni	SS	Ţij.		puq op	l ii	anc	12	shes		l g	in in	Pacific Sandlance
Electrical Transmission Infrastructure													Market Squid	Dungeness Crab	Pink Shrimp ^b	ž	non lhea	Albacore Tuna ^{b.d}	iles. L	Kfist	adfi	Flatfish	Skates and Rays	Green Sturgeon	fie S
Chemical Coatings													Mar	Dut	Pinl	Sharks	Salmon and Steelhead	₽. 	Smelts, herring, sardines, anchovies	Roc	Other Demersal Roundfishes	Flat	Ska	g	Pac
							Mooring System L L L							T	Emplac	ement	Y	Y	Y	T	Y	Y	Y	Y I	Y
Decommissioning							Electrical Transmission Infrastructure L L L							L	L	L	L	L	L	L	L	L	L	L	I
Buoy or Device Removal															Opera										
<u> </u>							Mooring System & benthic habitat (shell mounts) Buov or Other Generation Device						H+	H	M+	M+ M+	M ^g	M+ M+	L	H+	H+	M ⁿ	L	Н	L
Transmission Infrastructure Removal										Infrastru		IF)	L	M?	L	H	H?	L	L	M?	M?	L	Н	H	I
Anchor Removal or Decommissioning							Chem	ical Coat	ings				L	Н	L	L	Н	L	L	М	М	M	L	L	L
								and Curi	ent Atte	nuation			U	U	U	U	U	U	U	U	U	U	U	U	U
							Acous	stics					L D	L ecommi	L ssionin	o H/	L	M	M?	M?	L	L	L	L	
							Buoy or Device Removal L L							L	L	L	L	L	L	L	L	L	L	L	L
										ture Rem				M		L	M	L	L	М			М		
							Anche	or Remov	al or De	commissi	oning		M	M	M tine Ma	L	M	L	L	M	M	M	М	М	M
							Routine Maintenance																		
							Doryteuthis opalescens (formerly Lotigo opalescens) Low vulnerability given our understanding of the current wave energy structures and technology Sea-run rainbow trout, Oncorhynchus mykiss Thumus alalunga Ophrodon elongates								*Ammodytes hexapterus * positive effect for adults, negative for juveniles * positive or negative effect, varies with species										

Ocean Energy FERC-Oregon MOU

Provides for:

Short–Term Experimental & Pilot Projects

- Coordinated Review and Schedule
- Stakeholder Involvement–Adaptive Management

State Comprehensive Plan

Incorporated into Oregon Coastal Mgt. Program

Damage to Fish and Wildlife

Ocean Energy Governor's Executive Order 3/2008

Directs DLCD: to prepare a "wave energy plan" by 12/1/2009;

- amend Territorial Sea Plan;
 - -Submit to NOAA as CZP amendment.

Ocean Energy Wave Energy Planning

- Stakeholder planning process;
 - OPAC working group (policy framework)
 - Broad "rule-making" work group
- Build on existing state authorities;
- Add new policies and process;
- Add new spatial component.

Ocean Energy Wave Energy Planning

Fisheries Mapping and Valuation

Fisherman interviews through local fisherman groups

Confidentiality is a big concern

Basis for determining "Important Fishery Areas" to be protected under Goal 19 and Territorial Sea Plan

Ocean Energy Avenues for Progress

Northwest National Marine Renewable Energy Center

Oregon Wave Energy Trust

Marine Mapping & GIS

Territorial Sea Mapping Group

Began in Fall 2007

Very active Spring-Summer-Fall 2008

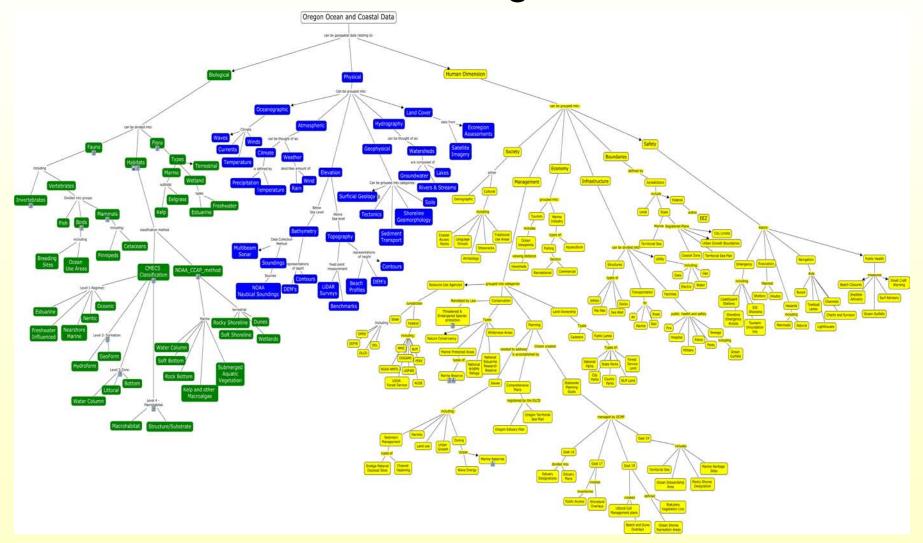
Goal: information to the public to support Marine Reserves Process

State/Federal/NGO/Academic team

DLCD NOAA Coastal Fellow leadership

Multiple data sets in three thematic areas

Marine Mapping Data Structure for Oregon Marine GIS



Marine Mapping

To Support Ocean Energy Planning

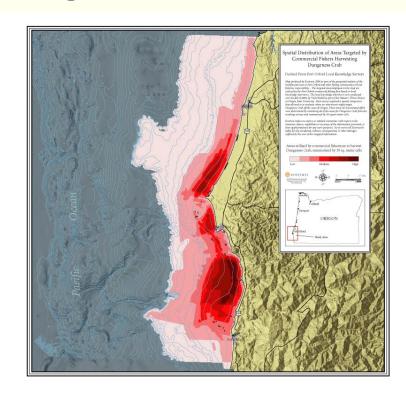
Fisheries Mapping

Summer, Fall 2009

Fisherman Organizations in five ports

Federal, State, NGO Funds

Valuation assessments



Marine Mapping

To Support Multiple Planning Uses

Seafloor Mapping in Territorial Sea

Summer 2009

NOAA Charting (~25%)

State Funding (~25%)

