NOS Hydrographic Survey Bottom Sample Recovery

Daniel Neumann

National Oceanic and Atmospheric Administration 1315 East-West Highway, Station 6715 Silver Spring, Maryland 20910 USA dan.neumann@noaa.gov 301-713-2698 Ext. 123

NGDC Map Service http://www.ngdc.noaa.gov/mgg/bathymetry/hydro.html

The Plan

- Complete geographic position, display and bottom sample counts for the verified HSMDB
- Retain <u>prioritized bottom sample</u> sources
 S-57 in CARIS HOB File
 - "M" Log Sheets
 - Descriptive Report bottom sample tables
 - Charted seabed types

Hydrographic Survey Meta Data Base (HSMDB)

- The HSMDB is oracle based data base of hydrographic survey meta data which can queried and displayed
- Only verified HSMDB surveys audited H surveys H08000 to present
 F surveys F00200 to present
 All D and W surveys
- HSMDB Rap Sheets supported the audit

Sample S57 Text File

US 0008241246 00001,SBDARE,Point,32-49-11.73288N,079-54-23.33700W, NATSUR=4, SORDAT=20070200,SORIND=US,US,graph,chart 11524, NATQUA=UNKNOWN,NINFOM=Retain as charted

The geographic position 32 degrees 49 minutes 11.73288 seconds latitude 79 degrees 54 minutes 23.3337 seconds longitude

NATSUR=4 Nature of Surface is "broken" (Allowed values for attribute NATSUR are 1-fine 2-medium 3-coarse 4-broken 5-sticky 6-soft 7-stiff 8-volcanic 9-calcareous 10-hard

Survey identifier not given in example but can be extracted

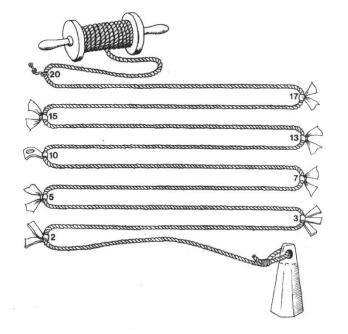
Sample "M" Log

NOAA FORM 75-44 (11-72) OCEANOGRAPHIC LOG SHEET - BOTTOM SEDIMENT DATA										U.S. DEPARTMENT OF COMMERCE M NATIONAL OCEANIC AND ATMOSPHERIC ADMINISTRATION						
VESSEL		PROJ. N	ο,	YEAR						CHECKE	DBY	DATE CHECKED	2			
PEIRCE S-	283	S-E40)4-PE-84	84	F	E-20-2	-84			BM	1	6-19-84				
Fix no.		SAMPLE	SANDLE POSITION		WEIGHT	AP- PROX.	LENGTH	COLOR			REMA	REMARKS				
XERIAL XXXX	DATE	LATITUDE	LONGITUDE	DEPTH Ft	OF SAM- PLER	PENE- TRA- TION	OF CORE	OF SEDI- MENT	FIELD DESCRIPTI	ON	(Unusual conditions, cutter, stat. no., type slope, plain, disposi	REMARKS nuauel conditions, cohesiveness, dented itter, stat. no., type of bottom relief i.e., ope, plain, disposition, etc.)				
6817	15.Jun1984	16/22	16/03	40.6	501bs.			gy	M, fne S							
6818	"	16/08	17/09	40.1				gy	M							
6819	11	15/55	18/23	39.3				gy	M. fne_S				-			
6820	11	15/38	19/33	40.1	"			gy	M				1_			
6821	"	13/55	17/53	56.7				gy	M							

Sample DR Bottom Sample Table


CHART I	POSITION	DELETE CHARTED	CHART		
LATITUDE	LONGITUDE	ΒΟΤΤΟΜ ΤΥΡΕ	Воттом Тур		
17" 57' 48" N	066" 38' 01" W	h	М		
17° 57' 38" N	066" 38' 21" W	rky *	M ²		
17" 57' 07" N	066" 38' 17" W	h	М		
17* 57* 06" N	066° 38' 30" W	rky	Sh, G		
17" 58' 41" N	066" 38' 17" W	h	М		
17° 58' 18" N	066* 38' 13" W	h	М		

Hand Lead Lines





Mud Sampler Grab Sampler

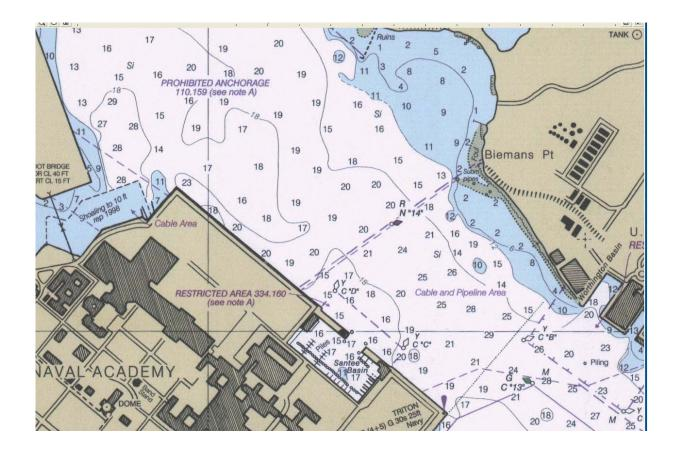




OSI Bottom Sample Designation	Latitude (NAD83)	Longitude (NAD83)	Depth (meters)	Description
BS-1	26.0536514	80.07783911	57.3	Fine sand, light grey



Bottom Samples From Sample Nautical Chart



Recap Sample Bottom Sample Sources

Source	<u>Priority</u>
S57	1
"M" Log	2
Descriptive Report table	3
Charted bottom samples	4

HSMDB Rap Sheet Two Tiered Bottom Sample Display

HYDROGRAPHIC SURVEY H09429 RAP SHEET

Y -	-														
1	PROJECT DATE	APPROVAL	LDATE	FIELD NUM	BER SHEET	PR	PROJECT NUMBER(SURVEY)			FIELD UNIT					
1	19740208 19750415 WH-		WH-40-2-7	74 None		No Information			USC&GS Ship WHITING (S329)			Chief of Party Scal			
N A		6													
	SUBLOCALITY	OCALITY PROJECT NAME		ME	VERTICAL DAT	UM	UM HORIZONTAL DATUM			VERTICAL UNITS VE		ERTICAL RESOLUTION		PROJECTION	
d No Information East o		East of S	f Sapelo Island, Georgia		MLW		North American Datum 1927		Fee	Feet		1		Unk	nown
EF	ERENCES														
and a second									SURVEY PURPOSE						
Junction Surveys Prior Surveys			eys	Electronic Navigation Charts				Update Nautical Chart(s))	NOAA Program			
_		L SQUARE	TOT		SELECTED		LINEAR NM BOT	том	SQUARE NM DRAG			LINEAR NM O			ttom nples
Info	rmation No In	formation	No Infor	mation	No Information		No Information		No Information			No Information		5 (Smit	hsonia
NSCHEME VERTICAL VERTICAL BEAM M			MAIN	EAR NM ISCHEME TIBEAM	MAXIMUM PERCENT MULTIBEAM COVERAGE		M/	LINEAR NM MAINSCHEME SIDESCAN		MAXIMUM PERCENT SIDESCAN COVERAGE		MAXIMUM PERCENT LIDAR COVERAGE			
No I	nformation	No Infor	mation	No In	No Information		No Information		- No Information No		- No Info	Vo Information N		lo Information	
N .	NAVIGATIO	N. AND	TIDES -												
		USCG DGPS			ound Velocity Pr	ofiles	Tide Stati	on	ide Note	Tide Zo	oning	CO-0	OPS Tide	Station M	lap
CEG	SION, AND		E				a Marina a de la consecuencia					(III) Storage a			
-	NATIONAL ARCHIV			VISTRATION				N	GDC ARCHIVE	DATES					
ion DR ARCHIVE				Construction of the second second	DR ARCHIV	E MI	MRSID ARCHIVE		and the second second second second	COMPANY OF THE PROPERTY OF THE		PROCESSED DATA T		OTAL DA	TA SI
	No Information									tion No Information N		No Information No Information			

Survey	Sample	Latitude	Longitude	Description	Source	orig. datum	
H09429	SD00008039.01	31.38667	-81.07333	SAND FINE BROWN, SHELL BROKEN	NMNH	unkn	
H09429	SD00008040.01	31.475	-80.905	SAND FINE GRAY, SHELLS BROKEN	NMNH	unkn	
H09429	SD00008041.01	31.57667	-80.98333	SAND FINE GRAY, SHELLS BROKEN	NMNH	unkn	
H09429	SD00008042.01	31.58667	-80.79333	SAND FINE GRAY, SHELLS	NMNH	unkn	
H09429	SD00009754.01	31.38667	-80.79	SAND COARSE BROWN, SHELLS	NMNH	unkn	

More of the Plan

- Develop methodology and tools to de-conflict bottom sample source count and NGDC display
- When no bottom samples have been collected, the user is referred to charted bottom samples

Summary

- Complete bottom sample audit on verified portion of HSMDB
- Develop de-conflict methodology and tools
- Verify that each HSMDB survey has bottom sample information from best source
- Go farther back after verified portion of HSMDB is completed