





Validation of SNPP NUCAPS trace gas EDRs: O₃, CO, and CO,

Nicholas R. Nalli^{1,2}, Q. Liu², C. Tan^{1,2}, A. Gambacorta³, C. D. Barnet³, F. Iturbide-Sanchez^{1,2}, J. W. Smith^{3,4}, X. Xiong^{1,2}, et al.

¹IMSG, Rockville, Maryland, USA

²NOAA/NESDIS/STAR, College Park, Maryland, USA

³STC, Columbia, Maryland, USA

⁴National Research Council, Washington, DC, USA

College Park, Maryland, USA August 2016

Acknowledgments





- The NOAA Joint Polar Satellite System (JPSS-STAR) Office (M. D. Goldberg, L. Zhou, et al.) and the NOAA/STAR Satellite Meteorology and Climatology Division (F. Weng and I. Csiszar).
- SNPP Sounder EDR Validation Dataset collection
 - NOAA AEROSE: E. Joseph, V. R. Morris, M. Oyola (HU/NCAS); D. Wolfe (NOAA/ESRL)
 - AEROSE works in collaboration with the NOAA PIRATA Northeast Extension (PNE) project (R. Lumpkin, G. Foltz and C. Schmid), and is supported by the NOAA Educational Partnership Program (EPP) grant NA17AE1625, NOAA grant NA17AE1623, JPSS and STAR
 - CalWater/ACAPEX: R. Spackman (STC); R. Leung (PNNL); C. Fairall, J. Intrieri (NOAA); N. Hickmon, M. Ritsche, A. Haruta, and the ARM Mobile Facility 2 (AMF2)
 - NASA Sounder Science Team: E. Olsen (for his expertise and assistance with the AIRS v6 EDR products), T. Pagano, E. Fetzer (NASA/JPL)
 - World Ozone and Ultraviolet Radiation Data Centre (WOUDC) data contributors (DWD-GRUAN, & INPE, & KNMI, & NASA-WFF, & SMNA. http://www.woudc.org
 - SHADOZ: Southern Hemisphere ADditional Ozonesondes (A. Thompson et al.)
- NUCAPS validation effort (past and present): M. Wilson, T. King, W. W. Wolf, A.K. Sharma (STAR)

Outline





- JPSS Sounder Trace Gas EDR Cal/Val Overview
 - JPSS Level 1 Requirements
 - Validation Hierarchy
 - NUCAPS Algorithm
 - v1.5 (operational, CrIS nominal res)
 - v1.8.1. (CrIS full-res)
- NUCAPS IR Ozone Profile EDR Product Evaluation
 - v1.5 (operational)
 - Global Focus Day
 - Ozonesonde ensemble
 - v1.8.1 (CrIS full-res)
 - Global Focus Day

- NUCAPS Trace Gas EDR Product Evaluation Versus AIRS v6 (Preliminary)
 - Basic Methodology
 - Carbon Monoxide (CO)
 - v1.5 (operational)
 - v1.8.1 (full-res CrIS)
 - Carbon Dioxide (CO₂)
 - v1.5 (operational)
 - v1.8.1 (full-res CrIS)
- Summary and Future Work

JPSS Specification Performance Requirements CrIS Trace Gas EDR Uncertainty (O₃, CO, CO₂, CH₄)





CrIS Infrared Trace Gases Specification Performance Requirements							
PARAMETER	THRESHOLD	OBJECTIVE					
O ₃ (Ozone) Profile Precision, 4–260 hPa (6 statistic layers)	20%	10%					
O ₃ (Ozone) Profile Precision, 260 hPa to sfc (1 statistic layer)	20%	10%					
O ₃ (Ozone) Profile Accuracy, 4–260 hPa (6 statistic layers)	±10%	±5%					
O ₃ (Ozone) Profile Accuracy, 260 hPa to sfc (1 statistic layer)	±10%	±5%					
O ₃ (Ozone) Profile Uncertainty, 4–260 hPa (6 statistic layers)	25%	15%					
O ₃ (Ozone) Profile Uncertainty, 260 hPa to sfc (1 statistic layer)	25%	15%					
CO (Carbon Monoxide) Total Column Precision	35%, or full res mode 15%	3%					
CO (Carbon Monoxide) Total Column Accuracy	±25%, or full res mode ±5%	±5%					
CO ₂ (Carbon Dioxide) Total Column Precision	0.5% (2 ppmv)	1.05 to 1.4 ppmv					
CO ₂ (Carbon Dioxide) Total Column Accuracy	±1% (4 ppmv)	NS					
CH ₄ (Methane) Total Column Precision	1% (≈20 ppbv)	NS					
CH₄ (Methane) Total Column Accuracy	±4% (≈80 ppmv)	NS					

Source:

(L1RD, 2014, pp. 45-49)

Validation Methodology Hierarchy

(e.g., Nalli et al., JGR Special Section, 2013)





1. Numerical Model (e.g., ECMWF, NCEP/GFS) Global Comparisons

- Large, truly global samples acquired from Focus Days
- Useful for sanity checks, bias tuning and regression
- Limitation: Not independent truth data

2. Satellite Sounder EDR (e.g., AIRS, ATOVS, COSMIC) Intercomparisons

- Global samples acquired from Focus Days (e.g., AIRS)
- Consistency checks; merits of different retrieval algorithms
- Limitation: Similar error characteristics; must take rigorous account of averaging kernels of both systems (e.g., Rodgers and Connor, 2003)

3. Conventional RAOB Matchup Assessments

- WMO/GTS operational sondes launched ~2/day for NWP
- Representation of global zones, long-term monitoring
- Large samples after a couple months (e.g., Divakarla et al., 2006; Reale et al. 2012)
- Limitations:
 - Skewed distribution toward NH-continents
 - Mismatch errors, potentially systematic at individual sites
 - Non-uniform, less-accurate and poorly characterized radiosondes
 - RAOBs assimilated , by definition, into numerical models

4. Dedicated/Reference RAOB Matchup Assessments

- Dedicated for the purpose of satellite validation
 - Known measurement uncertainty and optimal accuracy
 - Minimal mismatch errors
 - Atmospheric state "best estimates" or "merged soundings"
- Reference sondes: CFH, GRUAN corrected RS92/RS41
 - Traceable measurement
 - Uncertainty estimates
- Limitation: Small sample sizes and limited geographic coverage
- E.g., ARM sites (e.g., Tobin et al., 2006), AEROSE,
 CalWater/ACAPEX, BCCSO, PMRF

5. Intensive Field Campaign *Dissections*

- Include dedicated RAOBs, some not assimilated into NWP models
- Include ancillary datasets (e.g., ozonesondes, lidar, M-AERI, MWR, sunphotometer, etc.)
- Ideally include funded aircraft campaign using IR sounder (e.g., NAST-I, S-HIS)
- Detailed performance specification; state specification; SDR cal/val; case studies
- E.g., SNAP, SNPP-1,-2, AEROSE, CalWater/ACAPEX, JAIVEX, WAVES, AWEX-G, EAQUATE

NOAA Unique Combined Atmospheric Processing System (NUCAPS) Algorithm (1/2)



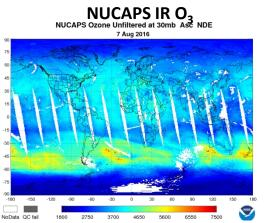


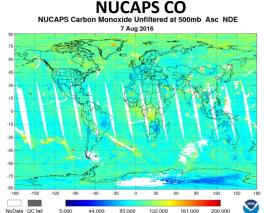
Operational algorithm

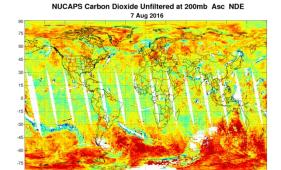
- Unified Sounder Science Team (AIRS/IASI/CrIS) retrieval algorithm (Susskind, Barnet and Blaisdell, IEEE 2003; Gambacorta et al., 2014)
- Global non-precipitating conditions
- Atmospheric Vertical Temperature,
 Moisture Profiles (AVTP, AVMP) and
 trace gas (O₃, CO, CO₂, CH₄)
- Validated Maturity for AVTP/AVMP,
 Sep 2014

Users

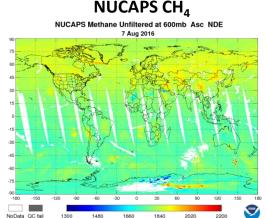
- Weather Forecast Offices (AWIPS)
 - Nowcasting / severe weather
 - Alaska (cold core)
- NOAA/CPC (OLR)
- NOAA/ARL (IR ozone, trace gases)
- TOAST (IR ozone)
- Basic and applied science research (e.g., Pagano et al., 2014)
 - Via NOAA Data Centers (e.g., CLASS)
 - Universities, peer-reviewed pubs







NUCAPS CO₂



Long Term Monitoring

http://www.star.nesdis.noaa.gov/jpss/EDRs/products_Soundings.php http://www.ospo.noaa.gov/Products/atmosphere/soundings/nucaps/index.html

NOAA Unique Combined Atmospheric Processing System (NUCAPS) Algorithm (2/2)





NUCAPS Offline Code Versioning

- Version 1.5
 - Current operational system
 - Runs on nominal CrIS spectral resolution data
- Version 1.8.1
 - Offline experimental algorithm
 - Runs on CrIS full spectral resolution data
 - Uses conventional regression algorithm for the IR/MW first guess (as opposed to MW retrieval as in v1.7 full-res)
 - Upgrades
 - Updated IR radiative transfer algorithm (RTA) bias correction coefficients (based on the best combination resulted after testing the use of several atmospheric states and trace gaseous profiles)
 - o IR emissivity threshold decreased from 1.05 to 1.0 in the temp_cris.nl namelist.
 - Replaced the Taylor expansion to the Exponential formula in the fasttau_co2.F program.
 - Updated MW bias correction (as in v1.6)
 - Updated MW RTA model error coefficients (as in v1.6)
 - Removal of MW channel 16 (as in v1.6)

From the Critical Design Review (CDR) Meeting 4 February 2016

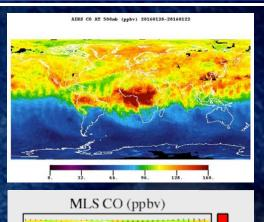


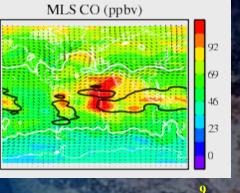




Validation of Products NUCAPS EDR: Trace Gases (1/2)

- Satellite Intercomparisons (Hierarchy Method #2)
 - » Aqua AIRS (NASA A-Train)
 - Launched in 2002, the satellite sounder community has the experience of 13+ years of AIRS processing and AIRS has been well tested and validated
 - The Aqua satellite is in the same orbit as SNPP, thereby facilitating collocations with SNPP CrIS/ATMS
 - AIRS produces the same trace gas products as NUCAPS: O₃, CO, CO₂, CH₄
 - » Orbiting Carbon Observatory (OCO)-2 (NASA A-Train)
 - Launched in July 2014
 - Provides CO₂ observations
 - » Microwave Limb Sounder (MLS) (NASA A-Train)
 - Launched in July 2004
 - Provides CO observations











Validation of SNPP NUCAPS trace gas EDRs

IR OZONE PROFILE EDR

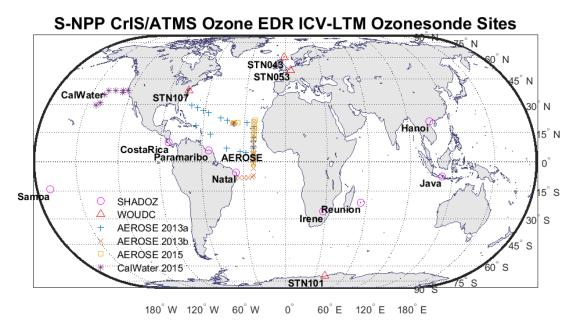
IR Ozone Profile EDR Validation (1/8)

In Situ Truth Datasets





- **Collocated ozonesondes** for O₃ (ozone) profile EDR
 - **Dedicated Ozonesondes**
 - NOAA AEROSE (Nalli et al. 2011)
 - CalWater/ACAPEX 2015
 - Sites of Opportunity
 - **SHADOZ** (Thompson et al. 2007)
 - Costa Rica
 - Hanoi
 - Irene
 - Java
 - Natal
 - Paramaribo
 - Reunion
 - American Samoa
 - WOUDC
 - STN043
 - STN053
 - STN107
 - STN101



IR Ozone Profile EDR Validation (2/8)

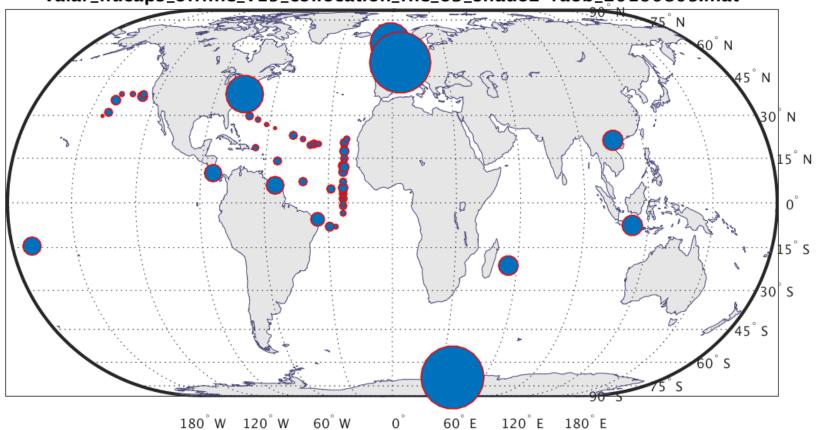


VALAR Ozonesonde-FOR Collocation Sample (n = 6024)

Geographic Histogram (Equal Area)


FOR Collocation Criteria: $\delta x \le 125$ km, $-240 < \delta t < +120$ min

valar_nucaps_offline_v15_collocation_file_o3_shadoz-raob_20160805.mat



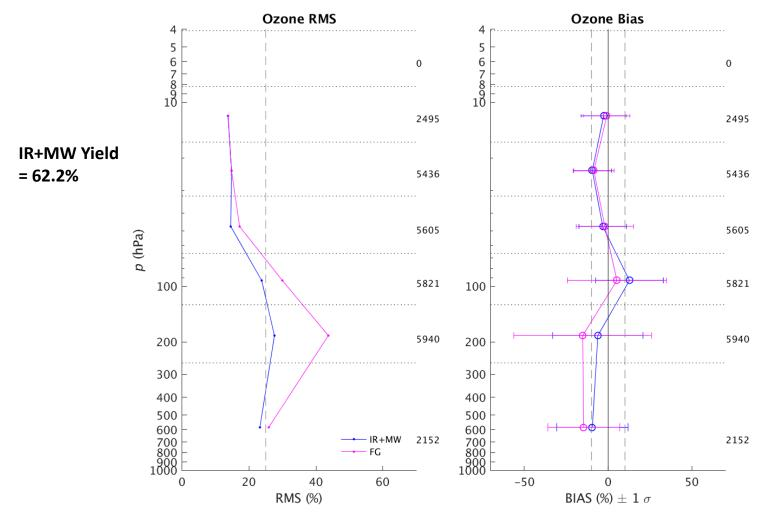
IR Ozone Profile EDR Validation (3/8)







Retrieval and A Priori First Guess

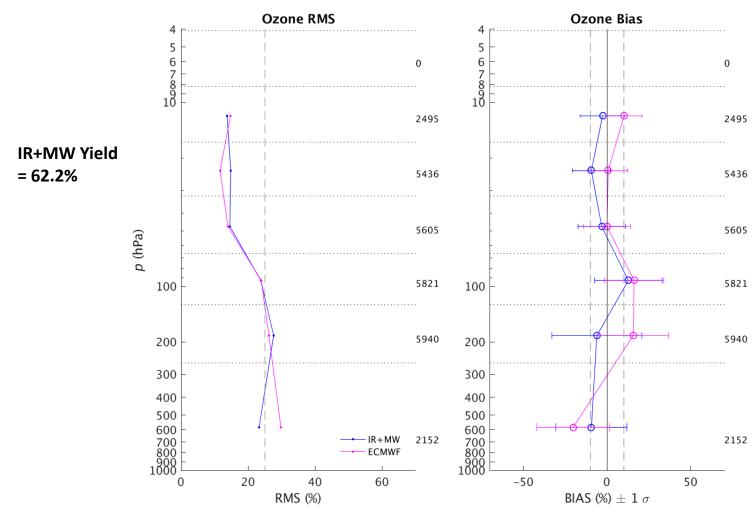


IR Ozone Profile EDR Validation (4/8)





Retrieval and **ECMWF**



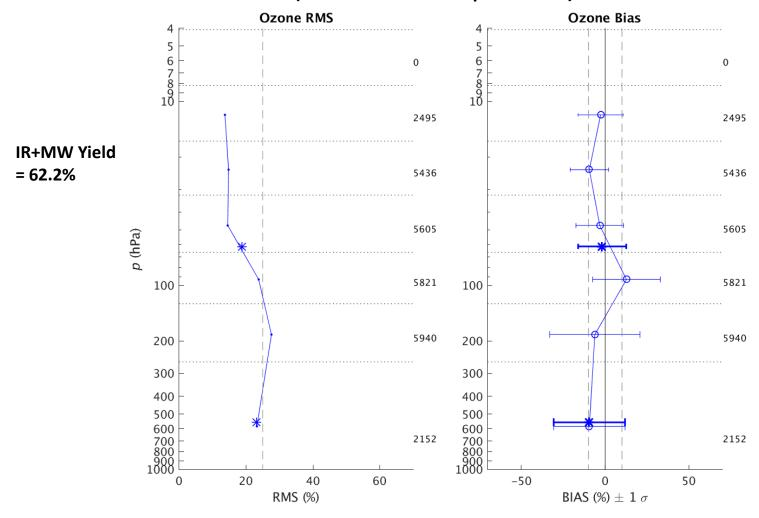
IR Ozone Profile EDR Validation (5/8)





* Broad-Layer Statistics

(Per JPSS Level 1 Requirements)



IR Ozone Profile EDR Validation (6/8)



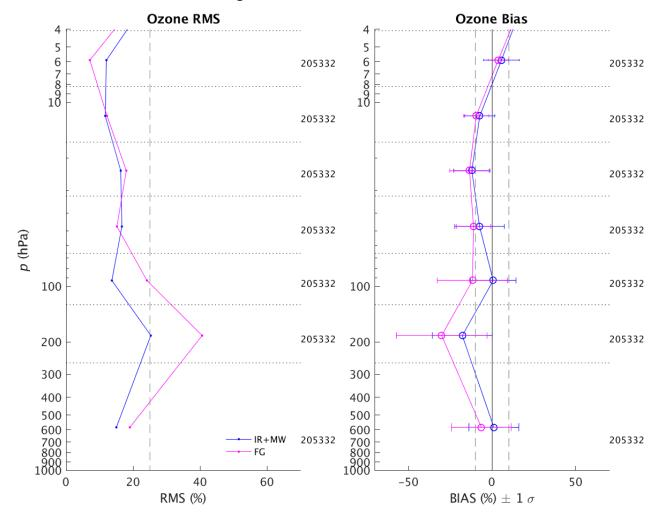


NUCAPS Offline (v1.5) versus Global Focus Day 17-Feb-2015

O₃ Versus ECMWF

IR+MW First Guess

NUCAPS v1.5 Yield = 63.4%



IR Ozone Profile EDR Validation (7/8)



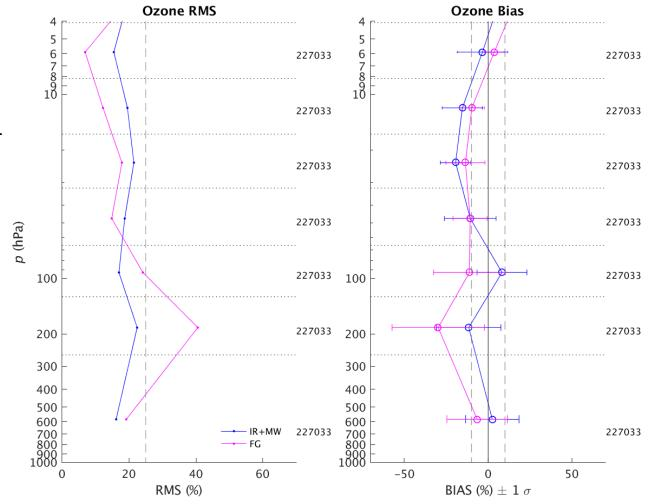


NUCAPS Offline (v1.8.1) versus Global Focus Day 17-Feb-2015


O₃ Versus ECMWF



NUCAPS v1.8.1 Yield = 70.1%



IR Ozone Profile EDR Validation (8/8)

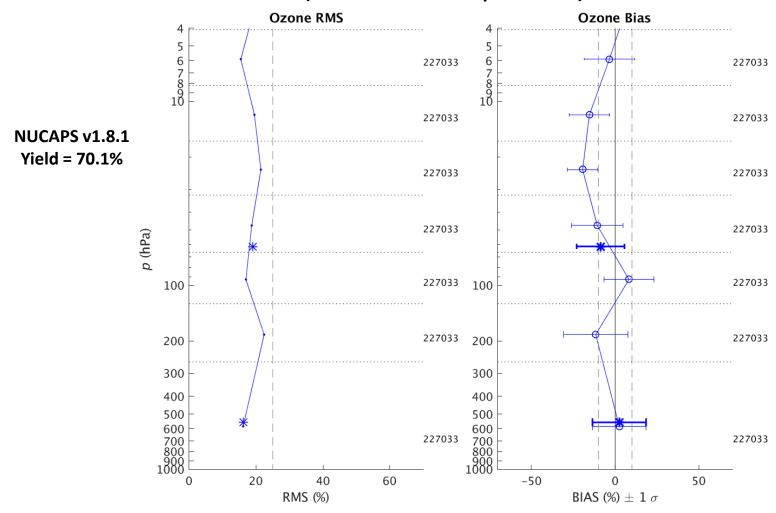


17

NUCAPS Offline (v1.8.1) versus Global Focus Day 17-Feb-2015

* Broad-Layer Statistics

(Per JPSS Level 1 Requirements)









Validation of SNPP NUCAPS trace gas EDRs

CARBON MONOXIDE (PRELIMINARY)

Basic Methodology for CO and CO₂





- The AIRS v6 standard products were obtained for the global Focus day 17 February 2015
 - Total column integrated CO and CH₄
 - The AIRS Team provided us offline runs for CO₂
- AIRS and NUCAPS were divided into ascending (ASC) and descending (DES) orbits
- Linear interpolations of FOR (lat/lon)
 were then performed for each orbit
 (ASC and DES) to create a one-to-one
 correspondence of collocation data
 points
 - AIRS CO was interpolated to NUCAPS
 - NUCAPS CO₂ was interpolated to the more sparse AIRS

- NUCAPS offline runs for global Focus Day 17
 February 2015
 - v1.5 (nominal CrIS res)
 - v1.8.1 (full CrIS res)
- For NUCAPS CO, profile EDRs on 100 RTA layers are integrated to obtain total column abundances (molecules/cm2) according to Nalli et al. (2013)

$$\Sigma_{x}(z) \equiv \int_{z_{t}}^{z} N_{x}(z') dz'$$

$$\Longrightarrow \Sigma_{x}(z) \approx \Sigma_{x,\mathcal{L}} \equiv \sum_{\mathcal{L}}^{n_{\mathcal{L}}} \overline{N}_{x,\mathcal{L}} \delta z_{\mathcal{L}}$$

with stats being computed relative to the AIRS v6 total column product

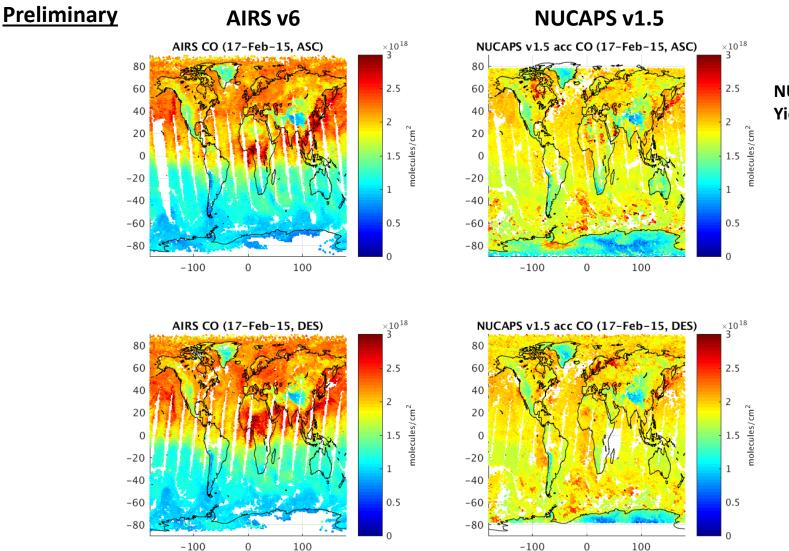
 For NUCAPS CO₂, stats are performed simply for atmospheric column averages (in PPMV)

Total Column Carbon Monoxide (CO) EDR (1/2)





17 Feb 2015 Focus Day, NUCAPS v1.5 and AIRS v6 Accepted Cases

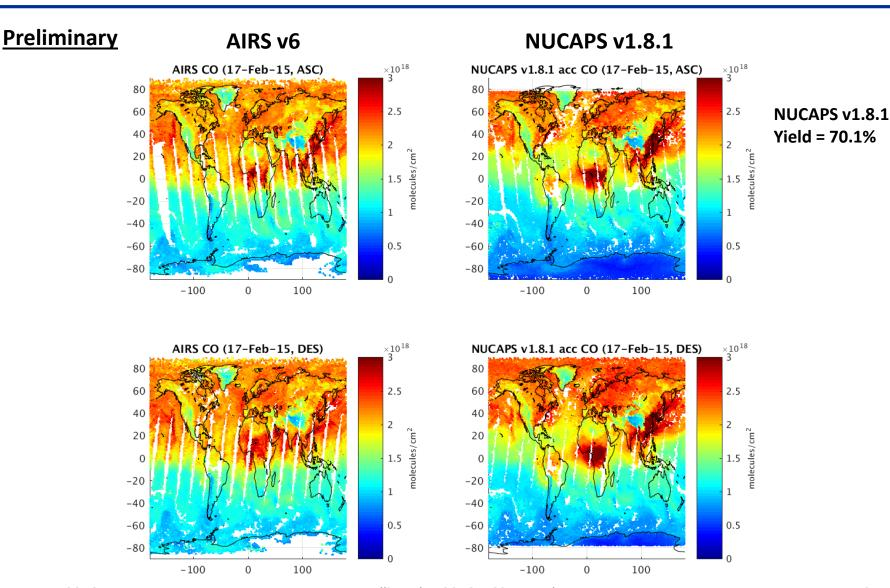


Total Column Carbon Monoxide (CO) EDR (2/2)





17 Feb 2015 Focus Day, NUCAPS v1.8.1 and AIRS v6 Accepted Cases



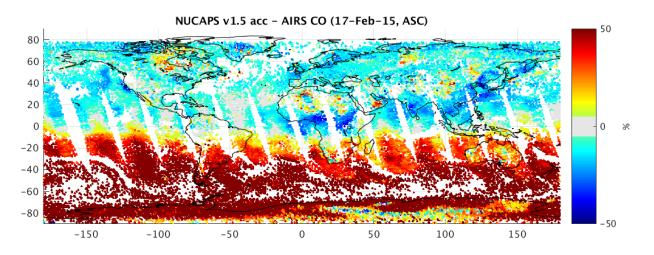
NUCAPS v1.5 CO - AIRS v6 CO

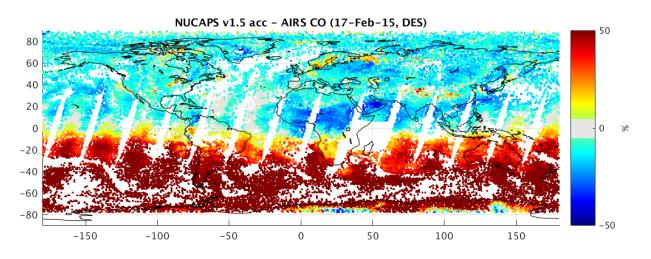
17 Feb 2015 Focus Day, Accepted Cases



Preliminary

NUCAPS v1.5 (Nominal CrIS Resolution)





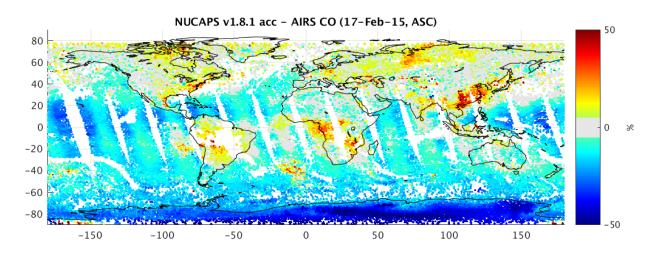
NUCAPS v1.8.1 CO - AIRS v6 CO

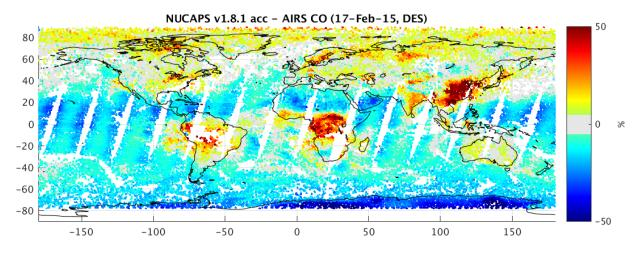
17 Feb 2015 Focus Day, Accepted Cases



Preliminary

NUCAPS v1.8.1 (Full CrIS Resolution)









Validation of SNPP NUCAPS trace gas EDRs

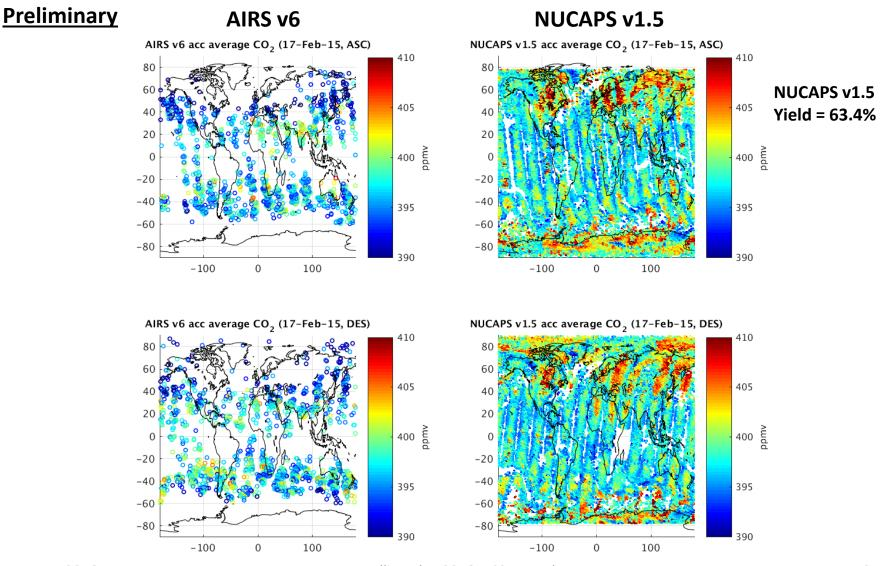
CARBON DIOXIDE (PRELIMINARY)

Mean Column Carbon Dioxide (CO₂) EDR (1/2)

TESDIO STATE OF THE PROPERTY O



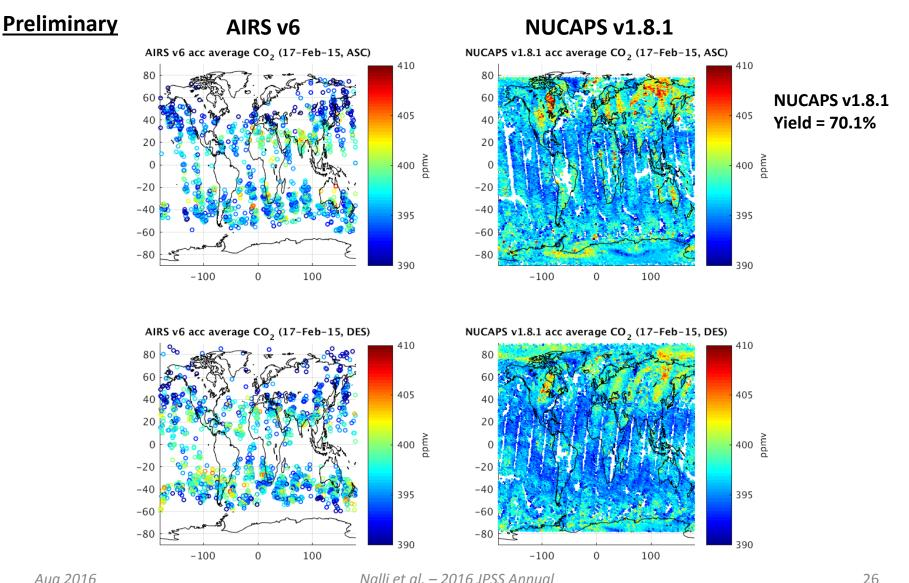
17 Feb 2015 Focus Day, NUCAPS v1.5 and AIRS v6 Accepted Cases



Mean Column Carbon Dioxide (CO₂) EDR (1/2)



17 Feb 2015 Focus Day, NUCAPS v1.8.1 and AIRS v6 Accepted Cases



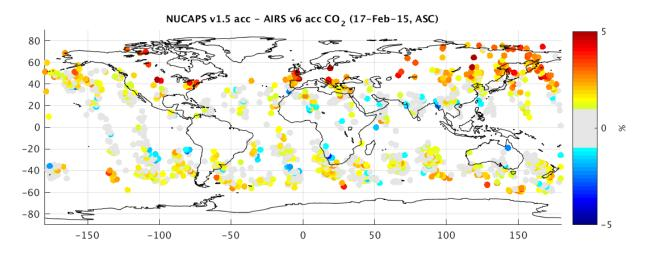
NUCAPS v1.5 CO₂ – AIRS v6 CO₂

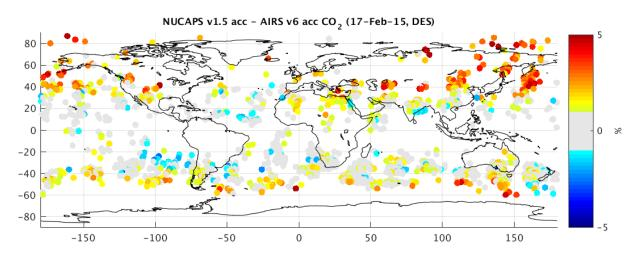
17 Feb 2015 Focus Day, NUCAPS and AIRS Accepted Cases



Preliminary


NUCAPS v1.5 (Nominal CrIS Resolution)





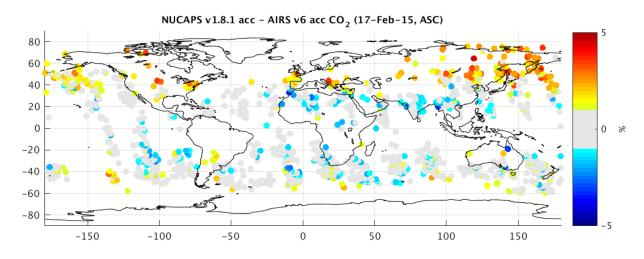
NUCAPS v1.8.1 CO₂ – AIRS v6 CO₂

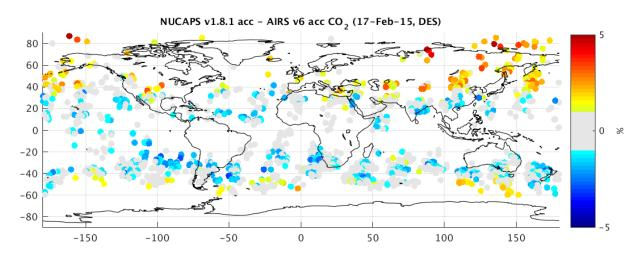




Preliminary

NUCAPS v1.8.1 (Full CrIS Resolution)





Preliminary Global Statistics NUCAPS versus AIRS (accepted cases)





	V1.5 CrIS Nom Res			V1.8.1 CrIS Full Res		
Trace Gas EDR	BIAS (%)	STD (%)	RMS (%)	BIAS (%)	STD (%)	RMS (%)
CO (asc)	+21.7 (±25.0)	41.5 (35.0)	46.8	-10.3 (±5.0)	28.1 (15.0)	17.8
CO (des)	+11.0 (±25.0)	33.4 (35.0)	35.1	-3.2 (±5.0)	14.8 (15.0)	15.7
CO ₂ (asc)	+0.9 (±1.0)	1.1 (0.5)	1.4	+0.2 (±1.0)	1.1 (0.5)	1.4
CO ₂ (des)	+0.8 (±1.0)	1.2 (0.5)	1.5	- 0.2 (±1.0)	1.2 (0.5)	1.4

O₃, CO, CO₂ Trace Gas Summary





- The NUCAPS IR ozone (O₃) profile EDR products are shown to meet JPSS Level 1 requirements
 - The offline v1.5 (nominal CrIS resolution) ozone EDR has reached "Validated Maturity" based upon coarse/broad layer statistical analyses versus
 - Collocated global ozonesondes, including dedicated ozonesondes (Validation Hierarchy Method #4)
 - Global Focus Day (17 February 2015) ECMWF output (Validation Hierarchy Method #1)
 - The offline v1.8.1 (full CrlS resolution) also meets Level 1 requirements based upon coarse/broad layer statistical analyses versus
 - Global Focus Day ECMWF output
 - Statistics are comparable to the ozonesonde-validated NUCAPS v1.5
- For validation of NUCAPS carbon monoxide (CO) and carbon dioxide (CO₂) EDRs, we rely on satellite EDR Intercomparisons (Validation Hierarchy Method #2) versus collocated AIRS v6
 - AIRS flown on Agua is in the same orbit as SNPP and is thus ideal for collocations with SNPP
 - NUCAPS v1.5 CO and CO₂ retrievals meet the relaxed JPSS Level 1 requirements for BIAS
 - NUCAPS v1.5 and v1.8.1 CO descending orbit currently meet JPSS Level 1 requirements
- Future Work
 - Perform "spot-checks" of AIRS and NUCAPS EDRs using in situ datasets of opportunity
 - Utilize a larger data sample (e.g., month) for the CO₂ validation, apply other techniques for QA (e.g., considering DOF, applying AKs, etc.)
 - Further optimization of NUCAPS full-resolution algorithm
 - Investigate improvements in the ozone a priori







SNPP NUCAPS Validation

THANK YOU! QUESTIONS?