

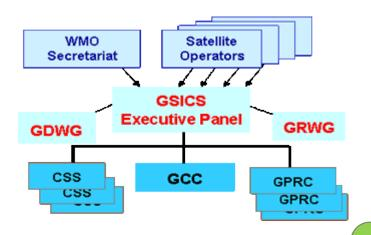
# GSICS Research Working Group (GRWG)

Dohyeong Kim, Chair Tim Hewison, Vice Chair

GSICS Users' Workshop, College Park, 11 August 2016

## **GRWG Structure**





**NOAA GPRC** 

**User Support** 

- Operation
- Data
- Web
- •

Research

- UV
- VIS
  - Lunar
  - DCC
  - **.**...
- IR
- MW

http://gsics.wmo.int/gsics-structure.html

GSICS Research Working Group
Chair: Dohyeong Kim

Vice-Chair: Tim Hewison

Vice-Chair: Scott Hu

UV Sub-Group Chair: Rose

Munro

VIS/NIR Sub-Group

Chair: Dave Doelling

IR Sub-Group

Chair: Tim Hewison

Microwave Sub-Group

Chair: Ralph Ferraro

## **Annual Meeting**



- Every March since 2007
- Monday: Mini Conference
- Tuesday: Agency and WG Briefing

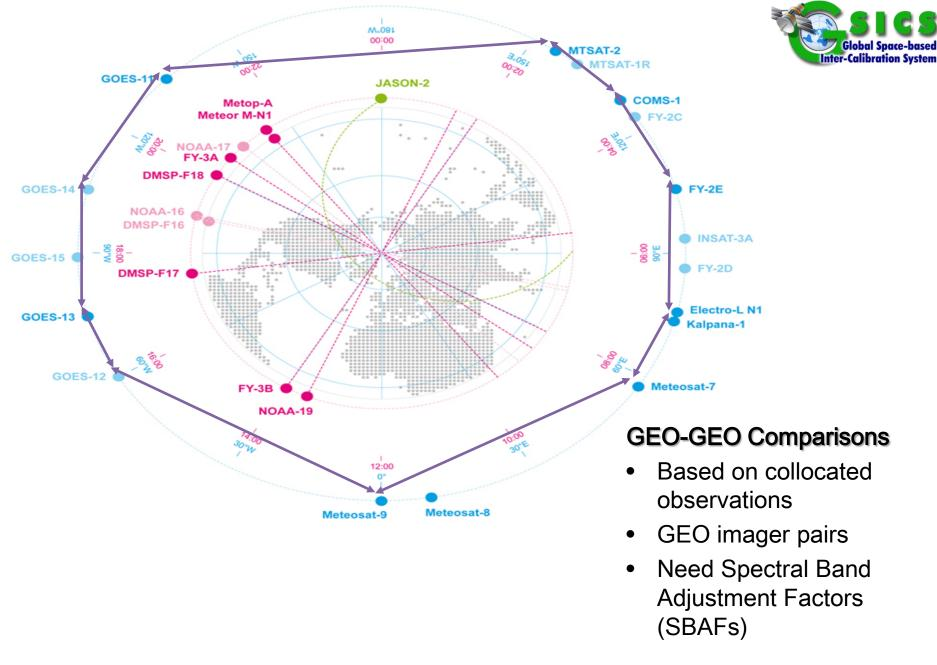
- Wednesday: GRWG & GDWG split
- Thursday: GRWG & GDWG split
- Friday: Summary and Actions

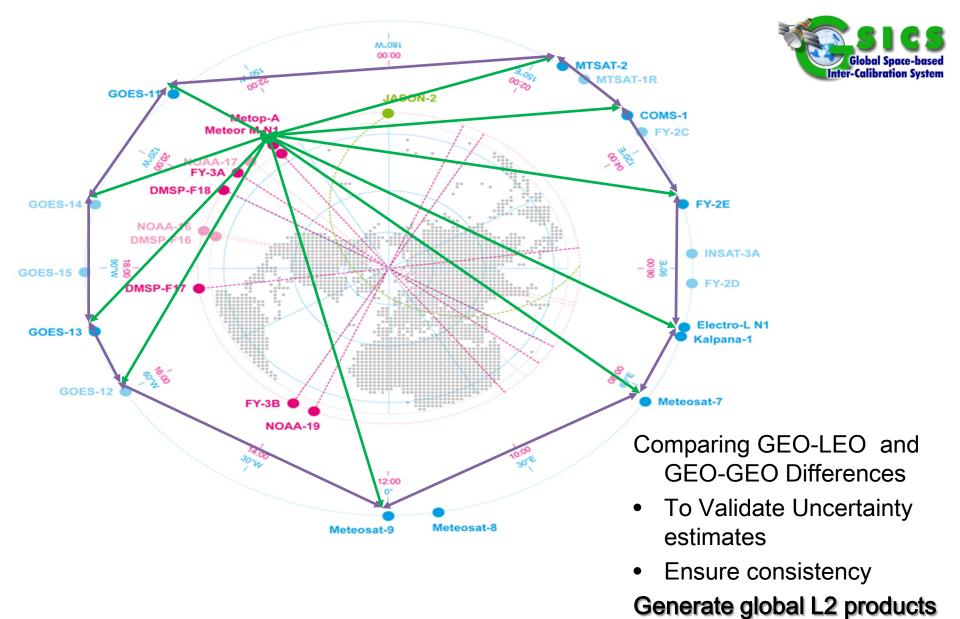


## 

	1411111	Control Agenda		
		Chair: Larry Flynn	Gio Inter-Ca	bal Space-b libration Sy
9:00 Tim Hewison	EUMETSAT	Introduction to Mini Conference & GSICS	1a	0:20
9:20 Chu Ishida	JAXA	Welcome to JAXA	1b	0:10
9:30 Yoshiteru Kitamura	JMA	Welcome address	1c	0:10
9:40 Dave Doelling	NASA	CLARREO Pathfinder	1d	0:20
10:00 Rob Roebeling	EUMETSAT	FIDUCEO - Defining FCDR uncertainties	1e	0:20
10:20		Coffee break		0:30
10:50 Hu Xiuqing "Scott"	CMA	Progress on ground-based lunar observations	1f	0:20
11:10 Fred Wu	NOAA	Lunar radiance calibration	1g	0:20
11:30 Toru Koyama	AIST	Lunar calibration based on SELENE/SP data	1h	0:20
11:50		Lunch Break		1:10
		Chair: Misako Kachi		
13:00 Fougnie Bertrand	CNES	Toward a wider use of the moon for in-flight characterization	1i	0:20
13:20 Seongick Cho	KIOST	Operation and Calibration of GOCI	1j	0:20
13:40 Hiroshi Murakami	JAXA	Himawari-8 Ocean Color and Aerosol	1k	0:20
14:00 Yukio Kurihara	JAXA	Himawari-8 SST	11	0:20
14:20 Hiroshi Murakami	JAXA	Calibration activities of GCOM-C/SGLI	1m	0:20
14:40 Kei Shiomi	JAXA	Calibration activities of GOSAT	1n	0:20
15:00		Coffee break		0:30
15:30 Takeo Tadono	JAXA	Calibration activities of ALOS/AVNIR2 PRISM	10	0:20
15:50 Takeshi Motooka	JAXA	Calibration activities of ALOS-2/PALSAR	1p	0:20
16:10 Takeshi Masaki	JAXA	Calibration activities of TRMM & GPM Radars	1q	0:20
16:30 Marehito Kasahara	JAXA	Calibration activities of GCOM-W/AMSR2	1r	0:20
16:50 Ralph Ferraro	NOAA	Intercalibration on ATMS and SAPHIR	1s	0:20
17:10 Shengli Wu (Remote)	CMA	Intercalibration on the FY3/MWRI	1t	0:20
17:30 Takashi Maeda	JAXA	Intercalibration of AMSR2 and PMWs	1u	0:20
17:50 Likun Wang	NOAA	New SNO LoS based fast/acccurate algorithm	1v	0:20
18:10 All		Discussion		0:20
18:30		END		

Date 2017-03-TBD	Group GRWG/GDWG	Topics Annual GRWG+GDWG Meeting - Location TBC			
2017-01	GRWG VIS/NIR - S.Wagner	Lunar Inter-Calibration Double-difference between MODIS/VIIRS and GIRO - Seb to re-scope			
2016-12	GRWG MW Subgroup	Microwave Sub-Group web meeting			
2016-12	GRWG VIS/NIR	Joint web meeting with IVOS, ACSG on use of SBAF tool			
2016-12	GRWG IR Subgrou	IR Reference Traceability Report - Review progress - including draft error budgets			
2016-11	GDWG - M.Takahashi	NetCDF generation framework			
2016-10	GDWG - P. Miu	GSICS Working Groups' Actions Tracking Tool Requirements and Discussion			
2016-10	GRWG VIS/NIR	Publications on DCC algorithm and results			
2016-??	GRWG - T. Hewison	Scoping inter-calibration opportunities using NWP bias monitoring statistics - including Ignatov, ECMWF, UKMO, RR, Reale			
2016-??	GRWG+GDWG - GCC	GRWG/GDWG web meeting on User Requirements (maybe not needed?)			
2016-??	GRWG UV Subgroup	Ultraviolet Sub-Group web meeting			
2016-??	GRWG VIS/NIR - D.Doelling	Web Meeting with IVOS and ACC/ACSG: reference solar spectrum to convert from radiance to reflectance + SBAF tool?			
2016-??	GRWG+GDWG - GCC	GRWG/GDWG web meeting on instrument performance monitoring			
2016-09-08	GRWG IR Subgroup	IR Reference Traceability Report - Define channel binning and spectral conversion methods			
2016-08-30	GRWG VNIR Subgroup	Lunar Calibration			
2016-08-11	Users	2016 GSICS Users Workshop			
2016-07-26	GRWG MW Subgroup	Microwave Sub-Group web meeting			
2016-07-05/06	GRWG MW - Cheng-Zhi Zou	CEOS-GSICS Microwave Coordination Meeting			
2016-06-21	GRWG IR Subgroup	IR Reference Traceability Report - Agree structure, authors and templates			
2016-04-21	GRWG MW Subgroup	Microwave Sub-Group web meeting			
2016-02-29/03- 04	GRWG/GDWG	Annual GRWG+GDWG Meeting at Tsukuba, Japan			
2016-02-04	GRWG - VIS/NIR - D.Doelling	DCCs, Combining VIS methods, Agenda for Annual Meeting			
2016-01-06	GRWG - MW Subgroup	Update on MW calibrations and standards, preparation for GRWG+GDWG Annual Meeting			
2015-12-03	GRWG+GDWG - R.Roebeling	Instrument Information Landing Pages for OSCAR			
2015-11-03	GRWG VIS/NIR	DCC - Plotting Tool Requirements, GPPA Review, Latest Ray-matching results			
2015-10-08/09	GRWG UVSG	Joint Meeting of GRWG UV and WGCV Atmospheric Composition Sub-Groups			

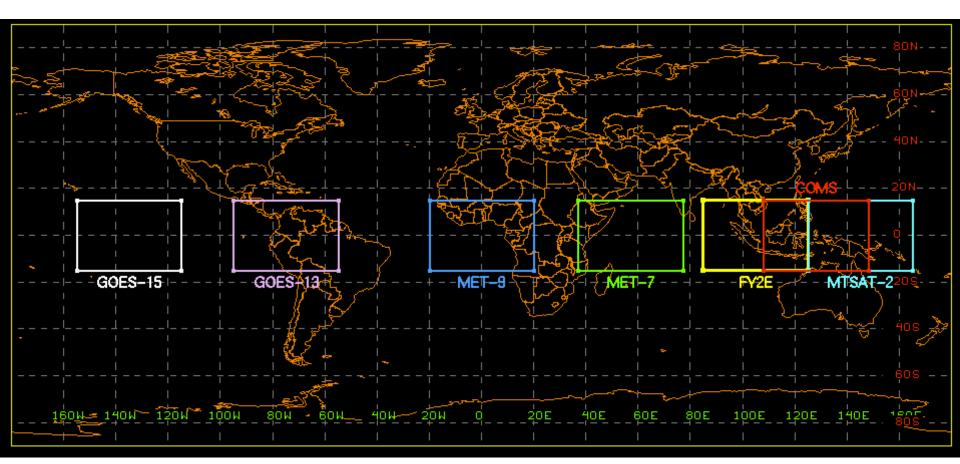






## **GEO DCC Domain**

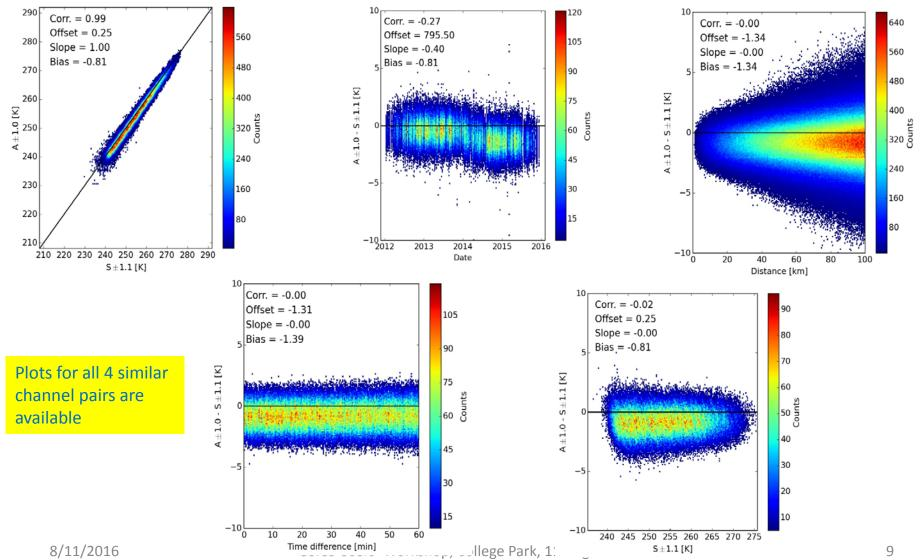
±15° latitude and ±20°E-W longitude from a GEO's sub-satellite point.



GOES-15	GOES-13	MET-9	MET-7	FY2E	COMS	MTSAT-2
<b>Orbit</b> 135°W	75°W GSICS Use	<b>OW</b> rs' Workshop, Col	57°E lege Park, 11 Aug		128°E	145°E 8

## **SAPHIR-ATMS Comparison**



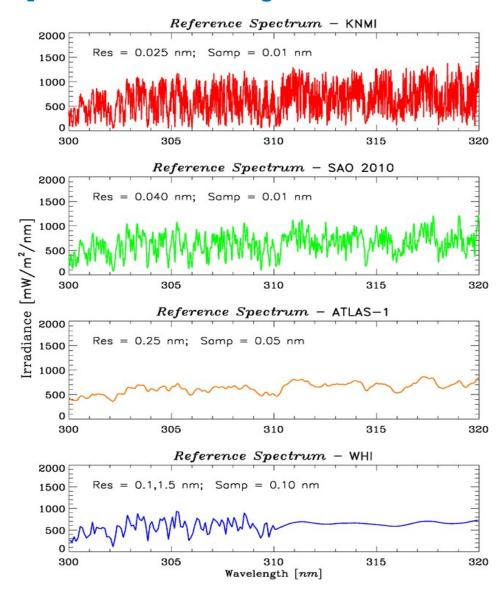


Ferraro, 2016 GSICS Annual Meeting

## Solar UV Spectra Project



- Same spectral region (300-320 nm) and absolute scale used for all panels in this figure.
- Effect of bandpass change between KNMI and SAO is apparent, even with same input data set.
- Satellite measurements (bottom two panels) have lower resolution.
- WHI spectrum shows change in original instrument resolution when SIM data begin at 310 nm.



#### Global Space-based Inter-Calibration System

### Interaction with CEOS

#### Joint GRWG-UVSG and CEOS WGCV-ACSG Meeting

- Joint Meeting for GSICS Research Working Group UV Sub-Group (GRWG-UVSG) and C EOS Working Group on Calibration and Validation – Atmospheric Composition Sub-Group (CEOS WGCV-ACSG)
  - ✓ NOAA/NCWCP, College Park, MD
  - ✓ 8-9 October 2015
  - ✓ User survey to assess the most appropriate focus for GRWG-UVSG

#### Joint GRWG-MWSG and CEOS WGCVMWSG Meeting

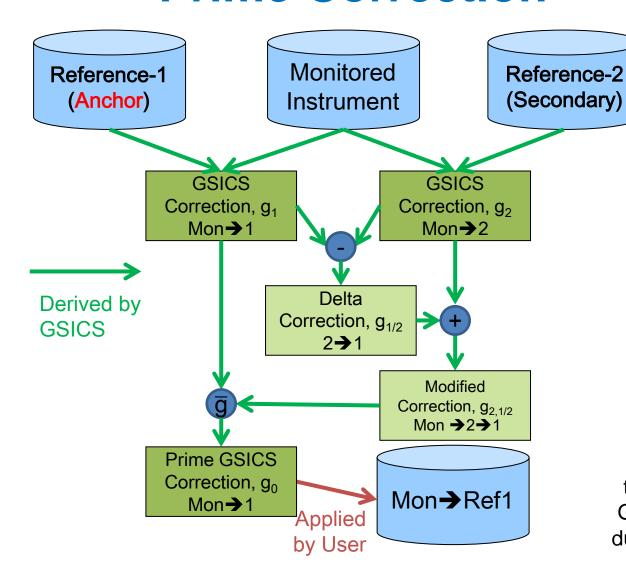
- Joint Meeting for GSICS Research Working Group Microwave Sub-Group (GRWG-MWSG) and CEOS Working Group on Calibration and Validation Microwave Sub-Group (CEOS WGCV-MWSG)
  - ✓ National Space Science Center, Chinese Academy of Sciences, Beijing, China
  - ✓ 6-7 July 2016
  - ✓ Cal/Val of S-NPP ATMS and FY-3 MWTS/MWRI/MHTS.
  - ✓ Inter-calibration involving ATMS, SAPHIR, AMSU-B, SSM/T-2, COSMIC RO.

#### Joint GRWG and CEOS WGCV for the climate monitoring

[Action] The GRWG Chair to invite the CEOS WGCV to work on a joint statement on procedures, best practices and calibration resources required to ensure consistency of data records through accurate and homogeneous calibration, as an input to the Architecture for Climate Monitoring from Space



### **Prime Correction**



# Correcting the Corrections and Blending References

Action:
GRWG.2016.3e.1:
Tim Hewison to
consider revising
terminology used in
the current "Primary
GSICS Corrections",
during demonstration
phase (closed)

## **Summary**



- Overview of GSICS Research Working Group (GRWG) activities.
- Examples of GRWG sub-group activities.
- More details in the sessions for MW, IR, VIS, and UV.



## **BACKUP**



# GSICS Research Working Group (GRWG)



#### **Overview**

- Introduction
- GSICS Research Working Group
- Sub-Group
  - IR, VIS/NIR, MW, UV
- Issues for GSICS Users

## · Monday Mife GRANG GDWG Annual Meeting

- Tuesday: Sub-Group Briefing Report + Agency Reports(Plenary)
- Wednesday: GRWG: Plenary + IR Sub-Group, GDWG
- Thursday: GRWG: VIS/NIR Sub-Group (Lunar + DCC) + UV Sub-Group, GDWG
- Friday: Wrap-up(Plenary)



Himawari-8 Ocean Color and Aerosol

Calibration activities of GCOM-C/SGLI

Calibration activities of ALOS/AVNIR2 PRISM

Calibration activities of TRMM & GPM Radars

New SNO LoS based fast/acccurate algorithm

Calibration activities of ALOS-2/PALSAR

Calibration activities of GCOM-W/AMSR2

Intercalibration on ATMS and SAPHIR

Intercalibration of AMSR2 and PMWs

Intercalibration on the FY3/MWRI

Calibration activities of GOSAT

1k

11

1m

1n

10

1p

1q

1r

1s

1t

1u

1v

0:20

0:20

0:20

0:20

0:30

0:20

0:20

0:20

0:20

0:20

0:20

0:20

0:20

0:20

		Mini	Conference Agenda		1169
			Chair: Larry Flynn	Glob	al Space-bas
9:00	Tim Hewison E	EUMETSAT	Introduction to Mini Conference & GSICS	1a	0:20
9:20	Chu Ishida	JAXA	Welcome to JAXA	1b	0:10
9:30	Yoshiteru Kitamura	JMA	Welcome address	1c	0:10
9:40	Dave Doelling N	NASA	CLARREO Pathfinder	1d	0:20
10:00	Rob Roebeling E	EUMETSAT	FIDUCEO - Defining FCDR uncertainties	1e	0:20
10:20			Coffee break		0:30
10:50	Hu Xiuqing "Scott"	CMA	Progress on ground-based lunar observations	1f	0:20
11:10	Fred Wu	NOAA	Lunar radiance calibration	1g	0:20
11:30	Toru Koyama A	AIST	Lunar calibration based on SELENE/SP data	1h	0:20
11:50			Lunch Break		1:10
			Chair: Misako Kachi		
13:00	Fougnie Bertrand (	CNES	Toward a wider use of the moon for in-flight characterization	1i	0:20
13:20	Seongick Cho	KIOST	Operation and Calibration of GOCI	1j	0:20

Himawari-8 SST

Coffee break

Discussion

13:40 Hiroshi Murakami

14:20 Hiroshi Murakami

14:00 Yukio Kurihara

15:30 Takeo Tadono

15:50 Takeshi Motooka

16:30 Marehito Kasahara

17:10 Shengli Wu (Remote)

16:10 Takeshi Masaki

16:50 Ralph Ferraro

17:30 Takashi Maeda

17:50 Likun Wang

18:10 All

14:40 Kei Shiomi

15:00

JAXA

JAXA

JAXA

JAXA

JAXA

**JAXA** 

JAXA

JAXA

NOAA

CMA

**JAXA** 

NOAA

## **Future GRWG/GDWG Meeting**

- Full schedule of monthly web meetings
  - Published on GSICS Development Wiki
- 2017 GRWG/GDWG Annual Meeting
  - Possible host in North America



#### **Overview**

- Introduction
- GSICS Research Working Group
- Sub-Group
  - IR, VIS/NIR, MW, UV
- Issues for GSICS Users



## **GRWG Chairing**

**GSICS** Research Working Group

**Chair: Dohyeong Kim** 

Vice-Chair: Tim Hewison

Vice-Chair: Scott Hu

**UV Sub-Group** 

Chair: Rose Munro VIS/NIR Sub-Group

Chair: Dave Doelling

IR Sub-Group

Chair: Tim Hewison

Microwave Sub-Group

> Chair: Ralph Ferraro

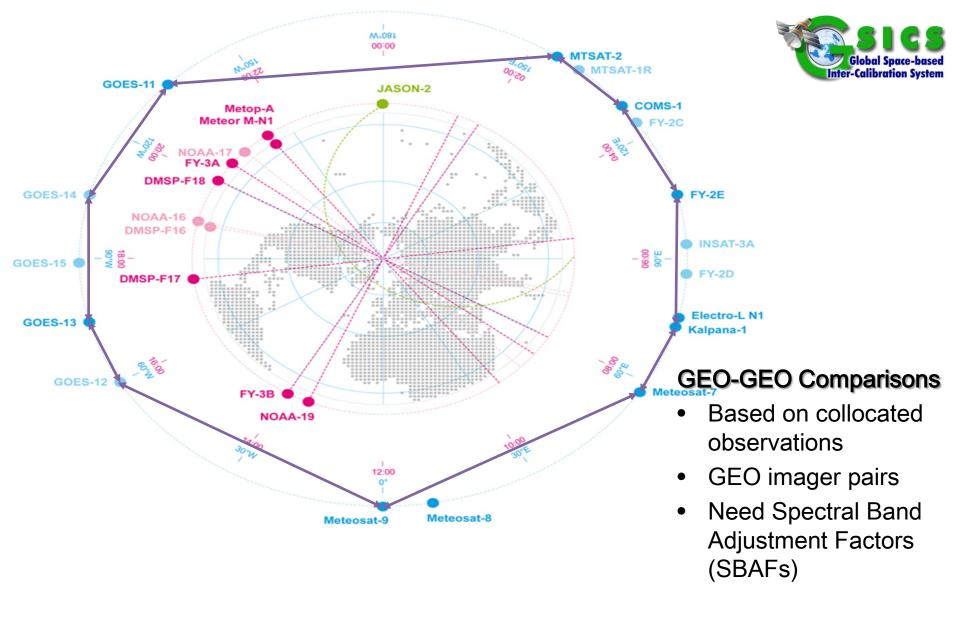


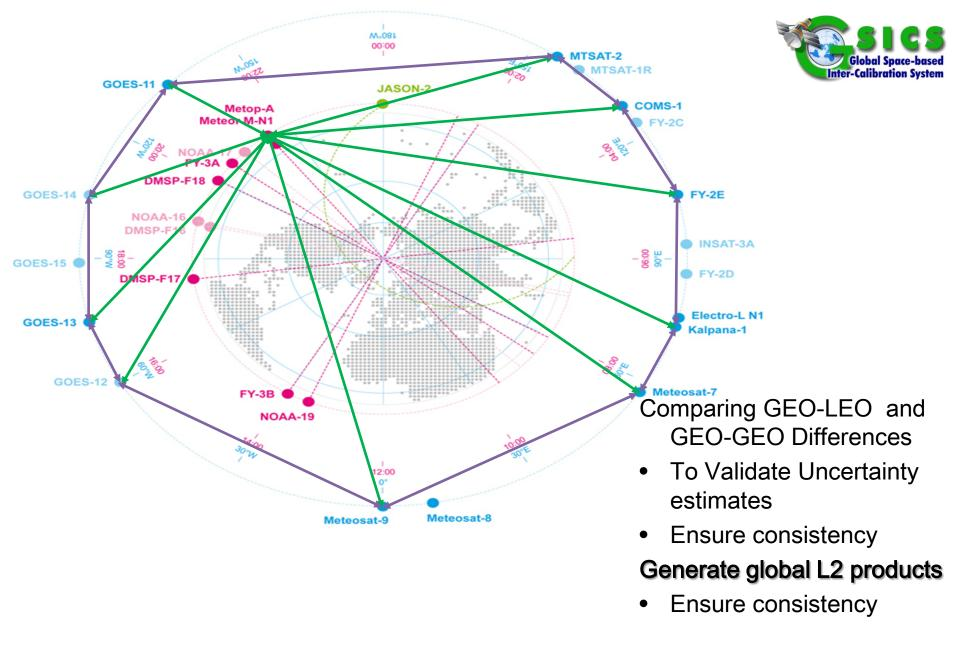
#### **Overview**

- Introduction
- GSICS Research Working Group
- Sub-Groups
  - IR, VIS/NIR, MW, UV
- Issues for GSICS Users

## IR Product Development within GSICS (IR)

- GEO-LEO IR hyperspectral
  - Progress existing products to Operational Status
  - Promote new products to Demonstration Status
  - Application of Prime GSICS Correction concept
  - To merge multiple reference instruments
    - To allow corrections to cover diurnal cycle
    - Other Agencies' plans for Prime GSICS Corrections?
- Scope potential new GSICS products/deliverables
  - Alternative inter-calibration algorithms
  - Retrieved SRFs
  - GEO-GEO inter-calibration (part of GEO-ring)
  - LEO-LEO inter-calibration
- Traceability of Reference Instruments
  - Plans for TANSO-FTS/2 & CLARREO
  - GSICS IR Reference Sensor Traceability and Uncertainty Report





## DCC calibration Status (VIS/NIR)

- Started in 2014
  - NASA Langley provided all GPRCs verification data to validate the proper implementation according to ATBD submitted in 2011
- The DCC method has been implemented by all GPRCs by 2015 and reported on their status and issues of the implementation
- The DCC methodology provides excellent estimate of the relative degradation of the monitored instrument, however the GEO domain specific DCC methodology noise can be reduced by adjusting DCC methodology components as needed

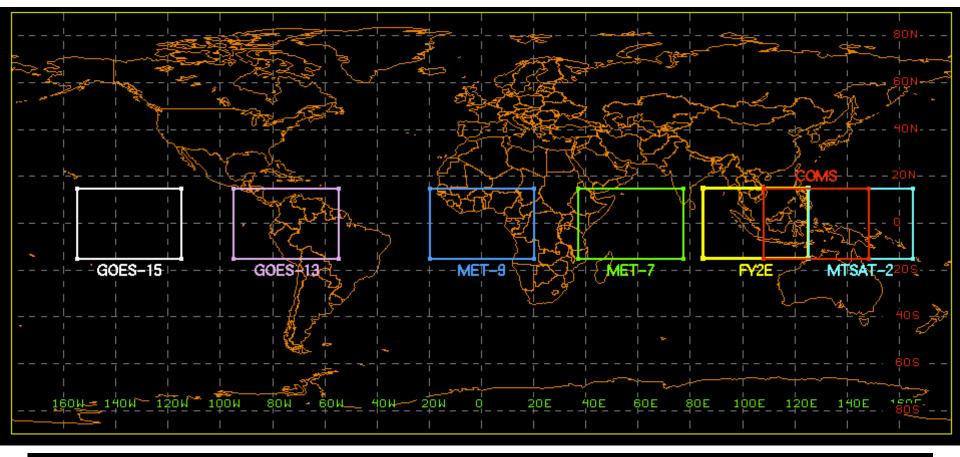
#### 1) DCC BRDF

- ✓ KMA has evaluated BJ Sohn model
- ✓ CNES has defined the more Lambertian part of the BRDF
- 2) DCC deseasonalization
  - ✓ NOAA, EUMETSAT, CMA have developed methods
- 3) DCC statistic (mean, mode, median) and identification (to provide sufficient sampling)

# Outstanding issues on DCC (VIS/NIR) Consistent GSICS DCC calibration and DCC ray-matching calibration

- Consistent GSICS DCC calibration and DCC ray-matching calibration results (<0.3%)</li>
- To work on the uncertainty of the calibration transfer.
   Comparison of Gridded, DCC (10km), DCC (30km) and DCC (Reg)
  - MET-9: <0.25%, MTSAT-2 : <0.29%, GOES-15 : <0.21%</p>
- GEO-LEO-VISNIR product(s) will enter Demonstration-Phase in 2016
  - SEVIRI vs. Aqua/MODIS product: in GPPA
  - At present, NASA DCC method is only available, but products (netCDF)
     will contain multiple calibration methods' results in one file in future
  - NetCDF convention: almost fixed, but need to discuss the use of enhanced data model (grouping function on netCDF-4) within GRWG/GDWG
  - Requirement documents for GSICS Plotting Tool should be prepared by GRWG
- Action: Dave to coordinate the writing of a paper on the GSICS DCC GEO-LEO algorithm.

# A fixed DCC domain Onfine CtC\_16 Outros and (20 EV Ingitude, and centered at the GEO sub-satellite point is defined for each GEOSat.



Inter-Calibration System

	GOES-15	GOES-13	MET-9	MET-7	FY2E	COMS	MTSAT-2
Orbit	135°W	75°W	0W	57°E	105°E	128°E	145°E

# Understanding the users require weeks to enter tall that of poducing for white value instruments

- Imagers + sounders passive only (initially, but eventually consider active if there is a need...)
- Retrospective calibration (CDR's and their components like geolocation, scan biases, inter-satellite)
- Forward looking calibration (near-real time uses)
- **Identifying existing products** that could meet those requirements, but first....
  - Need to define criteria...Reference standards (sensor(s), models, calibration methodologies....)
  - And then a process that adheres to GSICS principles
- Focusing on tools/algorithms like SNO, Double Difference, RTM, etc.
  - Might be something more feasible in near term?
- Define data standards (jointly with GDWG)
- Encourage the creators of those products to submit them to the GSICS Procedure for Product Acceptance (GPPA), once its defined for MW
  - Candidates include Cheng-Zhi Zou (MSU-AMSU), Karsten Fennig (SSMI), GPM X-Cal LUT's
- GSICS Products could be developed within the Microwave Sub-Group
- Coordination with other groups (e.g., CEOS WGCV MW, GPM X-Cal) would also be required to generate standards and best practices



# Focus Topics for 2016 (MW) Defining CLEAR PATH for GSICS MW products and algorithms

- - Methodologies (TBD)
    - SNO, Double difference, etc.
  - Reference Standards (TBD)
    - A particular sensor? Likely to be wavelength dependent (e.g., window, O<sub>2</sub>, H<sub>2</sub>0); A RTM?
  - LUT/Correction Tables (TBD)
    - Near real-time and climate; they will be different
- Tying together other groups/opportunities
  - Engaging more closely GPM X-Cal (Wes, Rachel)
  - Formalizing linkages to CEOS MW subgroup (Cheng-Zhi, Xiaolong Dong)
    - CEOS-GSICS Microwave Coordination Meeting 2016 July 5-6, Beijing, China (at time of IGARSS 2016)
      - Can there be a common definition of standards?
      - Define some concrete collaborations
  - Expanding active participation India, others? (Manik, Ralph)
- Participation by subgroup at upcoming meetings of relevance:
  - GSICS; CEOS; CALCON, Microrad 2016, AMS Sat. Met, EUMESAT Satellite, etc.



- The purpose of this project is to compare solar measurements from BUV (Backscatter Ultraviolet) instruments.
- The first step is to catalog high spectral resolution solar reference spectra and agree on a common one to use for the project
- For each instrument, participants should provide the following datasets:
  - Solar measurement for some date (wavelength scale, irradiance) adjusted to 1 AU
  - Wavelength scale and bandpass ( $\Delta\lambda$ , # of points, bandpass centers, normalized bandpass weights)
  - Synthetic spectrum from common reference (wavelength scale, irradiance)
  - Synthetic for wavelength scale perturbations (±0.01 nm) from common reference (wavelength scale, irradiance)
  - Synthetic from alternative reference spectra (wavelength scale, irradiance)
  - Solar activity pattern (wavelength, relative change)
  - Mg II index (if 280 nm is covered)
     Mg II 279.6
     Mg I 285.2 (date, index)
  - Ca H/K index (if 391 nm to 399 nm is covered) CA II 393.4 and 396.8.

#### Goals:

- Agreement at 1% on solar spectra relative to bandpass-convolved high resolution spectra as a transfer after identifying wavelength shifts and accounting for solar activity
- Long-term solar spectral measurement drift and instrument degradation by using OMI solar activity pattern (with internal confirmation from Mg II Indices and scale factors)

#### Project to Compare Solar Measurements (UV)



#### High resolution solar reference spectra

- Reference high resolution solar Spectra (SOLSTICE, SIM, Kitt Peak, etc.
  - Everybody has a favorite. How do they compare?)
- Mg II Index time series, Scale factors at high resolution

#### Instrument data bases

- Bandpasses, wavelength scales (Shift & Squeeze codes)
- Day 1 solar, time series with error bars (new OMI product) (Formats, Doppler shifts, 1 AU adjustments)
- Mg II Indices and scale factors at instrument resolution
- Reference calibration and validation papers
- Using the information from above we can compare spectra from different instruments and times



#### **Overview**

- Introduction
- GSICS Research Working Group
- Sub-Group
  - IR, VIS/NIR, MW, UV
- Issues for GSICS Users

### Improving the lunar reference



- Improvement of the reference standard for lunar calibration
  - to improve absolute accuracy
  - to reduce residual geometry dependencies (phase, librations)
- The reference irradiance is generated for each observation of the Moon taken by an instrument by computing the lunar model(ROLO, GIRO)
- Requirements for an Absolute Lunar Calibration Reference
  - reprocessing the ROLO telescope dataset using new algorithms
  - incorporating <u>reliable</u> new observational data e.g. PLEIADES
  - lunar radiometry e.g. SNPP VIIRS
  - collecting new radiometric measurements of the Moon
  - requirements:
    - high-accuracy, with traceability to SI
    - full spectral coverage at moderate spectral resolution
    - photometric geometry coverage (phase and librations) sufficient for high-precision modeling



# Plans for Prime Correction Proposed reference instruments selection scheme

- - Metop/IASI meets the essential requirements for all instruments in this class
  - Aqua/AIRS and SNPP/CrIS do not meet the essential requirements of all the instruments in this class (as they do not provide spectral coverage of the IR8.7 channel of Meteosat/SEVIRI)

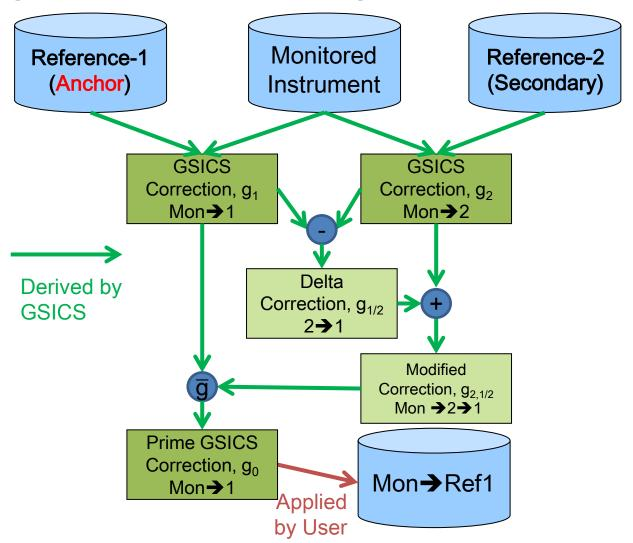
#### **Prime GSICS Corrections**

- Application to inter-calibrate a monitored instrument (lifetime covers) multiple reference instruments)
- to consider the choice of an anchor reference: based on the uncertainty on the overall time series
- Delta Correction: to derive from the double difference between pairs of GSICS Corrections for overlap (from Delta Correction, different reference instruments directly traceable to the anchor reference)
- the uncertainties on coefficients of the GSICS Corrections are used to derive weights which are applied to the individual GSICS corrections to merge
- to support the generation of FCDR and ensure robust inter-calibration product for near-real-time operational use
- EUM will not develop further or progress beyond demo without user

#### **Plans for Prime Correction**



#### **Correcting the Corrections and Blending References**



 Action: GRWG.2016.3e.1: Tim Hewison to consider revising terminology used in the current "Primary GSICS Corrections", during demonstration phase (closed)



- GSICS should contribute to are the citure for the first of the citure for th
  - Need to find a clear plan to communicate with users, collect and document the user requirements
  - To satisfy the split opinion of the user community, FCDRs should preferably provide three data representations that are internally convertible, i.e.:
    - 1. Raw counts
      - original counts and associated auxiliary data/measurements
    - 2. Sensor-equivalent harmonisation
      - keeping the monitored instruments' characteristics
    - 3. Reference-sensor equivalent homogenisation
      - pretending it behaves like the reference sensor
- Action: GCC to coordinate input from GPRCs to attempt to identify at least one user for NRT, RAC and climate applications and interact with users to establish draft user requirements.
- Action: Tim Hewison to resolve use of GSICS products for Meteosat IR with FIDUCEO.

### Interaction with other groups



#### Joint GRWG-UVSG and CEOS WGCV-ACSG Meeting

- Joint GSICS Research Working Group UV Sub-Group (GRWG-UVSG) and CEOS Working Group on Calibration and Validation - Atmospheric Composition Sub-Group (CEOS WGCV-ACSG) meeting
  - ✓ NOAA/NCWCP, College Park, MD, on the 8th and 9th October 2015
- Organised around a set of questions which form the basis of a user survey designed to assess the most appropriate focus for the GSICS sub-group activities:
  - ✓ internal measurements, internal consistency methods, measurement characterizations, external methods and measurements, external resources etc

#### Joint GRWG and CEOS WGCV for the climate monitoring

[Action] The GRWG Chair to invite the CEOS WGCV to work on a joint statement on procedures, best practices and calibration resources required to ensure consistency of data records through accurate and homogeneous calibration, as an input to the Architecture for Climate Monitoring from Space