



# NOAA CoastWatch/ OceanWatch Ocean Color Data Dissemination

Veronica P. Lance\* and Paul M. DiGiacomo and the NOAA CoastWatch/OceanWatch Team

\*Global Science & Technology, Inc.

2016 STAR/JPSS Annual Science Meeting College Park, MD, 8-12 August 2016



# NOAA CoastWatch/OceanWatch Team

Paul DiGiacomo – Program Manager

Full Time Technical Team	With Support From
Heng Gu	Veronica Lance
Phil Keegstra	Emily Smail
Sathya Ramachandran	John Stachnewicz
Michael Soracco	Ryan Wattam





## Suomi NPP VIIRS OC Data Products

- Near Real Time (Days 1-14)
  - Global



Code has been transitioned, OSPO is now producing test data.

- Regional
- Science Quality (Day 15 2 Jan 2012\*)
  - Global
  - Regional

<sup>\*</sup>Data from early mission (since launch Nov. 2011 to 2 Jan 2012) are available only upon special request and will be provided with a quality warning.





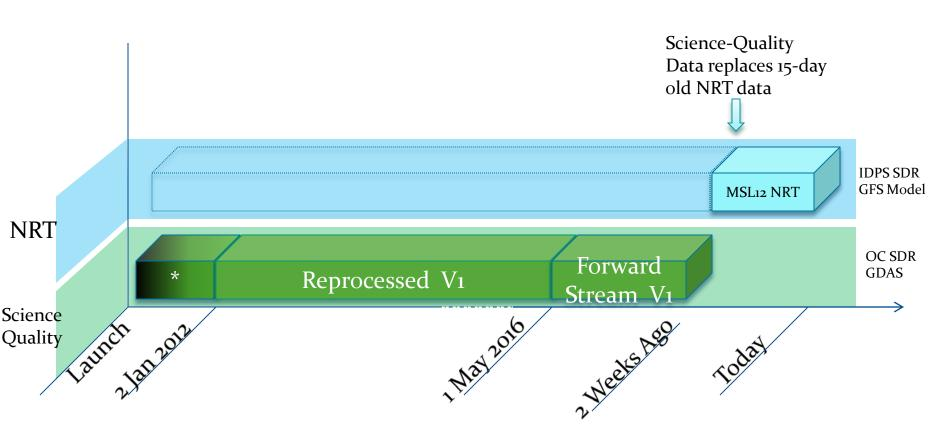
# NRT & Science Quality Data

Attribute	Near-Real Time	Delayed-Mode/Science-Quality
Latency:	Best effort, as soon as possible (~12-24h)	Best effort, on a 2-week delay
Processing System:	MSL12	MSL12
SDR:	IDPS Operational SDR	OC-improved SDR
Ancillary Data:	Global Forecast System (GFS) Model	Science quality (assimilated; GDAS) from NCEP
Spatial Coverage:	May be gaps due to various issues	Complete global coverage
Processed by:	CoastWatch, transferring to OSPO (operational) FY16	NOAA/STAR
Distributed by:	CoastWatch , OSPO	CoastWatch, NCEI
Archive Plans:	Yes, from OSPO to NCEI	Yes, from CoastWatch to NCEI
Full Mission Reprocessing:	No	Yes, every ~2-3 years or as needed





# Example "Snapshot"



<sup>\*</sup>Early mission data are not publically distributed due to quality issues. They can be specially requested but will come with a quality warning.





## L2 & L3 Global Products

- Standard:
  - Chlorophyll-a
  - Kd490
  - KdPAR
  - nLw\_412
  - nLw\_445
  - nLw\_488
  - nLw\_555
  - nLw\_672

- L2\_flags
- Latitude
- Longitude

- Experimental:
  - IOPs
  - PAR

Future inclusion as released by MECB





# L2 & L3 Regional Products

- Standard:
  - Chlorophyll-a
  - Kd490
  - KdPAR
  - nLw\_412
  - nLw\_445
  - nLw\_488
  - nLw\_555
  - nLw\_672

- L2\_flags
- Latitude
- Longitude
- Edgemask

- Experimental:
  - IOPs
  - PAR

Future inclusion as released by MECB

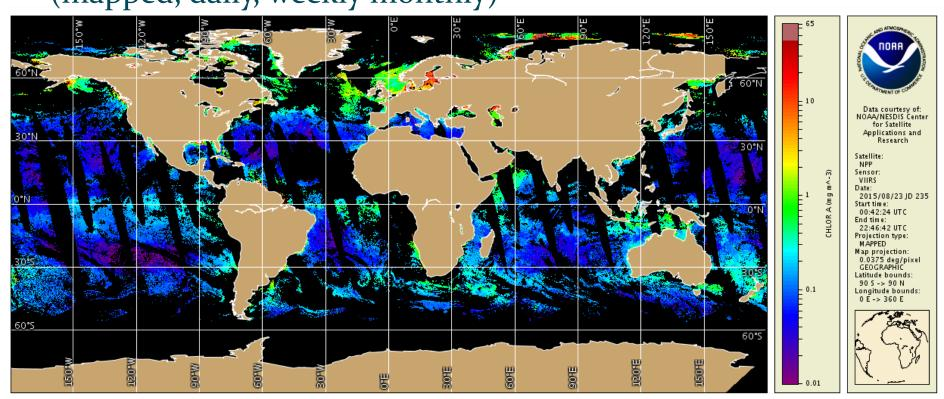
- User Driven ("Customized" routine production; considered upon request):
  - HAB anomaly product
  - $\bullet$   $R_{rs}$
  - Special projections
  - Etc.





## L3 Global 4km

(mapped, daily, weekly monthly)

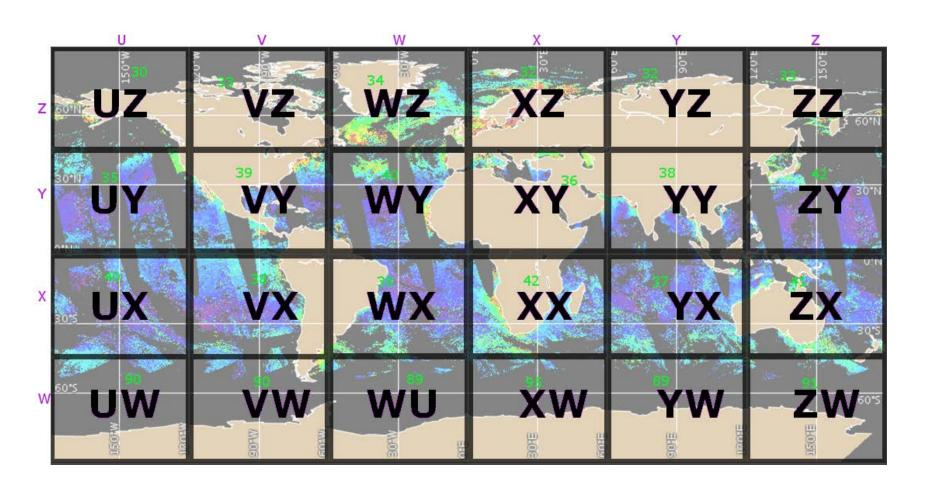


Pictured is daily NRT Chlorophyll-a [mg m<sup>-3</sup>];





## L3 Global 750m Sectors

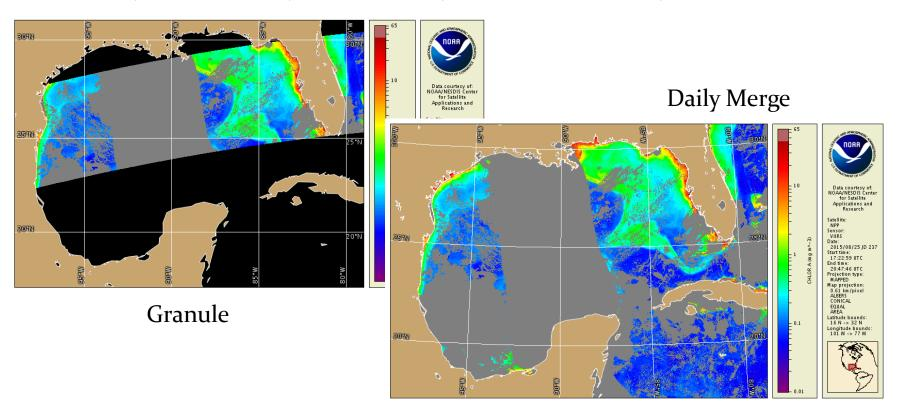






# L3 Regional

• "CONUS" 750m regions: Hawaii, West Coast, Great Lakes, Northeast, Southeast, Gulf of Mexico, Caribbean

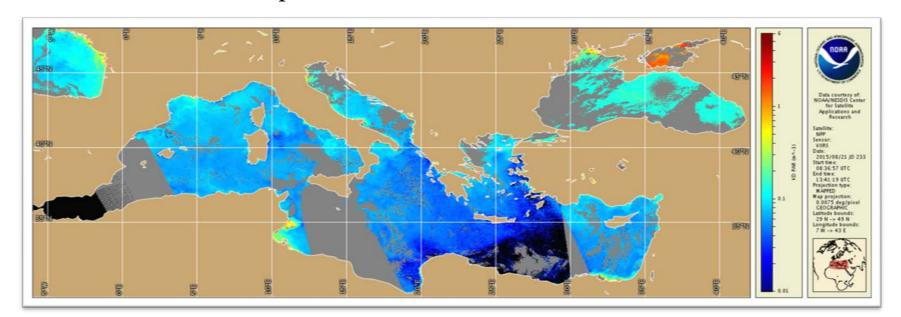






# L2 Regional Partners (1)

- EUMETSAT
  - Processing and staging of L2 750m Mediterranean datasets
  - EUMETcast (Copernicus Service) broadcasts VIIRS data to EU



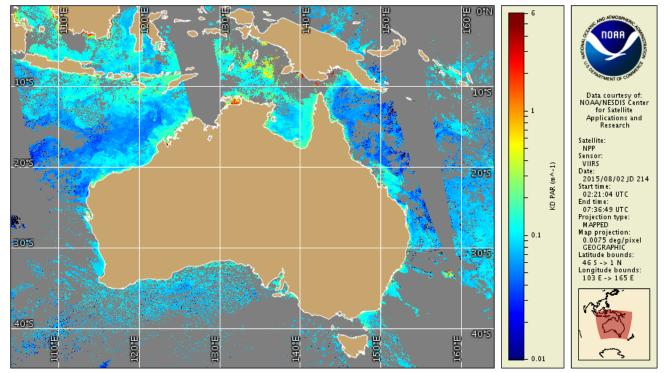
Shown: L<sub>3</sub> Daily merge, mapped, k<sub>d</sub>PAR [m<sup>-1</sup>]





# L3 Regional Partners (2)

- CSIRO
  - Processing and staging of L<sub>3</sub> Australia 750m datasets



Daily Merge, mapped, k<sub>d</sub>PAR [m<sup>-1</sup>]





#### **Data Formats**

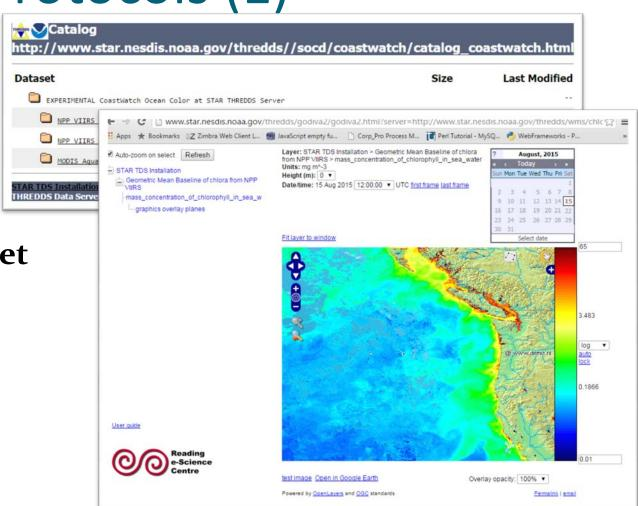
- Global / Sector:
  - NetCDF (v<sub>4</sub> CF)
  - GeoTIFF & PNG
- Regional:
  - NetCDF(v<sub>4</sub> CF)
  - GeoTIFF & PNG
  - HDF (v4 with CoastWatch metadata; to be phased out)





# Access & Protocols (1)

- HTTP
- FTP
- THREDDS
  - OPENDAP
  - NetcdfSubset
  - WCS
  - WMS
  - NCML
  - ISO
  - UDDC







# Access & Protocols (2)

- HTTP:
  - Present: <a href="http://coastwatch.noaa.gov">http://coastwatch.noaa.gov</a>
- FTP:

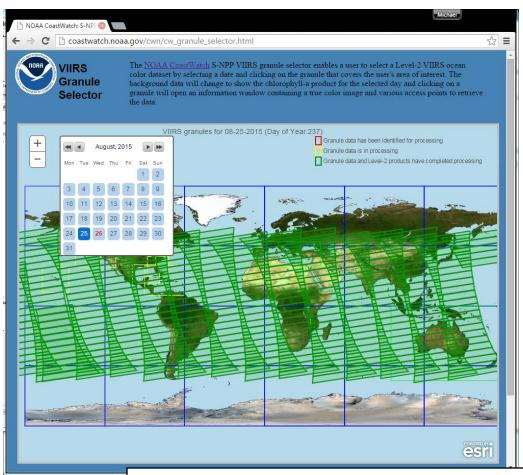
ftp://star.nesdis.noaa.gov/pub/socd/mecb/coastwatch/viirs/

- Present:
  - L2 datasets covering Mediterranean for EUMETSAT
  - L3 for Gulf of Mexico (CW HDF) for support of NOS HAB
- Soon: FTP access to include THREDDS holdings (Q4 2015)
- THREDDS: <a href="http://coastwatch.noaa.gov/thredds">http://coastwatch.noaa.gov/thredds</a>





## L2 Granule Selector







Date: 2015-08-25 Time: 2052

Download Data:

True Color Image (PNG)

VIIRS L2 Ocean Color Data (CW NetCDF)

VIIRS Ocean Color Channel Data (CW

HDF)

THREDDS access

http://coastwatch.noaa.gov/cwn/cw\_granule\_selector.html



# Science Quality 'Life-of-Mission'

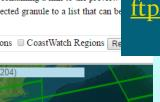


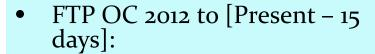
#### CoastWatch Level-2 Granule Viewer

The NOAA CoastWatch The granule selector enables a user to select a Level-2 dataset by selecting a date and clicking on the covers the user's area of interest. Clicking a granule will open an information window containing a link to the preview file. If multiple files are desired, clicking on the download icon ( to will add the selected granule to a list that can be used to retrieve files.

Sensor: VIIRS on S-NPP 

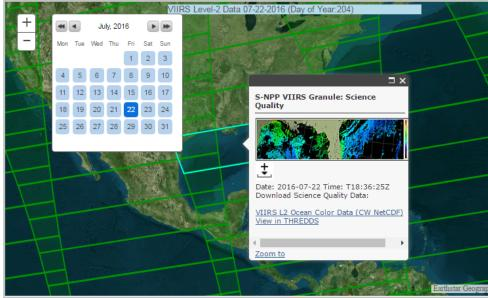
▼ Layers: ■MGRS Grid for S-2 regions ■ CoastWatch Regions Re





ftp://ftp.star.nesdis.noaa.gov/pub/socd1/me cb/coastwatch/viirs/science/L2/

- Integrated with the same L2 Granule Selector tool
  - Present 15 days: NRT Granules
  - 15 days old and prior: Science Quality
  - Includes data preview and data cart
- VIIRS SST RAN1 will be included when ready
- OLCI OC will be included when ready for release



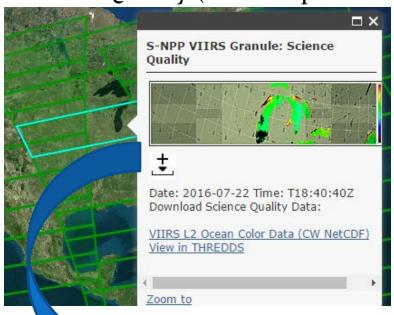
http://coastwatch.noaa.gov/cw n/cw granule selector.html

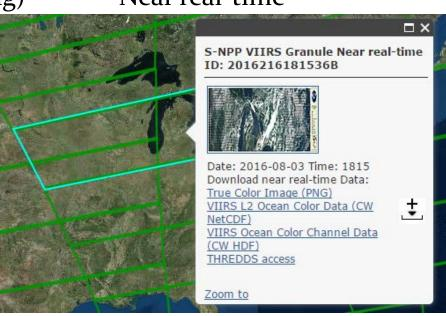


# Example of VIIRS OC Data Cart

Science Quality (forward processing)

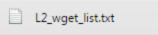
Near real-time







For batch download







# Data Stewardship and Long-Term Archive by NCEI

- NOAA CoastWatch/OceanWatch is prepared to deliver MSL12 full mission science quality data (L2 and L3) for data stewardship and long-term archiving by NCEI.
- Arrangements among STAR (via CoastWatch), NCEI and CLASS are in progress.





Search

CoastWatchNOAA

S-NPP VIIRS
Life-of-Mission
Science Quality
Level-2 Ocean
Color products

CoastWatch Utility CDAT

Version 3.3.2 is

Search


# Website Revamp in Progress (1)






#### NOAA CoastWatch/OceanWatch Mission

NOAA CoastWatch/OceanWatch provides easy access for everyone to global and regional satellite data products for use in managing and protecting ocean and coastal resources and for assessing impacts of environmental change in ecosystems, weather, and climate.











Web site owner: Satellite Oceanography & Climatology Division

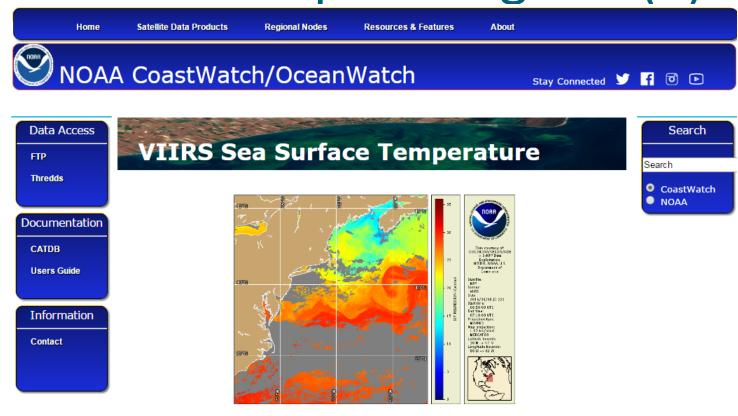
Privacy | Customer Survey | Contact Us

Department of Commerce National Oceanic & Atmospheric Administration Center for Satellite Applications and Research Satellite Oceanography & Climatology Division





# Website Revamp in Progress (2)



VIIRS SNPP ACSPO Near Real Time L3 Sea Surface Temperature [℃]



Privacy | Customer Survey | Contact Us

Department of Commerce





#### Sentinel-3A

- A Cooperative Arrangement between the United States and the European Commission and technical arrangements between NOAA and EUMETSAT (and NOAA and ESA for S1 and S2) are all complete.
- NOAA is primary outlet in US for Sentinel 3 marine data.
- EUMETSAT data transfer via terrestrial multicast to NOAA/STAR is now routine. Data will be publically available as soon as EUMETSAT declares so.
- NOAA CoastWatch/OceanWatch to provide near real-time access to global OLCI and SLSTR data products from EUMETSAT. SRAL data also coming into STAR.
- OLCI data complements existing JPSS sensors:
  - 300m spatial resolution
  - Spectral bands meeting NOAA NOS HAB requirements
  - Relieves single point-of-failure for HAB forecasting





# Summary (1)

Both NRT and Science Quality VIIRS-SNPP Ocean Color data are now publically available through NOAA CoastWatch/OceanWatch.

#### **Science Quality**

L2 global, granules:

FTP:

ftp://ftp.star.nesdis.noaa.gov/pub/socd1/mecb/coastwatch/viirs/science/L2/

THREDDS:

http://www.star.nesdis.noaa.gov/thredds/catalog/swathNPPVIIRSSCIENCEL2WW00/catalog.html

Or, you can interactively select and download data (or get your file list for automated commands) using the Granule Selector Tool here:

http://coastwatch.noaa.gov/cwn/cw granule selector.html

L3 global 4km mapped:

FTP:

ftp://ftp.star.nesdis.noaa.gov/pub/socd2/mecb/coastwatch/viirs/science/L3/global/





# Summary (2)

Both NRT and Science Quality VIIRS-SNPP Ocean Color data are now publically available through NOAA CoastWatch/OceanWatch.

#### **Near Real Time**

THREDDS OC NRT main page:

http://www.star.nesdis.noaa.gov/thredds/socd/coastwatch/catalog\_coastwatch\_viirs\_global.html

Includes: L2 global granules (swath); L3 global 4km mapped, daily, weekly, monthly merged, and 750m regional sector files

Or, you can interactively select and download data (or get your file list for automated commands) using the Granule Selector Tool here:

http://coastwatch.noaa.gov/cwn/cw granule selector.html