Investigating VIIRS aerosol retrievals during the SEAC4RS experiment

Lorraine A. Remer¹

Jingfeng Huang⁴, Leigh A. Munchak³

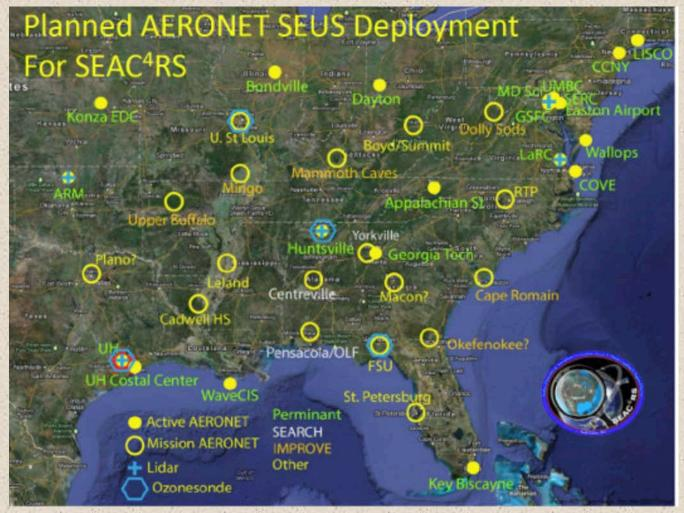
F. Daniel Orozco^{1,2}, W. Reed Espinosa^{1,2} and J. Vanderlei Martins^{1,2}

¹ JCET UMBC; ² Dept of Physics, UMBC; ³ SSAI at NASA GSFC; ⁴ UMD/ESSIC at NOAA/NESDIS/STAR

SEAC4RS

Studies of Emissions, Atmospheric Composition, Clouds and Climate Coupling by Regional Surveys

SEAC4RS across the southeast U.S. (SEUS) Aug/Sep 2013 Aircraft and AERONET



AERONET grid spacing about 400 km

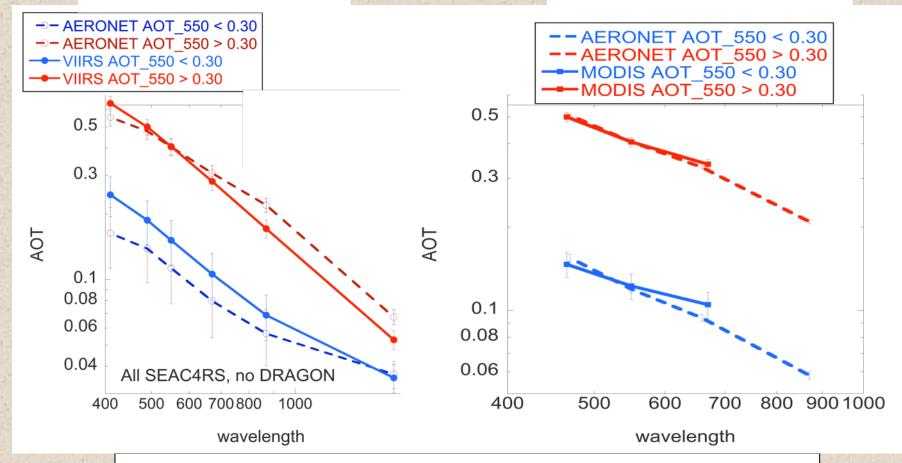
Provided opportunity for deep dive into VIIRS aerosol retrieval

AERONET station at SEARCH_Centreville



VIIRS SEAC4RS

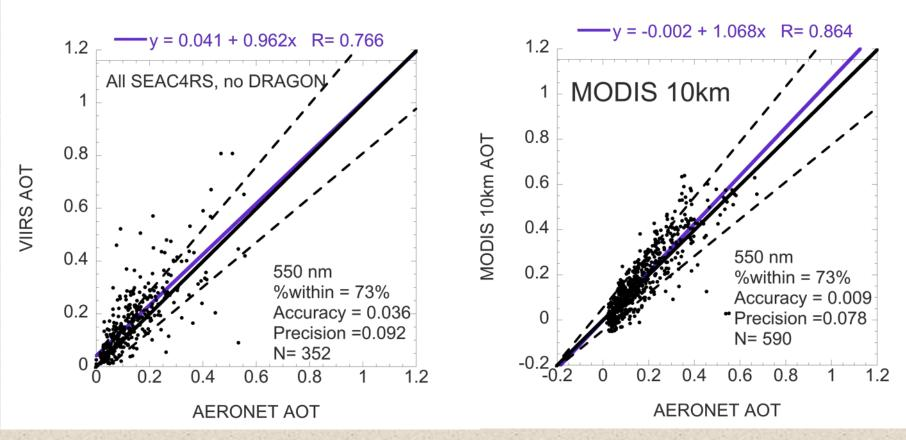
MODIS SEAC4RS



Collocated data set SEUS stations Aug/Sep 2013 VIIRS AOT(λ) collocated with AERONET MODIS AOT(λ) collocated with AERONET VIIRS and MODIS not collocated with each other

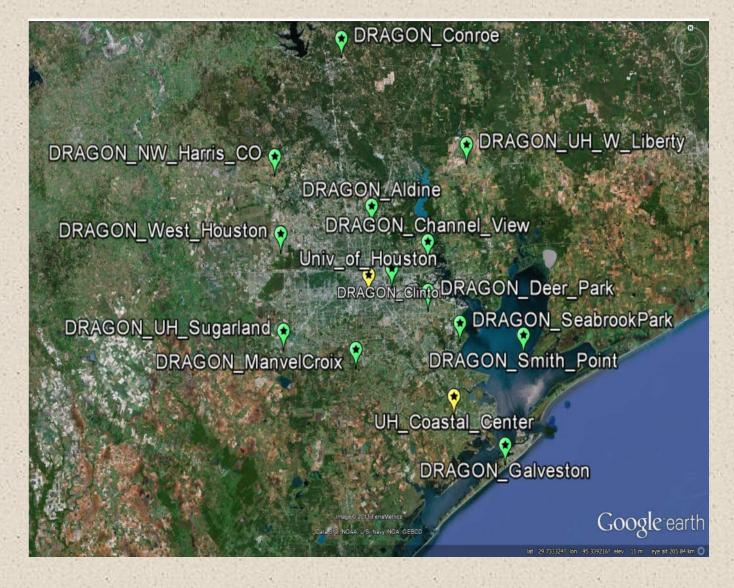
VIIRS 6km EDR

MODIS 10 km



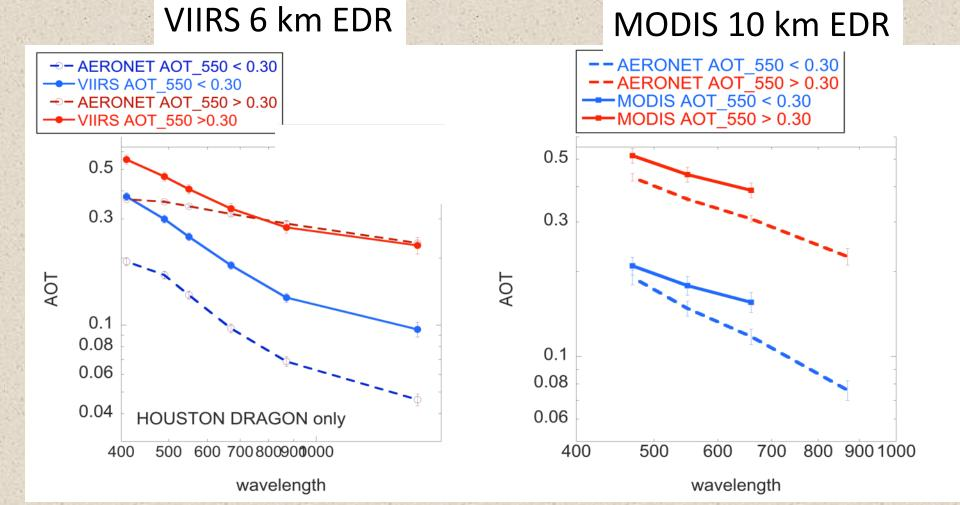
Both products validating very well MODIS has slightly higher accuracy, better precision and more samples (MODIS also allows negatives)

Houston DRAGON network within SEAC4RS AERONET grid spacing about 10 km



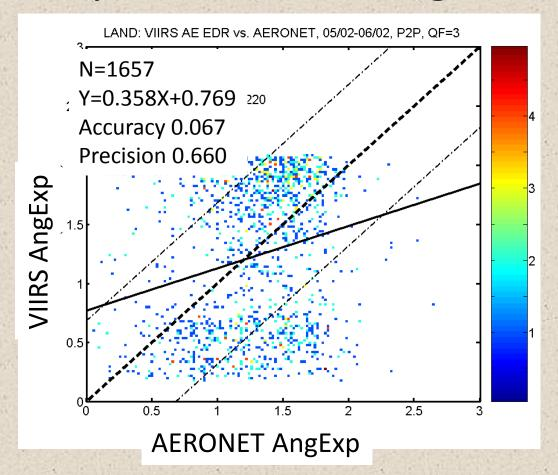
AERONET station at the University of Houston (Note downtown Houston within the collocation circle)





VIIRS and MODIS products are biased high in urban areas
Especially when AOT is low

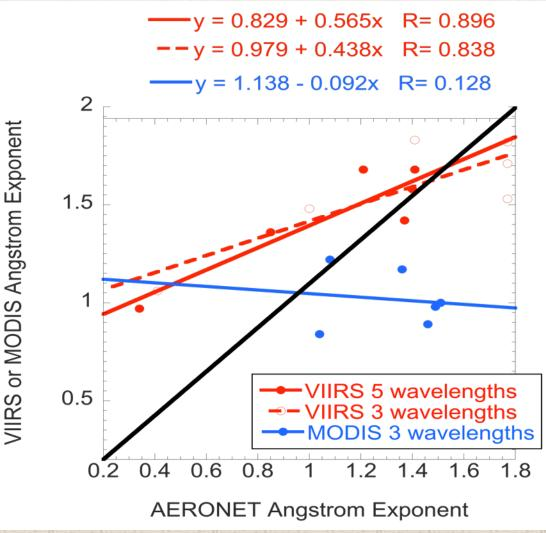
Early validation of Angström Exponent



In first analysis for Beta level validation, it appeared as though VIIRS AngExp over land had little skill

Not surprising because MODIS had no skill over land either

In SEAC4RS,
MODIS definitely has no skill
But VIIRS IDPS product shows skill at producing an AngExp over land, as compared with AERONET



3 different AOT ranges SEAC4RS and Houston DRAGON 6 points

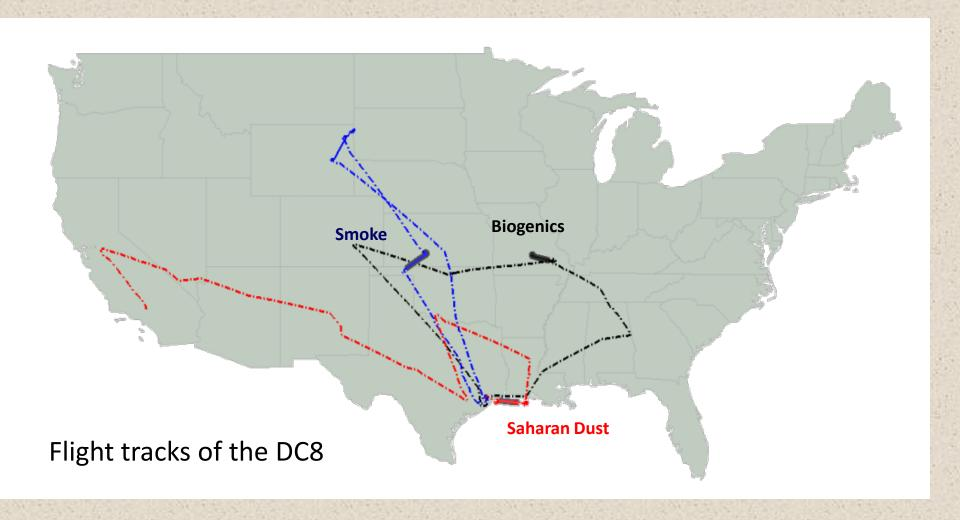




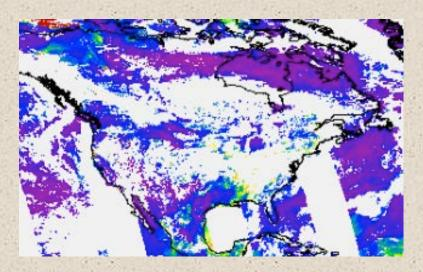


3 case studies from SEAC4RS:

Saharan dust 8 Aug 2013 Aged smoke 19 Aug 2013 Biogenics 19 Sep 2013

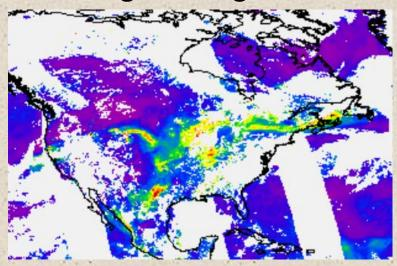


8 Aug 2013 Saharan Dust

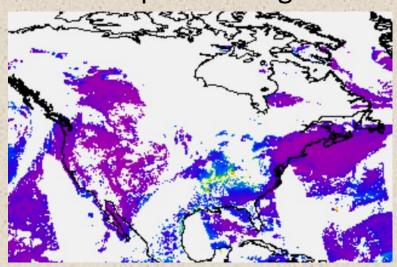


NOAA STAR VIIRS AOT 550 nm Gridded 0.25° x 0.25° Available as image or data

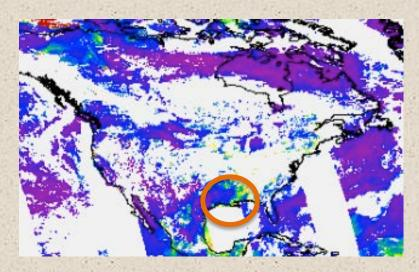
19 Aug 2013 Aged Smoke



19 Sep 2013 Biogenics

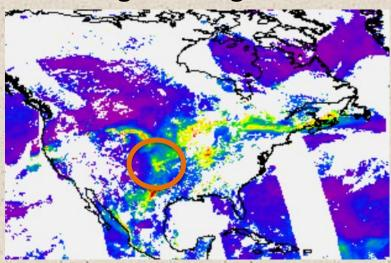


8 Aug 2013 Saharan Dust

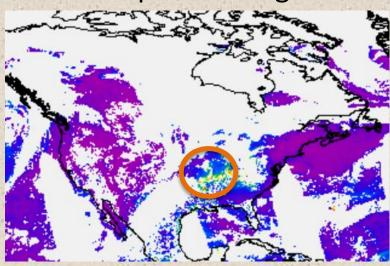


NOAA STAR VIIRS AOT 550 nm Gridded 0.25° x 0.25° Available as image or data

19 Aug 2013 Aged Smoke

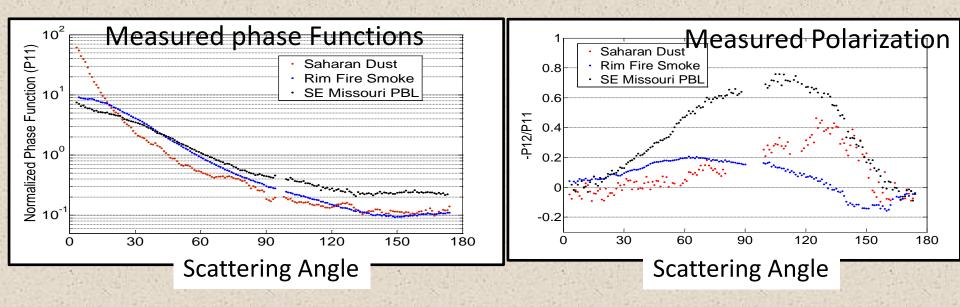


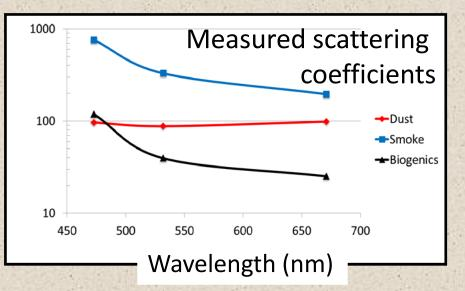
19 Sep 2013 Biogenics

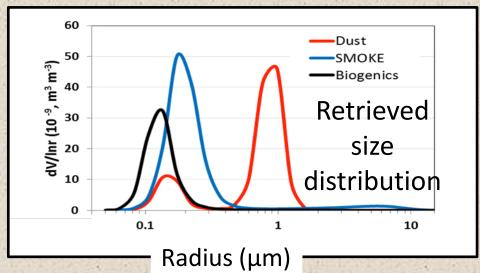


http://www.star.nesdis.noaa.gov/smcd/emb/viirs_aerosol/products_gridded.php

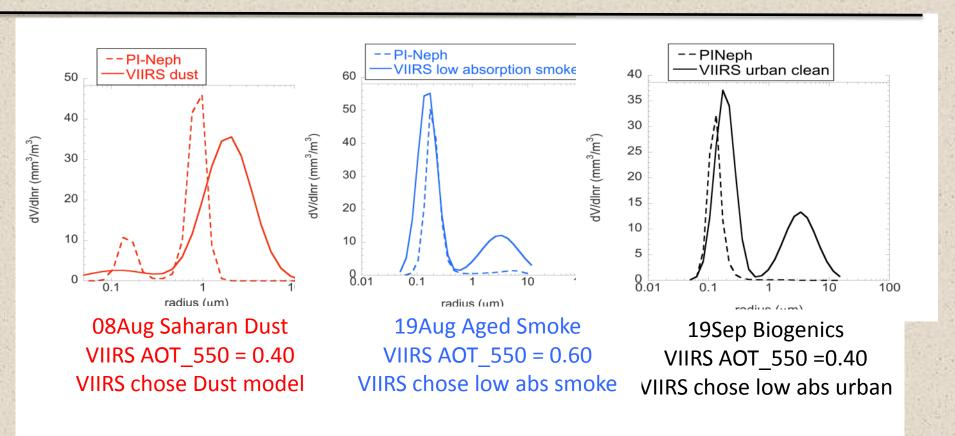
Dubovik GRASP retrieval transforms measurements into retrieved aerosol properties







In 3 examples, the VIIRS IDPS algorithm chooses an aerosol model VERY CLOSE to that measured by PI-Neph



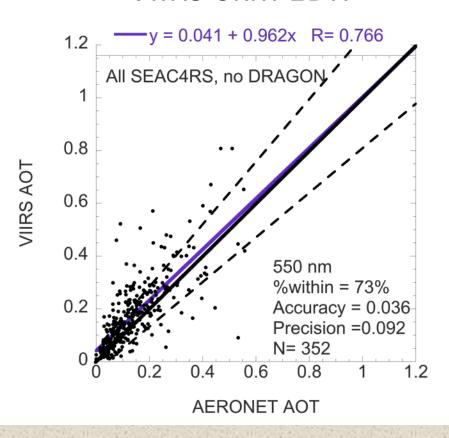
Conclusions:

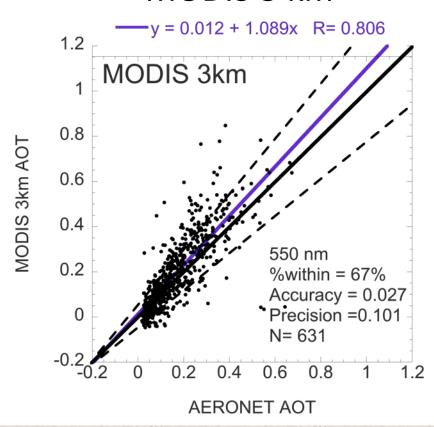
- VIIRS IDPS AOT retrievals at 6 km matched AERONET well over the southeast U.S. during August/September 2013.
- VIIRS IDPS AOT retrievals are <u>less capable</u> over the <u>urban surface</u> in greater Houston.
- <u>Unlike MODIS</u>, the <u>VIIRS algorithm is showing some skill</u> at deriving *size parameter* over land.
- The VIIRS IDPS algorithm seems to be <u>able to choose the</u> <u>correct aerosol model</u>.

Back up

VIIRS 6km EDR

MODIS 3 km





VIIRS 6 km validation statistics more comparable to MODIS 3 km